

Consultation Report

Appendix 8.4: Consultation Responses

Thurrock Flexible Generation Plant

Application document number A5.1.8



Appendix 8.4 (Part 5 of 5)

All Consultation Responses 2019 – S42 Statutory continued (from Environment Agency to Wales and West Utilities)



Peter Ireland RPS – Via E-mail Our ref: AE/2019/124631/01-L01

Your ref:

Date: 27 November 2019

Dear Mr. Ireland

THURROCK FLEXIBLE GENERATION POWER PLANT IN THURROCK - REVIEW OF HYDRODYNAMIC MODELLING.

LAND TO THE NORTH OF FORMER TILBURY POWER STATION

Thank you for the opportunity to review appendix 17.2 of the Environmental Statement – Hydrodynamic Modelling and Sediment Assessment. We have undertaken this work under our ongoing agreement – PACENV/1/EAN/00228.

Hydrodynamic Modelling

We have reviewed the Hydrodynamic Modelling and Sediment Assessment, whilst we accept the information that has been presented, we require further information in order to be satisfied that the proposed work will not cause any adverse environmental impacts. In particular

- * Peak flood and ebb conditions need to be specified: this ideally needs to be during the Highest Astronomical Tide/a storm surge when currents are at their fastest.
- * Consideration of wind waves: the prevailing wind is typically from the south-south-west and in this width of the estuary, there are likely to be some wind waves. There will be impacts:
 - The causeway will intercept some of this and is likely to result in more accretion north east of it (beneficial);
 - The dredge pocket is likely to encourage wind waves closer to the intertidal mudflat and is likely to cause some further erosion/loss of intertidal beyond the dredge alone. This should be mitigated for.

We trust this information is useful.

Yours sincerely

Mr. Pat Abbott Planning Advisor

Direct dial 0208 4748011 Direct e-mail pat.abbott@environment-agency.gov.uk

Use of Environment Agency Information for Flood Risk Assessments

Important

The Environment Agency are keen to work with partners to enable development which is resilient to flooding for its lifetime and provides wider benefits to communities. If you have requested this information to help inform a development proposal, then we recommend engaging with us as early as possible by using the pre-application form available from our website:

https://www.gov.uk/government/publications/pre-planning-application-enquiry-form-preliminary-opinion

We recognise the value of early engagement in development planning decisions. This allows complex issues to be discussed, innovative solutions to be developed that both enables new development and protects existing communities. Such engagement can often avoid delays in the planning process following planning application submission, by reaching agreements upfront. We offer a charged pre-application advice service for applicants who wish to discuss a development proposal.

We can also provide a preliminary opinion for free which will identify environmental constraints related to our responsibilities including flooding, waste, land contamination, water quality, biodiversity, navigation, pollution, water resources, foul drainage or Environmental Impact Assessment.

In preparing your planning application submission, you should refer to the Environment Agency's Flood Risk Standing Advice and the Planning Practice Guidance for information about what flood risk assessment is needed for new development in the different Flood Zones. This information can be accessed via:

https://www.gov.uk/flood-risk-assessment-standing-advicehttp://planningquidance.planningportal.gov.uk/

You should also consult the Strategic Flood Risk Assessment or other relevant materials produced by your local planning authority.

You should note that:

- 1. Information supplied by the Environment Agency may be used to assist in producing a Flood Risk Assessment (FRA) where one is required, but does not constitute such an assessment on its own.
- 2. This information covers flood risk from main rivers and the sea, and you will need to consider other potential sources of flooding, such as groundwater or surface water runoff. Information produced by the local planning authority referred to above may assist here.
- 3. Where a planning application requires an FRA and this is not submitted or is deficient, the Environment Agency may raise an objection.

creating a better place



Mr J Morley **Our ref** EAn/2019/112521

RPS

jonathan.morley@rpsgroup.com Date 05 February 2019

Dear Mr Morley

Enquiry regarding Products 5, 6 and 7 for Tilbury

Thank you for your enquiry which was received on 10 January 2019 about your project at Tilbury.

We respond to requests under the Freedom of Information Act 2000 and Environmental Information Regulations 2004.

The information we hold has been uploaded to our sharefile system and can be accessed for 30 days using these links: https://ea.sharefile.com/d-s9ace4e8d378431e8

Coastal Modelling

Our New Coastal Hydraulic Modelling 2018 is now available on the .gov.uk website. To find the new mapping please use the following link: https://flood-map-for-planning.service.gov.uk/

You may be aware that some Local Planning Authorities have updated their Strategic Flood Risk Assessments (SFRAs) using data from this modelling study. As SFRA's are not updated regularly we agreed that they could use draft outputs as we wanted to ensure that the SFRA's were not out of date as soon as they were published.

Name	Product 5
Description	Report - Tilbury Flood Storage Reservoir Study 2014 by Mott MacDonald.
	Report - Tilbury Integrated Flood Strategy 2015 JBA Consulting Final Report Jan 2017.
	Report - Thurrock Flood Strategy – ICM Model Operation Manual and Model Log v2.0
Licence	Environment Agency Conditional Licence
Conditions	1.0 You may use the Information for your internal or personal purposes and may only sublicense others to use it if you do so under a written licence which includes the terms of these conditions and the agreement and in particular may not allow any period of use longer

East Anglia Area

Ipswich Office, Iceni House, Cobham Road, Ipswich, Suffolk, IP3 9JD Brampton Office, Bromholme Lane, Brampton, Huntingdon, PE28 4NE General Enquiries: 03708 506506

Email: enquiries@environment-agency.gov.uk

Website: https://www.gov.uk/government/organisations/environment-agency



	the state of the s
	than the period licensed to you.
	2.0 Notwithstanding the fact that the standard wording of the Environment Agency Conditional Licence indicates that it is perpetual, this Licence has a limited duration of 5 years at the end of which it will terminate automatically without notice.
	3.0 We have restricted use of the Information as a result of legal restrictions placed upon us to protect the rights or confidentialities of others. In this instance it is because of third party data. If you contact us in writing (this includes email) we will, as far as confidentiality rules allow, provide you with details including, if available, how you might seek permission from a third party to extend your use rights.
	4.1 The Information may contain some data that we believe is within the definition of "personal data" under the Data Protection Act 1998 but we consider that we will not be in breach of the Act if we disclose it to you with conditions set out in this condition and the conditions above. This personal data comprises names of individuals or commentary relating to property that may be owned by an individual or commentary relating to the activities of an individual.
	4.2 Under the Act a person who holds and uses or passes to others personal data is responsible for any compliance with the Act and so we have no option but to warn you that this means you have responsibility to check that you are compliant with the Act in respect of this personal data.
	5.0 The location of public water supply abstraction sources must not be published to a resolution more detailed than 1km2. Information about the operation of flood assets should not be published.
	6.1 Where we have supplied model data which may include model inputs or outputs you agree to supply to the Environment Agency copies of any assessments/studies and related outputs, modifications or derivatives created pursuant to the supply to you of the Information, all of which are hereinafter referred to as "the Data".
	6.2 You agree, in the public interest to grant to the Environment Agency a perpetual royalty free non-exclusive licence to use the Data or any part thereof for its internal purposes or to use it in any way as part of Environment Agency derivative products which it supplies free of charge to others such as incorporation into the Environment Agency's Open Data mapping products.
Information Warnings	None
Attribution	Contains Environment Agency information © Environment Agency and/or database rights. May contain Ordnance Survey data © Crown copyright 2017 Ordnance Survey 100024198.

East Anglia Area
Ipswich Office, Iceni House, Cobham Road, Ipswich, Suffolk, IP3 9JD
Brampton Office, Bromholme Lane, Brampton, Huntingdon, PE28 4NE
General Enquiries: 03708 506506
Email: enquiries@environment-agency.gov.uk
Website: https://www.gov.uk/government/organisations/environment-agency

Name	Product 6
Description	Model Output Data for Tilbury Integrated Flood Strategy 2015 JBA Consulting.
Licence	Environment Agency Conditional Licence
Conditions	1.0 You may use the Information for your internal or personal purposes and may only sublicense others to use it if you do so under a written licence which includes the terms of these conditions and the agreement and in particular may not allow any period of use longer than the period licensed to you.
	2.0 Notwithstanding the fact that the standard wording of the Environment Agency Conditional Licence indicates that it is perpetual, this Licence has a limited duration of 5 years at the end of which it will terminate automatically without notice.
	3.0 We have restricted use of the Information as a result of legal restrictions placed upon us to protect the rights or confidentialities of others. In this instance it is because of third party data. If you contact us in writing (this includes email) we will, as far as confidentiality rules allow, provide you with details including, if available, how you might seek permission from a third party to extend your use rights.
	4.1 The Information may contain some data that we believe is within the definition of "personal data" under the Data Protection Act 1998 but we consider that we will not be in breach of the Act if we disclose it to you with conditions set out in this condition and the conditions above. This personal data comprises names of individuals or commentary relating to property that may be owned by an individual or commentary relating to the activities of an individual.
	4.2 Under the Act a person who holds and uses or passes to others personal data is responsible for any compliance with the Act and so we have no option but to warn you that this means you have responsibility to check that you are compliant with the Act in respect of this personal data.
	5.0 The location of public water supply abstraction sources must not be published to a resolution more detailed than 1km2. Information about the operation of flood assets should not be published
	6.1 Where we have supplied model data which may include model inputs or outputs you agree to supply to the Environment Agency copies of any assessments/studies and related outputs, modifications or derivatives created pursuant to the supply to you of the Information, all of which are hereinafter referred to as "the Data".

East Anglia Area
Ipswich Office, Iceni House, Cobham Road, Ipswich, Suffolk, IP3 9JD
Brampton Office, Bromholme Lane, Brampton, Huntingdon, PE28 4NE
General Enquiries: 03708 506506
Email: enquiries@environment-agency.gov.uk
Website: https://www.gov.uk/government/organisations/environment-agency

	6.2 You agree, in the public interest to grant to the Environment Agency a perpetual royalty free non-exclusive licence to use the Data or any part thereof for its internal purposes or to use it in any way as part of Environment Agency derivative products which it supplies free of charge to others such as incorporation into the Environment Agency's Open Data mapping products.
Information Warnings	Please be aware that model data is not raw, factual or measured but comprises of estimations or modelled results based on the data available to us.
Attribution	Contains Environment Agency information © Environment Agency and/or database rights.

Name	Product 7
Description	Calibrated and Verified Model Input Data for Tilbury Flood Storage Reservoir Study 2014 by Mott MacDonald, 2D TuFlow.
	Calibrated and Verified Model Input Data for Tilbury Integrated Flood Strategy 2015 JBA Consulting.
Licence	Environment Agency Conditional Licence
Conditions	1.0 You may use the Information for your internal or personal purposes and may only sublicense others to use it if you do so under a written licence which includes the terms of these conditions and the agreement and in particular may not allow any period of use longer than the period licensed to you.
	2.0 Notwithstanding the fact that the standard wording of the Environment Agency Conditional Licence indicates that it is perpetual, this Licence has a limited duration of 5 years at the end of which it will terminate automatically without notice.
	3.0 We have restricted use of the Information as a result of legal restrictions placed upon us to protect the rights or confidentialities of others. In this instance it is because of third party data. If you contact us in writing (this includes email) we will, as far as confidentiality rules allow, provide you with details including, if available, how you might seek permission from a third party to extend your use rights.
	4.1 The Information may contain some data that we believe is within the definition of "personal data" under the Data Protection Act 1998 but we consider that we will not be in breach of the Act if we disclose it to you with conditions set out in this condition and the conditions above. This personal data comprises names of individuals or commentary relating to property that may be owned by an individual or commentary relating to the activities of an individual.

East Anglia Area

Ipswich Office, Iceni House, Cobham Road, Ipswich, Suffolk, IP3 9JD
Brampton Office, Bromholme Lane, Brampton, Huntingdon, PE28 4NE
General Enquiries: 03708 506506
Email: enquiries@environment-agency.gov.uk
Website: https://www.gov.uk/government/organisations/environment-agency

	4.2 Under the Act a person who holds and uses or passes to others personal data is responsible for any compliance with the Act and so we have no option but to warn you that this means you have responsibility to check that you are compliant with the Act in respect of this personal data.
	5.0 The location of public water supply abstraction sources must not be published to a resolution more detailed than 1km2. Information about the operation of flood assets should not be published
	6.1 Where we have supplied model data which may include model inputs or outputs you agree to supply to the Environment Agency copies of any assessments/studies and related outputs, modifications or derivatives created pursuant to the supply to you of the Information, all of which are hereinafter referred to as "the Data".
	6.2 You agree, in the public interest to grant to the Environment Agency a perpetual royalty free non-exclusive licence to use the Data or any part thereof for its internal purposes or to use it in any way as part of Environment Agency derivative products which it supplies free of charge to others such as incorporation into the Environment Agency's Open Data mapping products.
Information Warnings	None
Attribution	Contains Environment Agency information © Environment Agency and/or database rights.

Data Available Online

Many of our flood datasets are available online:

- Flood Map For Planning (<u>Flood Zone 2</u>, <u>Flood Zone 3</u>, <u>Flood Storage Areas</u>, <u>Flood Defences</u>, Areas Benefiting from Defences)
- · Risk of Flooding from Rivers and Sea
- Historic Flood Map
- Current Flood Warnings

What's In Your BackYard (WIYBY) is no longer available.

Most of the data is still available via other sharing services such as <u>DATA.GOV.UK</u>, <u>MAGIC</u> <u>map</u> and new <u>GOV.UK</u> <u>digital services</u>. Where the datasets are no longer available as maps, you will be able to download and use within specialist applications.

To find out all the services the Environment Agency have available, please click here.

For any other enquiries please send your request to us at: Enquiries EastAnglia@environment-agency.gov.uk.

East Anglia Area

Ipswich Office, Iceni House, Cobham Road, Ipswich, Suffolk, IP3 9JD Brampton Office, Bromholme Lane, Brampton, Huntingdon, PE28 4NE

General Enquiries: 03708 506506

Email: enquiries@environment-agency.gov.uk

Website: https://www.gov.uk/government/organisations/environment-agency

Additional information

Please be aware that we now charge for planning advice provided to developers, agents and landowners. If you would like advice to inform a future planning application for this site then please complete our https://www.gov.uk/government/publications/pre-planning-application-enquiry-form-preliminary-opinion and email it to our Sustainable Places team planning.ipswich@environment-agency.gov.uk. They will initially provide you with a free response identifying the following:

- the environmental constraints affecting the proposal;
- the environmental issues raised by the proposal;
- the information we need for the subsequent planning application to address the issues identified and demonstrate an acceptable development;
- any required environmental permits.

If you require any further information from them (for example, a meeting or the detailed review of a technical document) they will need to set up a charging agreement. Further information can be found on our <u>website</u>.

Please note we have published revised climate change allowances, which are available online. These new allowances will need to be reflected in your Flood Risk Assessment. If you want to discuss this please call our Sustainable Places team on 0203 025 5475.

TEAM2100: delivering the first 10 years of investment in tidal flood defences for the Thames Estuary 2100 Plan. For more information, visit the TEAM2100 website or email team2100@jacobs.com

Please get in touch if you have any further queries or contact us within two months if you'd like us to review the information we have sent.

Yours sincerely

Karen Brown

Karen Brown
Customers and Engagement Officer

Ipswich Office, Iceni House, Cobham Road, Ipswich, Suffolk, IP3 9JD Brampton Office, Bromholme Lane, Brampton, Huntingdon, PE28 4NE

General Enquiries: 03708 506506

Email: enquiries@environment-agency.gov.uk

Website: https://www.gov.uk/government/organisations/environment-agency

Amber Potts

From: Jonathan Morley

Sent: 05 February 2019 11:43

To: Tom Dearing; Simon Gamage

Subject: FW: [EXT] EAn/2019/112521 - Tilbury

Attachments: 112521 response.pdf; FRA advisory note.pdf

Categories: Tilbury 10872

Finally have something from the EA.

Need to check files provide the required data sets.

Regards

Jonathan

Jonathan Morley

Principal Consultant **T** +44 1132 206 190

E jonathan.morley@rpsgroup.com

From: Enquiries_EastAnglia < Enquiries_EastAnglia@environment-agency.gov.uk>

Sent: 05 February 2019 11:30

To: Jonathan Morley <jonathan.morley@rpsgroup.com>

Subject: [EXT] EAn/2019/112521 - Tilbury

Dear Mr Morley

Thank you for your enquiry of 10 January 2019 about your work in Tilbury. Please find our response attached. The data has been uploaded to our sharefile system and can be accessed for 30 days using these links: https://ea.sharefile.com/d-s2698345280b421fb, <a href="https://ea.sharefile.com/d-s2698345280b42

If we can be of further help, please do contact us.

Regards

Karen

Karen Brown

Customers & Engagement Officer, Customers & Engagement Team, East Anglia Area **Environment Agency** | Bromholme Lane, Brampton, Huntingdon, Cambridgeshire, PE28 4NE **Environment Agency** | Iceni House, Cobham Road, Ipswich IP3 9JD

enquiries eastanglia@environment-agency.gov.uk

External: 0203 02 55472

Working days: Monday, Tuesday, Wednesday





Creating a better place for people and wildlife







Information in this message may be confidential and may be legally privileged. If you have received this message by mistake, please notify the sender immediately, delete it and do not copy it to anyone else.

We have checked this email and its attachments for viruses. But you should still check any attachment before opening it.

We may have to make this message and any reply to it public if asked to under the Freedom of Information Act, Data Protection Act or for litigation. Email messages and attachments sent to or from any Environment Agency address may also be accessed by someone other than the sender or recipient, for business purposes. Click here to report this email as spam

Amber Potts

From: Jonathan Morley
Sent: 03 April 2019 14:53

To: Tom Dearing; Simon Gamage **Subject:** FW: Tilbury SFRA 2018

Categories: Tilbury 10872

FYI. I will get a HDD sorted for the data.

Regards

Jonathan

Jonathan Morley

Principal Consultant **T** +44 1132 206 190

E jonathan.morley@rpsgroup.com

From: Ruocco, Amy <amy.ruocco@aecom.com>

Sent: 03 April 2019 14:36

To: Jonathan Morley < jonathan.morley@rpsgroup.com>

Subject: RE: Tilbury SFRA 2018

CAUTION: This email originated from outside of RPS.

Hi Jonathan

I think a 1TB drive will be required.

Thanks

Amy

Amy Ruocco, BSc (hons), MSc Senior Water and Flood Risk Consultant, Water, Ports & Power. EMEA D +44-(0)1256-310459 M +44-(0)7917-392160 amy.ruocco@aecom.com

From: Jonathan Morley [mailto:jonathan.morley@rpsgroup.com]

Sent: 03 April 2019 14:05

To: Ruocco, Amy

Subject: RE: Tilbury SFRA 2018

Hi Amy,

We can arrange for a drive to be sent in the post. Can you let me know the rough size of drive required?

Regards

Jonathan

Jonathan Morley

Principal Consultant **T** +44 1132 206 190

E jonathan.morley@rpsgroup.com

From: Ruocco, Amy <amy.ruocco@aecom.com>

Sent: 03 April 2019 13:57

To: Jonathan Morley < jonathan.morley@rpsgroup.com >

Cc: <u>amcdonald@thurrock.gov.uk</u>; Tom Dearing <<u>tom.dearing@rpsgroup.com</u>>

Subject: RE: Tilbury SFRA 2018

CAUTION: This email originated from outside of RPS.

Hi Jonathan

We do hold the model files but we would need a hard drive from you as the model is very large. If Thurrock are happy for me to provide it direct, please can you send a hard drive to me at;

AECOM Midpoint Alencon Link Basingstoke **RG21 4PP**

Best Regards

Amy

Amy Ruocco, BSc (hons), MSc Senior Water and Flood Risk Consultant, Water, Ports & Power. EMEA D +44-(0)1256-310459 M +44-(0)7917-392160 amy.ruocco@aecom.com

From: Jonathan Morley [mailto:jonathan.morley@rpsgroup.com]

Sent: 03 April 2019 13:48

To: Ruocco, Amy

Cc: amcdonald@thurrock.gov.uk; Tom Dearing

Subject: Tilbury SFRA 2018

Good afternoon Amy,

Hope you are well?

I have been provided with your contact details by Alison McDonald within Thurrock Council.

We are presently looking to get hold of the underlying grid files associated with the Tilbury SFRA 2018 model outputs.

Please can you let me know if you hold these on file and whether there would be any fees applicable with supplying the data.

Best regards

Jonathan

Jonathan Morley

Principal Consultant RPS | Consulting UK & Ireland Suite D10, Josephs Well, Hanover Walk Leeds, West Yorkshire LS3 1AB, United Kingdom T +44 1132 206 190

E jonathan.morley@rpsgroup.com rpsgroup.com





This e-mail message and any attached file is the property of the sender and is sent in confidence to the addressee only.

Internet communications are not secure and RPS is not responsible for their abuse by third parties, any alteration or corruption in transmission or for any loss or damage caused by a virus or by any other means.

RPS Group Plc, company number: 208 7786 (England). Registered office: 20 Western Avenue Milton Park Abingdon Oxfordshire OX14 4SH.

RPS Group Plc web link: http://www.rpsgroup.com



This e-mail message and any attached file is the property of the sender and is sent in confidence to the addressee only.

Internet communications are not secure and RPS is not responsible for their abuse by third parties, any alteration or corruption in transmission or for any loss or damage caused by a virus or by any other means.

RPS Group Plc, company number: 208 7786 (England). Registered office: 20 Western Avenue Milton Park Abingdon Oxfordshire OX14 4SH.

RPS Group Plc web link: http://www.rpsgroup.com

Amber Potts

From: Jonathan Morley
Sent: 08 August 2019 13:48

To: 'atroup@stateraenergy.co.uk'; Tom Dearing; Simon Gamage

Subject: FW: Tilbury FGP

Categories: Tilbury 10872

Good afternoon,

Please see below for information.

Best regards

Jonathan

Jonathan Morley

Principal Consultant
RPS | Consulting UK & Ireland
T +44 1132 206 190
E jonathan.morley@rpsgroup.com

From: Abbott, Pat N <Pat.Abbott@environment-agency.gov.uk>

Sent: 08 August 2019 13:45

To: Jonathan Morley <jonathan.morley@rpsgroup.com>

Subject: RE: Tilbury FGP

CAUTION: This email originated from outside of RPS.

Hi Jonathan

We have had chats here about resilience and resistance and ultimately this is an issue for the LPA. When we review FRA's we are not prescriptive regarding requirements in this area. So it is up to you what flood events you want to protect against, or be resilient for. Obviously recognising that you shouldn't be aiming to exclude more than 0.6m of water in line with 'Improving the Flood Performance of New Buildings'.

I hope that helps, perhaps the first stop is speaking to Thurrock council – the emergency planner is Ade Adesina, he maybe a useful contact.

Thanks

Pat

From: Jonathan Morley [mailto:jonathan.morley@rpsgroup.com]

Sent: 06 August 2019 11:29

To: Abbott, Pat N <Pat.Abbott@environment-agency.gov.uk>

Cc: Tom Dearing <tom.dearing@rpsgroup.com>; Simon Gamage <GamageS@rpsgroup.com>;

'atroup@stateraenergy.co.uk' atroup@stateraenergy.co.uk

Subject: Tilbury FGP

Hi Pat,

Hope you are well?

We have finally received the Tilbury SFRA model outputs from AECOM.

If possible please can we open a dialogue with the EA to establish a reasonable level of flood resilience and resistance given the range of model scenarios undertaken?

Best regards

Jonathan

Jonathan Morley

Principal Consultant
RPS | Consulting UK & Ireland
Suite D10, Josephs Well, Hanover Walk
Leeds, West Yorkshire LS3 1AB, United Kingdom
T +44 1132 206 190
D +44 113 2204427 M +44 7920 566017
E jonathan.morley@rpsgroup.com
rpsgroup.com





This e-mail message and any attached file is the property of the sender and is sent in confidence to the addressee only.

Internet communications are not secure and RPS is not responsible for their abuse by third parties, any alteration or corruption in transmission or for any loss or damage caused by a virus or by any other means.

RPS Group Plc, company number: 208 7786 (England). Registered office: 20 Western Avenue Milton Park Abingdon Oxfordshire OX14 4SH.

RPS Group Plc web link: http://www.rpsgroup.com

This message has been scanned and no issues were discovered. Click here to report this email as spam

Information in this message may be confidential and may be legally privileged. If you have received this message by mistake, please notify the sender immediately, delete it and do not copy it to anyone else.

We have checked this email and its attachments for viruses. But you should still check any attachment before opening it.

We may have to make this message and any reply to it public if asked to under the Freedom of Information Act, Data Protection Act or for litigation. Email messages and attachments sent to or from any Environment Agency address may also be accessed by someone other than the sender or recipient, for business purposes. Click here to report this email as spam

Amber Potts

From: Jonathan Morley
Sent: 23 March 2020 14:49

To: Tom Dearing
Cc: Daniel Smyth

Subject: FW: Interim Climate change

Categories: Tilbury 10872

Tom,

Please see below.

Dated 03/12/2019.

Regards

Jonathan

Jonathan Morley

Associate Director - Hydrology RPS | Consulting UK & Ireland T +44 1132 206 190 E jonathan.morley@rpsgroup.com

From: Abbott, Pat <Pat.Abbott@environment-agency.gov.uk>

Sent: 03 December 2019 09:54

To: Jonathan Morley < jonathan.morley@rpsgroup.com>

Subject: RE: Interim Climate change

CAUTION: This email originated from outside of RPS.

Hi Jonathan

I have spoken to our flood team this morning and they have indicated that you should use the current data that is available. The box which talks about the interim guidance is a bit misleading, as it is not currently available. I am told our modelling teams are still considering this and so to date no updates are available.

Hope that makes sense.

Pat

From: Jonathan Morley [mailto:jonathan.morley@rpsgroup.com]

Sent: 02 December 2019 15:47

To: Abbott, Pat < Pat.Abbott@environment-agency.gov.uk

Cc: Tom Dearing < tom.dearing@rpsgroup.com >; David Gabb < David.Gabb@rpsgroup.com >

Subject: Interim Climate change

Hi Pat,

Thank you for your time earlier.

As discussed, would it be possible to provide a copy of the EA's most recent climate change allowances?

I note from the GOV.UK website that this information is only available upon request from the EA, https://www.gov.uk/guidance/flood-risk-assessments-climate-change-allowances#contact.

Thank you again for your help.

Best regards

Jonathan

Jonathan Morley

Principal Consultant
RPS | Consulting UK & Ireland
Suite D10, Josephs Well, Hanover Walk
Leeds, West Yorkshire LS3 1AB, United Kingdom
T +44 1132 206 190
D +44 113 2204427 M +44 7920 566017
E jonathan.morley@rpsgroup.com
rpsgroup.com





This e-mail message and any attached file is the property of the sender and is sent in confidence to the addressee only.

Internet communications are not secure and RPS is not responsible for their abuse by third parties, any alteration or corruption in transmission or for any loss or damage caused by a virus or by any other means.

RPS Group Plc, company number: 208 7786 (England). Registered office: 20 Western Avenue Milton Park Abingdon Oxfordshire OX14 4SH.

RPS Group Plc web link: http://www.rpsgroup.com

Information in this message may be confidential and may be legally privileged. If you have received this message by mistake, please notify the sender immediately, delete it and do not copy it to anyone else. We have checked this email and its attachments for viruses. But you should still check any attachment before opening it. We may have to make this message and any reply to it public if asked to under the Freedom of Information Act, Data Protection Act or for litigation. Email messages and attachments sent to or from any Environment Agency address may also be accessed by someone other than the sender or recipient, for business purposes.

Amber Potts

From: Tung, Navtej < NTung@thurrock.gov.uk>

Sent: 01 March 2019 13:18 **To:** Jonathan Morley

Cc: Purvis, Chris; Tom Dearing; Simon Gamage; McDonald, Alison

Subject: RE: Tilbury SFRA 2018

Categories: Tilbury 10872

CAUTION: This email originated from outside of RPS.

Hi Jonathan,

Thank you for your email. I have asked my colleague Alison to identify if she is able to access the model outputs to share with you. The SFRA was not developed by my team and therefore I need to enquire as to who developed the modelling work, and if we are in a position to share.

She will be in touch with you midday through next week, as I don't believe she will be able to make the appropriate enquiries until Tuesday at the earliest.

I hope that helps,

Navtej

Navtej Tung I Strategic Transport Manager I Place

ntung@thurrock.gov.uk | t +44 (0) 1375 652006 | Int 64187 | m +44 (0) 7795373719 Thurrock Council, Civic Offices, New Road, Grays, Essex RM17 6SL

An ambitious and collaborative community which is proud of its heritage and excited by its diverse opportunities and future

🕼 thui



From: Jonathan Morley [mailto:jonathan.morley@rpsgroup.com]

Sent: 27 February 2019 14:30

To: Tung, Navtej

Cc: Purvis, Chris; Tom Dearing; Simon Gamage

Subject: RE: Tilbury SFRA 2018

Hi Nav,

I was wondering if you have managed to look into the below request for information associated with the 2018 SFRA?

Please give me a call to discuss further as required.

Best regards

Jonathan

Jonathan Morley

Principal Consultant
RPS | Consulting UK & Ireland
Suite D10, Josephs Well, Hanover Walk
Leeds, West Yorkshire LS3 1AB, United Kingdom
T +44 1132 206 190
D +44 113 2204427 M +44 7920 566017
E jonathan.morley@rpsgroup.com
rpsgroup.com



Proudly unveiling our new brand. Making complex easy. It's what we do.

From: Jonathan Morley

Sent: 15 February 2019 16:10

To: 'ntung@thurrock.gov.uk' <ntung@thurrock.gov.uk>

Cc: 'Purvis, Chris' <CPurvis@thurrock.gov.uk>; Tom Dearing <tom.dearing@rpsgroup.com>;

'pat.abbott@environment-agency.gov.uk' <pat.abbott@environment-agency.gov.uk>; Simon Gamage

<GamageS@rpsgroup.com>
Subject: Tilbury SFRA 2018

Hi Nav,

Following a discussion with your colleague Alison MacDonald I understand that you are the best person to discuss obtaining the 2018 SFRA model outputs.

We are presently looking to progress the development of a site near Tilbury and the underlying data used to inform the breach model outputs would be very helpful is establishing an appropriate level of flood resilience and/or resistance, where required.

I look forward to hearing from you soon.

Best regards

Jonathan

Jonathan Morley

Principal Consultant
RPS | Consulting UK & Ireland
Suite D10, Josephs Well, Hanover Walk
Leeds, West Yorkshire LS3 1AB, United Kingdom
T +44 1132 206 190
D +44 113 2204427 M +44 7920 566017
E jonathan.morley@rpsgroup.com
rpsgroup.com



Proudly unveiling our new brand.

Making complex easy. It's what we do.

This e-mail message and any attached file is the property of the sender and is sent in confidence to the addressee only.

Internet communications are not secure and RPS is not responsible for their abuse by third parties, any alteration or corruption in transmission or for any loss or damage caused by a virus or by any other means.

RPS Group Plc, company number: 208 7786 (England). Registered office: 20 Western Avenue Milton Park Abingdon Oxfordshire OX14 4SH.

RPS Group Plc web link: http://www.rpsgroup.com

Disclaimer

The information in this e-mail and any attachment(s) are intended to be confidential and may be legally privileged. Access to and use of its content by anyone else other than the addressee(s) may be unlawful and will not be recognised by Thurrock Council for business purposes. If you have received this message by mistake, please notify the sender immediately, delete it and do not copy it to anyone else. Thurrock Council cannot accept any responsibility for the accuracy or completeness of this message as it has been transmitted over a public network.

Any opinions expressed in this document are those of the author and do not necessarily reflect the opinions of Thurrock Council.

Any attachment(s) to this message has been checked for viruses, but please rely on your own virus checker and procedures.

Senders and recipients of e-mail should be aware that under the UK Data Protection and Freedom of Information legislation these contents may have to be disclosed in response to a request.

All e-mail sent to or from this address will be processed by Thurrock Council's corporate e-mail system and may be subject to scrutiny by someone other than the addressee.

This email has been scanned for viruses and malware, and may have been automatically archived by **Mimecast Ltd**, an innovator in Software as a Service (SaaS) for business. Providing a **safer** and **more useful** place for your human generated data. Specializing in; Security, archiving and compliance. To find out more <u>Click Here</u>.

contact

From: ESP Utilities Group Ltd <donotreply@espug.com>

Sent: 15 October 2019 12:35

To: contact

Subject: Your Reference: The Thurrock Power Development Our Reference: PE139666. Plant

Not Affected Notice from ES Pipelines

Attachments: ESN020541 - UKP5697 - DWG350 - Rev6 - Site Layout and Gas Mains Routes -

IGT.pdf

Andrew Troup Thurrock Power Limited 1st Floor London W8 7LP

15 October 2019

Reference: The Thurrock Power Development

Dear Sir/Madam,

Thank you for your recent plant enquiry at: Land to the North of Tilbury substation, Walton Common, Thurrock, RM18 8UL.


I can confirm that ESP Utilities Group Ltd has no gas or electricity apparatus in the vicinity of this site address and will not be affected by your proposed works. **However there is a gas network nearby for which an as-laid is enclosed.**

ESP Utilities Group Ltd are continually laying new gas and electricity networks and this notification is valid for 90 days from the date of this letter. If your proposed works start after this period of time, please re-submit your enquiry.

Important Notice

Please be advised that any enquiries for ESP Connections Ltd, formerly known as British Gas Connections Ltd, should be sent directly to us at the address shown above or alternatively you can email us at: PlantResponses@espug.com

Plant Protection Team **ESP Utilities Group Ltd**



Bluebird House Mole Business Park Leatherhead KT22 7BA

2 01372 587500 **3** 01372 377996

http://www.espug.com

The information in this email is confidential and may be legally privileged. It is intended solely for the addressee. Access to this email by anyone else is unauthorised. If you are not the intended recipient, any disclosure, copying, distribution or any action taken or omitted to be taken in reliance on it, is prohibited and may be unlawful.



contact

From: Adam Trussell <adam.trussell@nwl.co.uk>

Sent: 21 October 2019 13:05

To: contact

Subject: Thurrock Power Limited ESW Water Main Diversion Response

Attachments: STANDARD CONDITIONS FOR WORKING NEAR NORTHUMBRIAN WATER

APPARATUS.pdf; DA-F069_Developer_Services_Mains_Diversion_Application_Form_

17.pdf

Dear Sir/Madam,

I have been passed a copy of your documents from our Property Services department via our Legal Affairs & Secretariat department regarding the Thurrock Power Limited Proposed Flexible Generation Project.

I was requested by the Diversions Project Manager to assess for any potential water main diversions. I reviewed the supplied plan **Zone plan October 2019** and Essex & Suffolk Water (ESW) do have water mains in the vicinity and would require assessment of any proposed construction in the vicinity of the water mains.

The area for assessment is located within D1 – Corridor for Gas pipeline and potentially H – Access Route. C2 plans showing ESW assets can be requested from <u>plans@eswater.co.uk</u> and also attached is the *working near water mains* and a *diversion application forms for information*.

When known please forward diversion enquires to NDC@nwl.co.uk

Further Information Website Links

C2 Request <u>Link</u> Diversions Link

Regards **Adam Trussell**Designer

T: 01268 664 148 E: <u>adam.trussell@nwl.co.uk</u>
Tweet us: @eswater_care W: <u>www.eswater.co.uk</u>

Essex & Suffolk Water, Sandon Valley House, Canon Barns Road, East Hanningfield, Chelmsford, CM3 8BD



This email and its attachments are intended for the addressee only and may be confidential or privileged. If this email has come to you in error, you should take no action based on it. Please return it to the sender immediately and then delete it.

Unless expressly stated, opinions in this message are those of the individual sender and not of Northumbrian Water Limited.

You should be aware that this email, and any reply to it, may need to be made public under right to know legislation, or in connection with litigation. Emails may also be monitored in accordance with our legal responsibilities.

While Northumbrian Water Limited has scanned this email and its attachments for security threats, including computer viruses, we have no liability for any damage which you may sustain as a result of any such viruses. You are advised to carry out your own virus checks before opening any attachment.

Northumbrian Water Limited, registered in England and Wales number 2366703.

Registered office: Northumbria House, Abbey Road, Pity Me, Durham DH1 5FJ.

www.nwl.co.uk



Andrew Troup
Freepost THURROCK POWER
contact@thurrockpower.co.uk

South West Group Service Delivery Point

Basildon Fire Station Broadmayne Basildon SS14 1EH

Enquiries to : Ken Acton

2 01376576700

www.essex-fire.gov.uk

Our Ref: CAS-627953

Your Ref: N/A

Date: 30th October, 2019

Dear Sir,

Re: Town & Country Planning Act 1990

Planning Application No.: EN010092-000018

Description: Thurrock Power Development Consent Order

Location: Land to the North of Tilbury Substation, Walton Common, Tilbury, Essex. RM18 8UL

Thank you for your letter dated 9th October, 2019 enclosing drawings of the above proposal as follows:

3 x drawings numbered 10872-0005-18 plan showing zones within the DCO boundary at October 2018:

10872-0005-38 zone plans showing the now proposed DCO boundary;

10872-0138-09 change plan showing the project changes now proposed:

10872-0138-09; showing the project changes now proposed;

10872-0138-09 change plan showing the project changes now proposed;

10872-0156-06 Plan showing the DCO boundary now proposed

The application has been considered and I draw your attention to the following comments:

Access

Access for Fire Service purposes has been considered in accordance with the Essex Act 1987 - Section 13.

The arrangements should be in accordance with the details contained in the Approved Document to Building Regulation B5

More detailed observations on access and facilities for the Fire Service will be considered at Building Regulation consultation stage.

1

Building Regulations

It is the responsibility of anyone carrying out building work to comply with the relevant requirements of the Building Regulations. Applicants can decide whether to apply to the Local Authority for Building Control or to appoint an Approved Inspector.

Local Authority Building Control will consult with the Essex Police, Fire and Crime Commissioner Fire and Rescue Authority (hereafter called "the Authority") in accordance with "Building Regulations and Fire Safety - Procedural Guidance".

Approved Inspectors will consult with the Authority in accordance with Regulation 12 of the Building (Approved Inspectors etc.) Regulations 2010 (as amended).

Water Supplies

The architect or applicant is reminded that additional water supplies for firefighting may be necessary for this development. The architect or applicant is urged to contact the Water Technical Officer at Service Headquarters, telephone 01376-576344.

Sprinkler Systems

"There is clear evidence that the installation of Automatic Water Suppression Systems (AWSS) can be effective in the rapid suppression of fires. Essex County Fire & Rescue Service (ECFRS) therefore uses every occasion to urge building owners and developers to consider the installation of AWSS. ECFRS are ideally placed to promote a better understanding of how fire protection measures can reduce the risk to life, business continuity and limit the impact of fire on the environment and to the local economy.

Even where not required under Building Regulations guidance, ECFRS would strongly recommend a risk based approach to the inclusion of AWSS, which can substantially reduce the risk to life and of property loss. We also encourage developers to use them to allow design freedoms, where it can be demonstrated that there is an equivalent level of safety and that the functional requirements of the Regulations are met."

If you have any further queries, then please contact the above Officer quoting our reference number.

Yours faithfully

Ken Acton

Technical Fire Safety



Thurrock Power contact@thurrockpower.co.uk

Planning & Regeneration Department

Ask for: Tony Chadwick **Telephone:** 01474 337404

Email: tony.chadwick@gravesham.gov.uk

My ref: 20191074

Your ref:

Date: 14 November 2019

Dear Sirs

Consultation under Section 48 of the Planning Act 2008 (as amended), by Thurrock Power Ltd, in regard to proposed changes to the proposal for the construction, operation and decommissioning of a flexible generation power plant providing up to 600 Mega Watts (mw) of electrical generation capacity on a fast response basis, together with up to 500mw of battery storage

Gravesham Borough Council would like to make the following comments/observations in relation to your recent fresh consultation under section 42 of the Planning Act 2008 (as amended) in relation to proposed changes to the project compared with that subject to section 42 consultation from 16 October 2018 to 14 November 2018.

The Borough Council responded on the 14 November 2018 to the previous section 42 consultation. The current proposed changes are, in your summary, in this consultation are:

- Construction access to the site will be taken from the south and west rather than to the north;
- A new permanent causeway into the River Thames will be constructed and used during construction for the delivery of abnormal indivisible loads by water, along with a haul road from the causeway to the construction site. There are two, alternative, options proposed for the route of that haul road in this consultation;
- Primary construction access will be from the west through land to the north of the recently constructed Tilbury 2 site and will connect the main Project site to the A1089 public highway;
- Previously proposed access routes for abnormal indivisible loads have been removed from the Project;
- Previously proposed works to existing public highways to the north of the Project site and the creation of a new construction haul road running east-west from the A126 Gateway Academy roundabout have been removed from the Project;
- Alteration of the areas of land to be used for wildlife habitat compensation;



- Additional land to the west of the main Project site has been included for carbon capture readiness; and
- A new footpath has been added to link Fort Road with the replacement common land included in the Project.

The primary change of relevance to Gravesham Borough Council is the proposal to construct a new permanent causeway into the River Thames along with two alternative access routes, with the consequential amendments to the red line boundary. This brings the construction facilities much closer to the east side of Gravesend and also directly impacts on the marine environment.

The Project Changes report sets out the reasons for the causeway and an outline of its design. Impact on salt marsh is noted along with other issues to do with the dredged channel. There is however no discussion of the landscape, noise, lighting, historic environment and other potential impacts on Gravesham or Thurrock from the proposal. As use of causeway is dictated by the tide it has to be assumed that it could be operational at any point of the day or night. Para 3.5 makes reference to the top of the causeway being 'X meters AOD', please clarify what this should say.

It may be noted that in the September 2018 Scoping Opinion from PINS Table 1.5 on Construction Impacts it says 'If the option to transport materials/abnormal loads via water is pursued, noise impacts from ships/barges should be assessed where significant effects are likely'. This was scoped out previously as no longer being proposed, but is now logically back in scope. There is no information provided on these potential implications of the new proposed causeway so it is not possible to make further comment.

It will be necessary to explore the implications from these proposals on Gravesham including the in combination effects. Tilbury 2 is now permitted and under construction, and far more is known about Lower Thames Crossing than when the original consultation was carried out. From these revised proposals and following the list in Part 5 of the Overarching National Policy Statement for Energy (EN-1, July 2011) lists generic impacts that may arise from infrastructure projects. The following would appear to be potentially relevant:

- 5.2 Air quality and emissions including from marine vessels
- 5.3 Biodiversity and geological conservation
- 5.5 Coastal change
- 5.6 Dust, odour, artificial light, smoke, steam and insect infestation (unexploded ordnance may also be an issue in this areas)
- 5.7 Flood risk
- 5.8 Historic environment
- 5.9 Landscape and visual
- 5.10 Land use including open space, green infrastructure and Green Belt
- 5.11 Noise and vibration
- 5.12 Socio-economic
- 5.15 Water Quality and resources

It is not clear what the future use of the causeway is, which is described as permanent (para 3.1). The new Zone plan (Zone G) suggests that the access connections are temporary whereas for one of the deleted links (see para 3.16 (c)) it was suggested it would remain should large loads be required in the future. Clarity, and the carrying out of environmental assessment, is required.

It is noted that PINS advised the applicant to 'consider a SoCG with neighbouring Local Authorities regarding visual impacts from the project' (S.51 advice 31 Jan 2019). Combined with the proposed changes it would be helpful to have a meeting to understand the proposals better and explore common ground, and meet the PINS suggestion.

The Council has previously advised that a Planning Performance Agreement should be put in place as no fees are received for this proposal. This means that all costs for GBC's input into the project is being borne by the Council.

INFORMATIVES:-

1 DRAWINGS AND DOCUMENTS

For the avoidance of doubt the following drawings/documents were considered in the formulation of this response:

Applicants covering letter Project Changes Report Section 48 Notice Zone Plan October 2018 Zone Plan October 2019 DCO boundary October 2019

Reference has also been made to the section 51 advice to the Applicant from Planning Inspectorate:

Meeting Note 31 January 2019 Meeting Note 20 September 2019 And the Scoping Opinion September 2018

Yours faithfully

Principal Transport & NSIP Project Manager

contact

From: Karen Thorpe <karen@harlaxton.com>

Sent: 18 October 2019 16:09

To: contact

Subject: Thurrock Power Ltd - Flexible Generation Plant in Thurrock

Good afternoon,

Thank you for sending the relevant information and material regarding the Flexible Generation Plant in Thurrock.

Harlaxton Energy Networks Ltd. at this time has no assets in the area, and will not be implementing any in the near future, therefore Harlaxton has no comment to make on this scheme.

Kind Regards

Karen Thorpe

0844 800 1813

Toll Bar Road, Marston, Grantham, Lincs, NG32 2HT

For any electricity power issues please call our Emergency Line 0800 055 6288. For any gas issues please call the National Gas Emergency Line 0800 111 999.

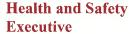


Visit our website www.harlaxtonenergynetworks.co.uk and explore at your leisure

This e-mail and any attachments may be confidential and the subject of legal professional privilege. Any disclosure, use, storage or copying of this e-mail without the consent of the sender is strictly prohibited. Please notify the sender immediately if you are not the intended recipient and then delete the e-mail from your Inbox and do not disclose the contents to another person, use, copy or store the information in any medium. Please visit our website www.harlaxtonenergynetworks.co.uk or directly click on the following link privacypolicy. This notice advises you about the data we collect, how we use it, your rights to control that information, how we maintain the security of your information, your rights to access the information we hold on you and contact details on who to approach for further information on the data we hold.



Please consider the environment before printing this e-mail





CEMHD Policy - Land Use Planning NSIP Consultations Building 1.2 Redgrave Court Merton Road Bootle, Merseyside L20 7HS

Thurrock Power

(By e-mail only)

HSE email: NSIP.applications@hse.gov.uk

05 November 2019

Dear Thurrock Flexible Generation Plant Project Team

Section 42 Planning Act 2008: Statutory Consultation

- Thurrock Flexible Generation Plant

Thank you for your letter of the 24 October 2019 consulting on the proposed Thurrock Flexible Generation Plant under Section 42 of The Planning Act 2008.

HSE's land use planning advice

Will the proposed development fall within any of HSE's consultation distances?

According to HSE's records there are no major accident hazard sites and two major accident hazard pipelines within the proposed development boundary of the Thurrock Flexible Generation Plant for this Nationally Significant Infrastructure Project:

Major accident hazard pipelines:

- 1) HSE ref 8189, operated by National Grid PLC; 5 feeder Hordon / Tilbury Thomas North
- 2) HSE ref 8191; operated by National Grid PLC; 18 feeder Stapleford / Tilbury Thomas North

This is based on, for example, drawing number 10872-0005-38 'Thurrock Flexible Generation Plant, Zone Plan Showing Zones Within The Now Proposed DCO Boundary, dated 30/09/19.

However, according to the same drawing, there will be no permanent populations in the consultation distances around the pipelines. Therefore, for land use planning purposes, HSE would not advise against this Nationally Significant Infrastructure Project.

Hazardous Substance Consent

The presence of hazardous substances on, over or under land at or above set threshold quantities (Controlled Quantities) may require Hazardous Substances Consent (HSC) under the Planning (Hazardous Substances) Act 1990 as amended. The substances, alone or when aggregated with others for which HSC is required, and the associated Controlled Quantities, are set out in The Planning (Hazardous Substances) Regulations 2015 as amended.

Hazardous Substances Consent would be required to store or use any of the Named Hazardous Substances or Categories of Substances at or above the controlled quantities set out in Schedule 1 of these Regulations.

Further information on HSC should be sought from the relevant Hazardous Substances Authority.

Explosives sites

HSE has no comment to make as there are no licensed explosives sites in the vicinity.

Electrical Safety

No comment from a planning perspective.

Please note that any further electronic communication on this project can be sent directly to HSE's designated e-mail account for NSIP applications, the details of which can be found at the top of this letter, or hard copy correspondence should be sent to:

Mr Dave Adams (MHPD) NSIP Consultations 1.2 Redgrave Court Merton Road Bootle Merseyside L20 7HS

Yours sincerely

pp Linda Cowen

Dave Adams CEMHD4 Policy

contact

From: Burgess, Janice <Janice.Burgess@highwaysengland.co.uk>

Sent: 08 November 2019 17:43

To: contact
Cc: Planning SE

Subject: Thurrock Power Limited- Consultation on Project Changes

Consultation: Thurrock Power Limited- Consultation on Project Changes

Highways England Ref.: #8818

Dear Andrew,

Thank you for your letter dated 9th October 2019 inviting Highways England to comment on the above consultation, which indicated that a response was required by 11th November.

Highways England has been appointed by the Secretary of State for Transport as strategic highway company under the provisions of the Infrastructure Act 2015 and is the highway authority, traffic authority and street authority for the strategic road network (SRN). The SRN is a critical national asset and, as such, Highways England works to ensure that it operates and is managed in the public interest, both in respect of current activities and needs as well as in providing effective stewardship of its long-term operation and integrity. We will therefore be concerned with proposals that have the potential to impact the safe and efficient operation of the SRN.

Having examined the information provided, we have no objection to the proposed changes; relocation of the construction access and installation of a new permanent causeway. [] We welcome the proposal to bring as much as possible to site via the river.

Point 3.19 states that Highways England are generally satisfied with the construction vehicles using the Asda roundabout, subject to the timings of construction vehicles being managed through a Construction Traffic Management Plan (CTMP). [] I cannot recall where I have given this assurance. In fact I raised several concerns about the amount of HGV's using the Asda roundabout as a u-turn to get to the development site. I also raised a concern about the potential safety implications of HGV's making the u-turn movement at the Asda roundabout. This is not a movement generally associated with this location. I would like to see the evidence to support the movement of construction vehicles between the Tilbury Port site to the development site. I have not had sight of a [] draft CTMP to date and we are also not clear on the number of construction vehicles that will be generated by this development. These details should be provided to Highways England as soon as possible, so we can continue to work collaboratively with you to ensure there is no detrimental impact to the SRN[] and that your development proposals can proceed without undue delay.

Should you have any queries regarding this matter, please contact us at planningse@highwaysengland.co.uk.

Regards,

Janice

Janice Burgess, Spatial Planner

Highways England Company Limited Bridge House, 1 Walnut Tree Close, Guildford, Surrey, GU1 4LZ Registered in England and Wales No. 9346363

Direct Tel: 0300 470 1055 | Mobile: 07834 333782

www.highwaysengland.co.uk



This email may contain information which is confidential and is intended only for use of the recipient/s named above. If you are not an intended recipient, you are hereby notified that any copying, distribution, disclosure, reliance upon or other use of the contents of this email is strictly prohibited. If you have received this email in error, please notify the sender and destroy it.

Highways England Company Limited | General enquiries: 0300 123 5000 | National Traffic Operations Centre, 3 Ridgeway, Quinton Business Park, Birmingham B32 1AF | https://www.gov.uk/government/organisations/highways-england | info@highwaysengland.co.uk

Registered in England and Wales no 9346363 | Registered Office: Bridge House, 1 Walnut Tree Close, Guildford, Surrey GU1 4LZ

Consider the environment. Please don't print this e-mail unless you really need to.



A. Troup Esq Thurrock Power Ltd 145 Kensington Church Street London W8 7LP

11th November 2019

Dear Mr Troup,

Thurrock Power Ltd: Proposed Flexible Generation Plant Consultation on Project Changes

Thank you for your letter, dated 9th October 2019, regarding this proposed development project.

Please note that this response is being sent on behalf of our colleagues based at our East of England office and that all subsequent correspondence should continue to be sent to our Cambridge office.

We are also aware that you have not engaged with us through our Enhanced Advisory Service for pre-application advice. We hope that you will take action to address this situation as there are matters which we have identified here which should be addressed during pre-application.

We understand that this proposed development is classified as Nationally Significant Infrastructure and that you consulted us with a Preliminary Environmental Information Report (PEIR) in October 2018. However, we note that since the PEIR consultation exercise, the design of the proposed project has changed hence this consultation request to us. We have therefore considered the changes, as numbered within your above referenced letter, and we offer the following comments with specific regard to:

- Project change No.1 Access road being taken from the south and west rather than to the north; and
- Project change No.2 Construction of a new permanent causeway into the River Thames to allow the delivery of very large loads by water.





Despite the changes to the development, we feel that many of the comments made during the EIA Scoping exercise (our response to the Planning Inspectorate, dated 6th September 2018) and in response to the PEIR consultation stage (our advice letter dated 14th November 2018) are still relevant.

It is our advice that this proposed development has the potential to impact on deposits of archaeological and palaeo-environmental interest that have been classed as being significant. In particular, as required by the Overarching National Policy Statement for Energy (EN-1), it is apparent that a detailed assessment and evaluation of buried archaeological remains has yet to be completed to inform the preparation of an EIA for this proposed development. It is noticeable that the PEIR in Table 1.4 makes it clear that due to the option of installation of a cooling water pipeline not being pursued that "...no impacts on marine archaeology would occur."

We therefore have not been provided with an assessment by any professional, accredited and experienced archaeological consultant or contractor to determine what the possible risks to any aspect of the historic environment as might be attributable to the construction of a permanent causeway within the tidal Thames. These impacts may be either direct, physically impacting/disturbing deposits or remains, or indirect, altering the local hydrology that may result in waterlogged archaeological deposits in adjacent areas drying out and degrading. For example, the area identified for the causeway has been characterised as an area of saltmarsh and mudflat extending from the upper shore to the low tide mark. There is potential for deposits of archaeological and palaeo-environmental interest to be present in these areas, as well as the potential for waterlogged organic deposits/remains to be preserved. It is therefore important to understand how archaeological remains located within and adjacent to the proposed development may be affected.

The summary of potential environmental effects, mitigation and monitoring presented within PEIR Table 6.1 is therefore incomplete and a supplementary summary table should be produced. Furthermore, the required archaeological assessment should specify the techniques and methodologies to be adopted for all subsequent survey investigations and set out within an outline or draft archaeological Written Scheme of Investigation (WSI). It is apparent from the limited information presented to us in your letter, as dated above, that you must now determine the archaeological potential of the areas subject to impact by this proposed project. Such an assessment must incorporate a strategy to investigate and sample in accordance with a WSI produced in consultation with Historic England and the relevant local authority. We therefore recommend that the following Historic England documents are referred to within any draft WSI produced:

- Historic England (2011) Environmental Archaeology;
- Historic England (2016) Preservation of Archaeological Remains; and
- Historic England (2018) Waterlogged Organic Artefacts

We also recommended that a deposit model is prepared as part of the Desk-Based Assessment (DBA) which should inform the historic environment chapter of the Environmental Statement. Data used in this model should utilise geotechnical investigations conducted at nearby sites and the British Geological Survey borehole register. It is the purpose of this exercise to collate existing information to characterise and understand the sequence of deposits that could be impacted by the





proposed development, as well as investigating the archaeological potential. We therefore direct you to the following publication for further information:

• Carey, C., Howard, A.J., Knight, D., Corcoran, J. and Heathcote (2018) Deposit Modelling and Archaeology. University of Brighton & Historic England

It should also be noted that the preliminary DBA deposit model should inform the preparation of a draft WSI so that geophysics and geotechnical investigation techniques used are suitable to guide the design of this proposed development. This is especially useful in areas where deep features/remains are expected and where deeply buried organic deposits such as peat are expected.

We have also checked our National Record of the Historic Environment for this location and it is noticeable that there are records held for this section of the tidal Thames. It is therefore relevant that the additional archaeological assessment that now needs to be conducted adequately determines the risk of encountering possibly previously unknown historic or archaeological sites, especially at the location identified for the proposed permanent causeway.

In conclusion, we recommend that you prepare the following draft documents for consultation with us and the relevant local authority during any remaining preapplication stage of project preparation:

- a supplementary summary of potential environmental effects, mitigation and monitoring to include all relevant proposed changes;
- a DBA technical report comprising a preliminary sedimentary deposit model for the location of the proposed permanent causeway; and
- a draft archaeological WSI which is also to be stipulated as a condition within any draft Development Consent Order (including deemed Marine Licence).

Please note that all further requests for advice made to us should now be part of an agreed Enhanced Advisory Service contract.

Yours sincerely,



Dr Christopher Pater **Head of Marine Planning**





From: Richard Underwood <Richard.Underwood@instalcom.co.uk>

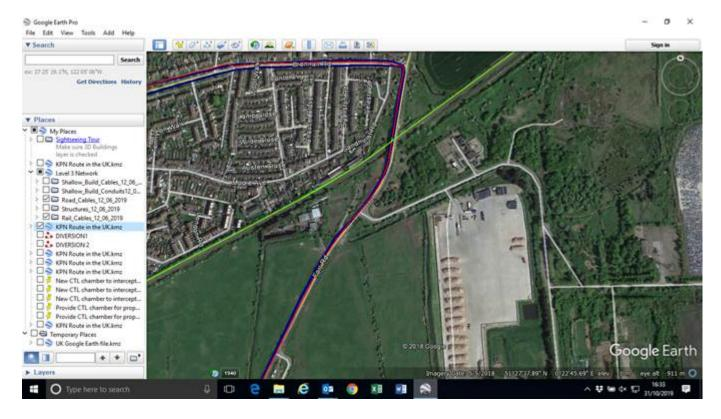
Sent: 31 October 2019 16:47

To: contact

Subject: Consultation on Project Changes

Good afternoon,

With the new Zone Plan, there is one specific area where there may be a slight conflict between KPN and CenturyLink assets. This falls within Zone H and the extract below covers the SU's assets running in Fort Road;



I am sure that this will only require observation of works adjacent to the assets, rather than diversions, but though it best to flag at this stage. As you will probably be aware there are ongoing works in Fort Road at the present time.

Please let me know if you have any questions, or require further information.

Best regards,

Richard Underwood Project Manager

Instalcom Limited Borehamwood Ind Park Rowley Lane Borehamwood WD6 5PZ

Office: +44 (0)208 731 4600 Fax: +44 (0)208 731 4601 Mobile: +44 (0)7717 546 157 Web: http://www.instalcom.co.uk











Save a tree...please don't print this e-mail unless you really need to

The information contained in this communication from the sender is confidential. It is intended solely for use by the recipient and others authorised to receive it. If you are not the recipient, you are hereby notified that any disclosure, copying, distribution or taking action in relation of the contents of this information is strictly prohibited and may be unlawful.

From: Katie Miller < Katie. Miller@kentdowns.org.uk>

Sent: 14 October 2019 15:51

To: contact

Subject: Consultation on Project Changes

Thank you for consulting the Kent Downs AONB Unit on the above.

I can advise that the AONB Unit has no comments to make on the proposed changes.

Kind regards

Katie Miller

Planning Manager

Kent Downs Area of Outstanding Natural Beauty Unit West Barn, Penstock Hall Farm, Canterbury Road, East Brabourne, Ashford, Kent, TN25 5LL

Katie.miller@kentdowns.org.uk http://www.kentdowns.org.uk Tel: 01303 815170 | Fax: 01303 815179

Please note I work part-time, usually Monday to Wednesday









Enhancing landscapes and life in the Kent Downs



T +44(0)191 376 2791 www.gov.uk/mmo

Marine Licensing Lancaster House Hampshire Court Newcastle upon Tyne NE4 7YH

Our reference: DCO/2018/00015

Mr Andrew Troup Statera Energy Limited

By email only 08 November 2019

Dear Mr Troup,

Thurrock Flexible Energy Plant Consultation: Proposed Flexible Energy Generation Plant in Thurrock: Project Changes Report Section 48 Planning Act 2008

Thank-you for your letter dated 9 October 2019, requesting a consultation response from the Marine Management Organisation (MMO) of "Thurrock Power Limited's" Project hanges Report (PCR) under Section 48 of the Planning Act 2008 (the 2008 Act).

Thurrock Power (TP) proposes to develop a flexible generation plant (the Project) on land north of Tilbury Substation in Thurrock. The flexible generation plant will provide up to 600 megawatts (MW) of electrical generation capacity on a fast response basis when called by the National Grid, together with up to 150 MW of battery storage capacity. The proposed development is a Nationally Significant Infrastructure Project (NSIP) for which TP will submit an application to the Planning Inspectorate (PINS) for development consent.

The MMO's role in Nationally Significant Infrastructure Projects

The MMO was vested under the Marine and Coastal Access Act, 2009 (the 2009 Act) to make a contribution to sustainable development in the marine area and to promote clean, healthy, safe, productive and biologically diverse oceans and seas.

The responsibilities of the MMO include the licensing of construction works, deposits and removals in English inshore and offshore waters and Northern Ireland offshore waters by way of a marine licence¹. Inshore waters include any area which is submerged at mean high water spring (MHWS) tide. They also include the waters of every estuary, river or channel where the

¹ Under Part 4 of the 2009 Act







tide flows at MHWS tide. Waters in areas which are closed permanently or intermittently by a lock or other artificial means against the regular action of the tide are included, where seawater flows into or out from the area.

In the case of NSIPs, the 2008 Act enables Development Consent Orders (DCO) for projects which affect the marine environment to include provisions which deem marine licences².

As a statutory consultee under the 2008 Act, the MMO advises developers during preapplication on those aspects of a project that may have an impact on the marine area or those who use it. In addition to considering the impacts of any construction, deposit or removal within the marine area, this includes assessing any risks to human health, other legitimate uses of the sea and any potential impacts on the marine environment from terrestrial works.

Where a marine licence is deemed within a DCO, the MMO is the delivery body responsible for post-consent monitoring, variation, enforcement and revocation of provisions relating to the marine environment. As such, the MMO has a keen interest in ensuring that provisions drafted in a deemed marine licence (DML) enable the MMO to fulfil these obligations.

Further information on licensable activities can be found on the MMO's website³. Further information on the interaction between the PINs and the MMO can be found in our joint advice note⁴.

MMO comments

The MMO has reviewed the consultation documents received on 09 October 2019 in consultation with our scientific advisors at Centre for Environment, Fisheries and Aquaculture Science (Cefas). Please find the MMO's comments provided below:

1. Observations

- 1.1. In general, the PCR does not provide a sufficient or comprehensive review of potential impacts of the Project. Therefore the MMO can only provide limited observations/comments at this time.
- 1.2. The MMO note the PCR proposes a permanent causeway into the river Thames. This would require assessment and monitoring to take place both before and after construction to ensure that there are no significant impacts to the marine environment. The MMO advise ongoing dialogue with ourselves, Natural England (NE), and the Environment Agency (EA) to ensure the correct assessment have been done using the best available evidence and methods.

-

² Section 149A of the 2008 Act

³ https://www.gov.uk/planning-development/marine-licences

⁴ http://infrastructure.planningportal.gov.uk/wp-content/uploads/2013/04/Advice-note-11-v2.pdf

- 1.3. Given the nature of the Project, it is likely that there will be uncertainties in impact predictions, and it is likely that monitoring of the foreshore topography/bathymetry will be appropriate. Mitigation is not discussed in the documents supplied, although paragraph 3.9 indicates the concept design of the causeway was developed to minimise scouring. This level of detail is expected at this stage, however the MMO would anticipate future mitigation measures to be informed by the outcomes of impact assessment/sample analysis.
- 1.4. Whilst the design for the causeway remains conceptual the MMO advise that consideration be given to using a piled jetty structure rather than a solid causeway. This is in order to reduce disruption to hydrology at the site which may lead to morphological changes. Further design iterations could be informed by modelling so as to best assess any impacts pre-construction.
- 1.5. As a methodology for impact assessments was not included within the documents for review further scoping may be required. Further, cumulative and inter-related impacts were not discussed. The MMO hope to see consideration of this in future a further scoping may be appropriate to determine this.
- 1.6. As the effects on coastal processes have not been properly considered in this document the MMO would hope to see an impact assessment in the Environmental Statement (ES) including but not limited to bathymetric surveys and monitoring, particularly across the foreshore area.

2. Recommendations:

- 2.1. The PCR provided only basic information regarding the causeway design and the causeway plan location sketch. Further detail should be provided, including:
 - Design details (including structure dimensions, exact location and whether the structure will have a piled or solid foundation);
 - Details of any dredging (including coordinates of the proposed dredge area, further expected side slope angles, expected depth of dredging below existing seabed level, and whether any maintenance dredging will be required);
 - Construction methodology (including plant that would be used to construct the causeway);
 - Further description of how the seabed would be 'prepared' for barge grounding, including detail of dredging methods and operations;
 - Expected size and draft of the barges and description of berthing operations.
- 2.2. The PCR has no methods for identifying and assessing the impacts of the permanent causeway. Based on the relatively brief description of the proposed works provided, impacts to consider include, but are not limited to:
 - Scour and/or accretion around the structure and any material placed as bed preparation in the vessel birthing area;
 - Morphological impacts on the bank up and downstream of the causeway and dredging area, including change to bed morphology due to dredging activities and vessel movements (wake generation and propeller wash);

- The generation of sediment plumes and subsequent sedimentation on the surrounding river geomorphology (both near field and far field) due to capital and maintenance dredging activities, vessel movement and causeway construction activities.
- The loss of habitat under the footprint of the structure and scour protection.
- 2.3. Whilst limited mitigation was proposed in the PCR, the MMO suggest the TP consider that jetty operations could be designed to minimise topographic impacts. This could be done by imposing a minimum water level at which vessels will move around the causeway area to minimise propeller wash effect, or imposing a speed limit to reduce vessel wakes.
- 2.4. The PCR did not discuss cumulative and inter-related impacts of the Project. The MMO suggest an assessment of the individual project components and their capacity for cumulative effects upon hydrodynamics and geomorphology as a result of dredging, construction and operation activities.
 In addition to point 2.3, cumulative impacts between the project and third-party projects should consider any local Shoreline Management Plans, as well as any nearby foreshore structures and projects. An area of influence should be determined based on the assessment of potential project effects and its extent justified within the context of the local littoral cell. Cumulative assessment should consider interaction of predicted effects with third party projects within this zone.
- 2.5. In addition to point 1.3, the ES should include a full description of expected scour, accretion and morphological effects likely to be caused by the causeway. Design changes implemented to reduce potential effects are welcomed and can be presented within the ES as "embedded mitigation" matters.
- 2.6. The curved design of the causeway will create a semi-enclosed area, within which hydrodynamic energy levels are likely to be reduced. Conversely, flows may accelerate around the end and outer edge of the jetty. This could have subsequent effects by way of erosion and accretion which should be appropriately assessed through prediction of impacts of hydrodynamics. The output of these assessments would then inform predictions of scour and of impacts to geomorphology (using appropriate predictive methodologies and/or modelling).
- 2.7. Limited detail has been provided regarding dredge operations and further information is required for the MMO to be able to comment in detail. The PCR suggests sediment samples are currently undergoing analysis. Any analysis must be carried out by an MMO validated laboratory. The sample analysis results will be required on an MMO results template to support a DML for dredge and disposal activities. With regard to the dredging activities the further information required will include, but is not limited to:
 - Dredge methodology (location, depth, volume);
 - Type of material (sample analysis/capital or maintenance);
 - Dredge history of the area;
 - Disposal methodology/site assessment;

- KLM file or Shapefile (to assess the exact location of the dredge)
- 2.9 Paragraph 3.10 of the PCR highlights "it is possible that new saltmarsh will be created in the lee of causeway offsetting [saltmarsh habitat] loss. This will be considered in the full Environmental Statement (ES)". This indicates that TP acknowledge this as a potential effect, and the manner in which this will be considered in the ES should be explicitly described. The MMO also recommend early engagement with Natural England would be beneficial.
- 2.10 The MMO is not aware of the date of the bathymetric data, however up to date bathymetric and intertidal topographic information of the project area should be provided as a baseline prior to project start. This may also be used as an input for any predictive modelling undertaken within the impact assessment. Geotechnical information of the underlying sediments would be useful for morphological effect assessments and the uncertainties that arise due to the lack of this data should be discussed and justified within the assessment.
- 2.11 Further data from third-party sources should be sought where possible, complemented by baseline studies to undertake required assessments. For example Tidal level data is available from the Flood Information service https://flood-warning-information.service.gov.uk/river-and-sea-levels and https://flood-warning-information.service.gov.uk/river-and-sea-levels and https://www.ntslf.org/. Tidal current speed should also be sought or predicted if observational data are not readily available. Existing models of the area may contain relevant data. EA Light Detection and Ranging (LiDaR) records provide relevant coverage of intertidal topography.

The items highlighted in this letter should be considered in the initial scope of the EIA, however please note that this letter is not a definitive list of all ES/EIA requirements and other subsequent work may prove necessary. The MMO reserves the right to make further comments on the Project throughout the pre-application process and may modify its present advice or opinion in view of any additional information that may subsequently come to our attention.

Your feedback

We are committed to providing excellent customer service and continually improving our standards and we would be delighted to know what you thought of the service you have received from us. Please help us by taking a few minutes to complete the following short survey (https://www.surveymonkey.com/r/MMOMLcustomer).

If you require any further information please do not hesitate to contact me using the details provided below.

Yours sincerely,

Lindsey Mullan
Marine Licencing Case Officer
lindsey.mullan@marinemanagement.org.uk
+44 (0)208 720 1517

Decision Notice

MC/18/3083



Serving You

Mr Andrew Troup Thurrock Power Limited 1st Floor 145 Kensington Church Street London W8 7LP

Applicant Name: Mr Andrew Troup

Planning Service
Physical & Cultural Regeneration
Regeneration, Culture, Environment &
Transformation
Gun Wharf
Dock Road
Chatham
Kent
ME4 4TR
01634 331700
01634 331195
Planning.representations@medway.gov.uk

Town and Country Planning Act 1990

Location: Land North Of Tilbury Substation In Thurrock.

Proposal: Consultation under Section 42 of the Planning Act 2008 to construct, operate

and decommission a flexible generation power plant

I refer to your letter of consultation regarding the above and would inform you that the Council **RAISES NO OBJECTION** to it.

David Harris

Head of Planning

Date of Notice 8 November 2018

TOWN & COUNTRY PLANNING (APPEALS) (WRITTEN REPRESENTATIONS) (ENGLAND) (AMENDMENT) (REGULATIONS 2013)

TOWN AND COUNTRY PLANNING ACT 1990

Appeals to the Secretary of State

- If you are aggrieved by the decision of your Local Planning Authority to refuse permission for the proposed development or to grant it subject to conditions, then you can appeal to the Secretary of State under section 78 of the Town and Country Planning Act 1990.
- If you want to appeal against your Local Planning Authority's decision then you
 must do so within 12 weeks from the date of this notice for appeals being
 decided under the <u>Commercial Appeals Service</u> and 6 months from the date of
 this notice for all other minor and major applications.
 - However, if an enforcement notice has been served for the same or very similar development within the previous 2 years, the time limit is:
 - 28 days from the date of the LPA decision if the enforcement notice was served before the decision was made yet not longer than 2 years before the application was made.
 - 28 days from the date the enforcement notice was served if served on or after the date the decision was made (unless this extends the appeal period beyond 6 months).
 - Appeals must be made using a form which you can obtain from the Planning Inspectorate by contacting Customer Support Team on 0303 444 50 00 or to submit electronically via the Planning Portal at

https://www.planningportal.co.uk/info/200207/appeals/110/making an appeal

Commercial Appeals Service

• This type of appeal proceeds by way of written representations, known as the "Commercial Appeals Service". Third parties will not have the opportunity to make further representations to the Planning Inspectorate on these.

All other Minor and Major Applications

- The Secretary of State can allow a longer period for giving notice of an appeal, but he will not normally be prepared to use this power unless there are special circumstances which excuse the delay in giving notice of appeal.
- The Secretary of State need not consider an appeal if it seems to him that the Local Planning Authority could not have granted planning permission for the

proposed development or could not have granted it without the conditions they imposed, having regard to the statutory requirements, to the provisions of any development order and to any directions given under a development order.

 In practice, the Secretary of State does not refuse to consider appeals solely because the Local Planning Authority based on their decision on a direction given by him.

Purchase Notes

- If either the Local Planning Authority or the Secretary of State refuses permission
 to development land or grants it subject to conditions, the owner may claim that
 he can neither put the land to a reasonably beneficial use in its existing state nor
 render the land capable of a reasonably beneficial use by the carrying out of any
 development which has been or would be permitted.
- In these circumstances, the owner may serve a purchase notice on the Council (District Council, London Borough Council or Common Council of the City of London) in whose area the land is situated. This notice will require the Council to purchase his interest in the land in accordance with the provisions of Part VI of the Town and Country Planning Act 1990.



Andrew Troup Thurrock Power Limited 1ST Floor 145 Kensington Church Street London W8 7LP

Our reference: DIO 10046721

Defence Infrastructure Organisation

Safeguarding Department
Statutory & Offshore
Defence Infrastructure Organisation
Kingston Road
Sutton Coldfield
West Midlands
B75 7RL

Tel: 07970 171174

E-mail: DIO-safeguarding-statutory@mod.gov.uk

www.mod.uk/DIO

07 November 2019

Dear Andrew,

MOD Safeguarding

Proposal: Flexible Generation Plant in Thurrock

Location: Land to North Of Tilbury Station, Walton Common, Thurrock

Boundary outline 567922 177501 **Grid Ref**: 566573 175399

565386 176639 566325 176811 566236 177446

Thank you for consulting the Ministry of Defence (MOD) on the above proposed development which was received by this office on 14/10/2019.

After reviewing the documents, I can confirm the MOD has no safeguarding concerns with regards to this proposal.

I trust this is clear however should you have any questions please do not hesitate to contact me.

Yours sincerely

Mrs Kalie Jagpal Assistant Safeguarding Manager

From: Jefferies, Spencer < Spencer.Jefferies@nationalgrid.com>

Sent: 11 November 2019 21:57

To: contact

Subject: Consultation on project changes - National Grid response

Good evening,

National Grid have previously responded to your consultations. We welcome the increased detail submitted with this consultation

We will continue to work with Thurrock Power during further consultations and the DCO process.

Please keep me on the distribution list for future deadlines. Myself and Andrew will continue to liaise with each other on aspects of the DCO in the coming months.

Kind regards

Spencer Jefferies BSc AssocRTPI

Town Planner Land and Acquisitions, Land and Property nationalgrid

+44 (0)7812 651481 spencer.jefferies@nationalgrid.com

National Grid House, (Floor C2), Warwick Technology Park, Gallows Hill, Warwick, CV34 6DA nationalgrid.com | Twitter | LinkedIn

In order to deal with your query/request, we may need to collect your personal data. For more information on National Grid's privacy policy in respect of your personal data, please see the attached link https://www.nationalgrid.com/group/privacy-policy

Please consider the environment before printing this email.

Advance notice of holiday:

This e-mail, and any attachments are strictly confidential and intended for the addressee(s) only. The content may also contain legal, professional or other privileged information. If you are not the intended recipient, please notify the sender immediately and then delete the e-mail and any attachments. You should not disclose, copy or take any action in reliance on this transmission.

You may report the matter by contacting us via our <u>UK Contacts Page</u> or our <u>US Contacts Page</u> (accessed by clicking on the appropriate link)

Please ensure you have adequate virus protection before you open or detach any documents from this transmission. National Grid plc and its affiliates do not accept any liability for viruses. An e-mail reply to this address may be subject to monitoring for operational reasons or lawful business practices.

For the registered information on the UK operating companies within the National Grid group please use the attached link: https://www.nationalgrid.com/group/about-us/corporate-registrations

NATS Safeguarding < NATSSafeguarding@nats.co.uk > From:

05 November 2019 15:07 Sent:

To: contact

Cc: **NATS Safeguarding**

Thurrock Flexible Generation Plant - Consultation on Project Changes (SG26698) **Subject:**

Dear Sir/Madam

The proposed development has been examined from a technical safeguarding aspect and does not conflict with our safeguarding criteria. Accordingly, NATS (En Route) Public Limited Company ("NERL") has no safeguarding objection to the proposal.

However, please be aware that this response applies specifically to the above consultation and only reflects the position of NATS (that is responsible for the management of en route air traffic) based on the information supplied at the time of this application. This letter does not provide any indication of the position of any other party, whether they be an airport, airspace user or otherwise. It remains your responsibility to ensure that all the appropriate consultees are properly consulted.

If any changes are proposed to the information supplied to NATS in regard to this application which become the basis of a revised, amended or further application for approval, then as a statutory consultee NERL requires that it be further consulted on any such changes prior to any planning permission or any consent being granted.

Yours faithfully



NATS Safeguarding

E: natssafeguarding@nats.co.uk

4000 Parkway, Whiteley, Fareham, Hants PO15 7FL www.nats.co.uk









If you are not the intended recipient, please notify our Help Desk at Email Information. Solutions@nats.co.uk immediately. You should not copy or use this email or attachment(s) for any purpose nor disclose their contents to any other person.

NATS computer systems may be monitored and communications carried on them recorded, to secure the effective operation of the system.

Please note that neither NATS nor the sender accepts any responsibility for viruses or any losses caused as a result of viruses and it is your responsibility to scan or otherwise check this email and any attachments.

NATS means NATS (En Route) plc (company number: 4129273), NATS (Services) Ltd (company number 4129270), NATSNAV Ltd (company number: 4164590) or NATS Ltd (company number 3155567) or NATS Holdings Ltd (company number 4138218). All companies are registered in England and their registered office is at 4000 Parkway, Whiteley, Fareham, Hampshire, PO15 7FL.



1 Eversholt Street

London, NW1 2DN

E: Nicholas.Donoghue@Networkrail.co.uk

T: 07740 224772

11th November 2019

Thurrock Power Limited (a Statera Energy Group Company) – Proposed Flexible Generation Plant in Thurrock under Section 42 of the Planning Act 2008

Dear Sir / Madam

I write in respect of the above consultation under Section 42 and Section 44 of the Planning Act 2008 associated to Thurrock Power Limited (a Statera Energy Group Company) proposal. Having considered the details of the project changes consultation I can confirm that Network Rail wishes to make the following comments.

Network Rail is a statutory undertaker responsible for maintaining and operating the railway infrastructure and associated estate. It owns, operates, maintains and develops the main rail network. Network Rail aims to protect and enhance the railway infrastructure therefore any proposed development which is in close proximity to the railway line or could potentially affect Network Rail's specific land interests, will need to be carefully considered.

Impact on Network Rail Infrastructure

As mentioned in our original response dated 13th November 2018, Network Rail had initially two areas of concerns (the site access and the proposed underground pipe adjacent to the railway). The amendments to the DCO have addressed the site access concerns, as the primary access route will now be via Fort Road bridge and not via the level crossing on Station Road.

The original proposal also contained plans to transport abnormal loads across the railway which was also of concern to Network Rail. The amendments now state that abnormal loads will be transported via boat thus removing the need to cross the railway.

However, it appears that the exact details/position regarding the permanent access road, gas pipeline route, and construction laydown in Zone C are still unknown. As a result, we cannot fully assess the impact and are therefore unable to provide full comments at this stage. Depending on the impact on Network Rail's infrastructure, an Asset Protection Agreement may be required to be signed (depending on the receipt of full information as referred to above) before proceeding with any design or construction work alongside, above or below Network Rail's Infrastructure. Prior to any development/construction or alterations to the site by Thurrock Power Limited, further site-specific safety requirements, engineering technical approval and detailed conditions will need to be sought from Network Rail's Anglia Asset Protection team (AssetProtectionAnglia@networkrail.co.uk). The process for obtaining approval is outlined on Network Rail's web page https://www.networkrail.co.uk/running-the-railway/looking-after-the-railway/asset-protection-and-optimisation/.

Network Rail have standard protective provisions which will need to be included in the DCO as a minimum. Thurrock Power Limited should therefore contact Janie Thorn, email: Janie.Thorn@networkrail.co.uk to request a copy of these and to discuss any other agreements that will need to be entered into with Network Rail.

A number of legal and commercial agreements may need to be entered into, for example, asset protection agreements, method statements, connection agreements, property agreements and all other relevant legal and commercial agreements. This list is not exhaustive and will need to be reviewed once more details of the scheme are discussed between the parties. It should be acknowledged that any easement required in relation to the proposed bridge widening over the railway will need to go through Network Rail's clearance process and other rail industry processes.

Thurrock Power Limited should be aware that they may be responsible for charges/costs associated to Network Rail's pre-application engagement in relation to the proposed Interconnector project.

Thank you again for providing Network Rail with the opportunity to comment on this DCO consultation. I trust that the comments above are clear, but if you require any further information or have any queries do not hesitate to contact me.

Yours sincerely,

Nick Donoghue

Town Planning Technician

From: Helena Payne <Helena.Payne@pla.co.uk>

Sent: 08 November 2019 14:19

To: contact

Cc: James Trimmer; Lucy Owen

Subject: FW: Thurrock Power Limited - Proposed Flexible Generation Plant DCO - project

changes (PLA Response)

FAO: Andrew Troup

Dear Andrew

A minor correction to the PLA response, please accept my apologies. The below now includes the correction and should replace my previous e-mail response to you.

Helena

From: Helena Payne

Sent: 08 November 2019 14:08

To: 'contact@thurrockpower.co.uk' <contact@thurrockpower.co.uk>

Cc: James Trimmer <james.trimmer@pla.co.uk>; Lucy Owen <lucy.owen@pla.co.uk>

Subject: Thurrock Power Limited - Proposed Flexible Generation Plant DCO - project changes (PLA Response)

FAO: Andrew Troup

Dear Andrew

Thank you for consulting the Port of London Authority (PLA) on the proposed Thurrock Flexible Generation Plant. The PLA's response relates to the project changes, which have been introduced subsequent of the original PEIR in October 2018. The main changes to the project include (amongst other things):

- Change to the redline boundary to include the River Thames;
- A new permanent causeway into the River Thames is proposed to be constructed and used during construction for the delivery of very large loads by water.

The order limits (as shown on the submitted DCO boundary drawing) now includes a section of the River Thames to enable the construction of a causeway. This causeway will extend into the Thames, which will enable deliveries to be made by water. Impacts on the river, both from a conservancy, marine ecology and navigational point of view, must now be considered.

The PLA has previously made representation on the Scoping for the Environmental Statement, which will accompany the application for a Development Consent Order (DCO) for the proposed scheme. However, it appears that the submission does not include an amended ES, which would be expected to take into consideration the environmental impacts of the proposed changes (including the proposed causeway). It is assumed an amended EIA Scoping report will be submitted and that the PLA will have opportunity to review it ahead of formal submission? Until the amended ES has been made available to the PLA, and notwithstanding the detail contained within the Project Changes Report (October 2019), it has not been possible to consider, in detail, the acceptability of the proposed changes.

However, on review of the accompanying documents to your letter (amended drawings and Project Changes Report) of the 9th October 2019, it is pleasing to see that the proposed amendments include for the use of the River to

transport large loads. The PLA fully supports use of the River in this regard, which will have a positive impact on both the economic and environmental wellbeing of the Thames (for example reduction of CO2 and resultant reduction of lorry movements). Details of how the causeway will operate have been provided within the Project Changes Report, this includes (amongst other matters):

- Installation of a gate within the flood defence to allow access through;
- Barges will arrive at high-tide and will position itself above the required beaching position. As the tidal level falls, the barge will settle onto the prepared area of the river foreshore;
- A mobile crane will travel down the causeway to assist deployment of the barge ramp;
- Access to the causeway will be via a temporary haul road;
- The barge will wait for raising tides before leaving the site
- Up to 60 barge deliveries are expected in total. These deliveries are likely to be at intervals of three days or more during the construction programme.

From an environment perspective, and following on from previous pre-application engagement, it will be necessary for the Applicant to provide further information relating to the improvements of ground stability. If there is a need for these works ahead of constructing the causeway, measures to stabilise the ground must be provided. This information has not been submitted in support of the proposed changes. In addition, an assessment must also be undertaken by the environmental specialists into the impact of the works and mitigation measures that would need to be provided. This assessment should take into account the proximity of the works to priority habitats, protected sites and species. Again, this information should be provided within an amended ES.

Paragraph 3.9 of the submitted Project Changes Report mentions developing the design to minimise significant scouring of the foreshore. This will need to be demonstrated within the ES, given the potential impact on the saltmarsh and mudflat. Reference has been made under 3.10 of the Report to saltmarshes and states that "some of the saltmarsh will be lost through the construction of the causeway. However, it is possible that new saltmarsh will be created in lee of causeway offsetting that loss. This will be considered in the full ES". Therefore, the PLA expects to see this reflected in amendments to the ES prior to formal submission. Coastal saltmarsh is a UK BAP Priority Habitat and an important habitat for migratory fish in the Thames. The PLA would expect any loss of this habitat as a result of works associated with this project to be compensated for. At the point of application, the PLA must be provided with details surrounding the design of the compensation area, with specific information regarding construction, species to be planted (which must be native species only) and the proposed maintenance routine to ensure habitat establishment and including any relevant litter management.

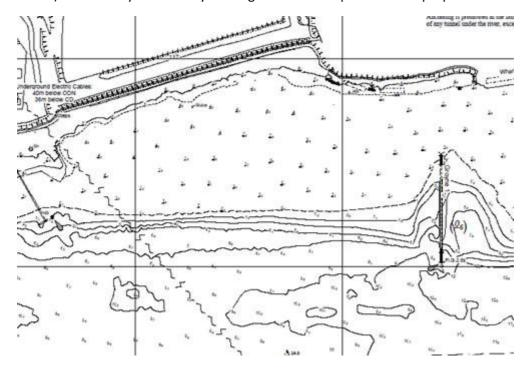
The detail provided regarding the operation of the causeway suggests that vehicles will be driven onto it. As such, the PLA would expect to see a pollution plan submitted, including mitigation for the potential of vehicles getting stuck on the causeway, should be provided with the DCO submission.

Any proposed removal of foreshore sediment could require a dredge licence. The potential for ongoing maintenance of dredged area should also be considered.

The concept design suggests that leaving the causeway in place permanently will provide an ecological habitat enhancement. More detail/information will be expected as to how the causeway provides a habitat enhancement and this should be provided within a revised ES. A WFD assessment will also need to be carried out.

The amended redline boundary, which includes an area of the Thames/riverbed, appears quite large compared to the causeway drawings the PLA has previously seen. Is there a reason for the area needing to be this size? The outline of the causeway also appears to be very close to the PLA Diver Shoal groyne number 1. The PLA expect to see some form of protection given to this during construction and mitigation/protection must be included within the ES. The PLA would expect to see any accidental damage made good at the cost of the applicant. It must be noted that whilst there are no immediate concerns with regards to the River and riverbed being included within the redline boundary, the PLA would resist any attempt to purchase this part of the riverbed.

As an additional observation, it is unclear from the submission whether the Applicant is aware of the location of a deep cable tunnel, which crosses the corner of the site? This is clearly shown on the available PLA charts (extract below). Is this likely to have any bearing on the development of the proposed causeway?



From a river navigational point of view, there are no immediate issues resulting from the proposed causeway, although further information regarding the general securing arrangement of vessels using the causeway will be needed. Consideration of the proximity to Tilbury and Tilbury 2 must also be addressed.

The proposed causeway would be a permanent structure, and the PLA will need to see details of what is being proposed for the structure long term. It appears that the use of the causeway will only be for a limited period and for a specific purpose with no real long-term benefit. How will its maintenance be managed in the long term? Would it be of benefit to consider the causeway as a temporary work with a removal and re-instatement clause contained within any agreement/consent? The PLA would be interested to understand what will happen with the causeway after the construction phase of the development, and after deliveries/loads have been carried out (on completion of the project). This information would be expected to be provided within the formal submission, and the PLA would welcome further engagement on these matters ahead of the submission of the DCO.

The Project Changes Report refers to 'mean high water'. Please be aware following an update of the PLA 's Act, it is proposed that we no longer refer to the mean highwater mark, but the highwater mark (HRO). You should be aware of these changes prior to any formal submission of the DCO application.

ı	trust	this	is of	t assis	tance	to you.
---	-------	------	-------	---------	-------	---------

Regards

Helena

Helena Payne

Senior Planning Officer

Follow us at @LondonPortAuth



This email and any files transmitted with it are confidential and intended solely for the use of the individual or entity to whom they are addressed. If you are not the intended recipient, you are hereby notified that any use or dissemination of this communication is strictly prohibited, and asked to notify us immediately (by return email), then delete this email and your reply. Email transmissions cannot be guaranteed to be secure or error-free and Port of London Authority (PLA) does not accept any liability for any errors or omissions in the contents of this message. Any views or opinions presented are those of the author and do not necessarily represent those of PLA.

VINCENT+GORBING

11 November 2019

By e-mail to contact@thurrockpower.co.uk

Andrew Troup
Thurrock Power
15th Floor 145 Kensington Church Street
London,
W8 7LP

Dear Mr Troup

Thurrock Power Limited
Proposed Flexible Generation Plant in Thurrock
Consultation on Project Changes

This is the response on behalf of our client, Port of Tilbury London Limited ("PoTLL"), to the consultation by Thurrock Power ("the promotor") on Project Changes in respect of the Proposed Flexible Generation Plant in Thurrock ("the Scheme").

The comments in this letter are made from the perspective of PoTLL's role as:-

- 1. the owner and operator of the Port of Tilbury; and
- 2. the owner of a planned new Port Terminal on the western part of the former Tilbury Power Station site (known as Tilbury2) which was the subject of an application for a Development Consent Order that was made on 20th February 2019 and which is presently under construction. Tilbury2 is therefore 'operational land' held by PoTLL in its role as a statutory undertaker. The first phase of Tilbury2 will be operational in April 2020.

The Scheme lies immediately adjoining the northern part of the Tilbury2 site, with a common boundary some 700m in length. The land within the Tilbury2 Order limits in this part of the Tilbury2 site is now being used in part for ecological mitigation and will remain undeveloped, and in part for the construction and aggregates terminal ("CMAT"). Works to create the ecological mitigation area have already been largely completed.

From your letter, it appears that the Order limits for the Scheme have now been changed and the changes include PoTLL land to allow for the primary construction of the Scheme.

Cont.....

Vincent and Gorbing Limited
Sterling Court, Norton Road, Stevenage, Hertfordshire SG1 2JY
Registered in England No. 1942616

T: +44 (0) 1438 316 331 E: architects@vincent-gorbing.co.uk vincent-gorbing.co.uk E: planners@vincent-gorbing.co.uk





Previous comments

PoTLL responded to the promotor's statutory consultation by letter dated 12 November 2018. In that response we noted that at that stage it did not appear as though any of PoTLL's land lay within the proposed Order limits for the Scheme. We further noted that should the promotor seek access across the Tilbury2 site, subject to commercial discussions, PoTLL would be prepared to license access for construction purposes. However, this would be contingent on the strict agreement that there would be no interruption of or interference with the operation of the Port at Tilbury2 or any construction works on that site that may be still on-going, and suitable protective provisions within the DCO being agreed.

Detailed comments were also made on the ecological implications of the Scheme proposals at that time.

General comments on proposed changes

PoTLL note that the proposed Order limits have been significantly altered since the statutory consultation.

We further note that at this stage, no updated development description or environmental information has been published which explains the nature of the changes or their potential environmental implications. Your letter of 9 October 2019 very broadly describes the reasons for the changes, describing them as 'design refinements that have led to improvements to the Scheme.'

PoTLL notes that a section 48 notice has been served in respect of this October 2019 consultation, indicating that this consultation is intended to be a statutory consultation pursuant to sections 42 to 49 of the Planning Act 2008. If this is the case, then it is considered by PoTLL that an unacceptable amount of information has been provided, in particular:

- the 'DCO boundary' and Zones Plan are at such a high scale that it is difficult to properly interpret the impact on PoTLL's land and operations; and
- no preliminary environmental information has been provided in respect of the Scheme inclusive of these changes, such that the likely significant environmental effects of the Scheme as so changed can be understood (pursuant to Regulation 12 of the Infrastructure Planning (Environmental Impact Assessment) Regulations 2017). The Changes Report provided as part of the consultation describes the changes and the baseline that they impact, but does not explain their environmental impact (for example the impact on navigation and shipping of constructing and operating a causeway adjacent to an operating port berth).

In the absence of any further detail, PoTLL must inevitably reserve judgement as to the acceptability of the Scheme both in terms of its environmental impacts and implications for



the Port's on-going operation, particularly but not exclusively at Tilbury2.

As such, further engagement with PoTLL in relation to environmental issues and the interaction of the effects of the Scheme with the operation and maintenance of Tilbury2 is required and PoTLL would encourage you to re-consider the adequacy of your consultation to date.

Comments on changes to the draft Order plans

Access arrangements

We note that the promotor now proposes that the Order limits include an access route through the Tilbury2 development.

As stated previously, subject to a commercial transaction, PoTLL do not object in principle to the use of this route on a temporary basis, albeit PoTLL does have concerns about how this use would interact with the efficient and safe operation of Tilbury2. PoTLL would need to know considerably more details to level of traffic, types of vehicles, frequency of use, hours of operation, etc. In particular PoTLL would need to ensure that the temporary use of the route through Tilbury2 caused no conflict with vehicle movements on the internal Tilbury2 road network associated with the RoRo terminal and CMAT. Moreover, the route crosses rail sidings that will route north-south close to the eastern boundary of the Tilbury2 site. The management of the interaction between rail movements and construction traffic associated with the Scheme will need careful consideration.

More broadly, PoTLL wishes to understand clearly the access strategy for the Scheme, both during construction and operation, and the impact on the local highway network including the new Tilbury2 link road (between Fort Road and Ferry Road) and the A1089 (in particular the roundabout adjoining the ASDA supermarket and Amazon E-fulfilment Centre).

Use of the river Thames

The Summary of Project Changes notes that a new permanent causeway into the river Thames will be constructed, with a haul road from the causeway to the construction site.

PoTLL has concerns about the proposed causeway and use of the river Thames in close proximity to the Tilbury2 jetty. PoTLL will need to be satisfied that whatever structure is constructed, any dredging that might be needed, together with its use by vessels within the river, does not interfere with the safe and efficient operation of vessels using Tilbury2. PoTLL is also concerned that there is likely to be interaction between environmental effects of the Scheme and of Tilbury2 in this area, particularly in relation to benthic ecology. Protective and other provisions relating to these aspects of PoTLL's statutory undertaking will need to be discussed with PoTLL and then included in the promoter's draft DCO for the Scheme.

Interaction with Tilbury2 Ecological Mitigation

PoTLL remains concerned as to the interaction of the Scheme with the adjoining Tilbury2



and in particular the Tilbury2 ecological mitigation area which is located in the north-east corner of the Tilbury2 site. Moreover, we note that a further extension of the Order limits in this area is proposed, noted in the Summary of Proposed Changes as being needed for 'carbon capture readiness'. The geographical proximity of this element of the Scheme to the Tilbury2 ecological mitigation area is such that clarity will be needed as to the potential impact during construction and operation of this facility at the time it is brought forward (recognising that carbon capture technology is not feasible at the present time).

I trust that the above will be taken into account in bringing the Scheme forward, in accordance with the promoter's legal obligations under section 49 of the Planning Act 2008.

Yours sincerely

MARTIN FRIEND
DIRECTOR
FOR VINCENT AND GORBING

Martin.friend@vincent-gorbing.co.uk

Cc Peter Ward – Port of Tilbury London Limited John Speakman – Port of Tilbury London Limited





Environmental Hazards and Emergencies Department Centre for Radiation, Chemical and Environmental Hazards (CRCE) Seaton House City Link London Road Nottingham NG2 4LA nsipconsultations@phe.gov.uk

www.gov.uk/phe

Your Ref: 52288

FREEPOST THURROCK POWER

5th November 2019

Dear Sir/Madam

Nationally Significant Infrastructure Project
Application for an Order Granting Development Consent for the proposed Thurrock
Flexible Generation Plant
Consultation on Project Changes

Thank you for your letter of 9th October 2019 notifying Public Health England (PHE) to the above National Significant Infrastructure Project (NSIP) consultation.

We note that there are a number of proposed changes including, alterations to the areas of impacted common land and replacement land area; changes and enhancements to wildlife habitat conservation area; refinement of the gas pipeline route; a reduction in the area needed for connection to the National Grid substation and changes to the construction access routes.

The proposed access route changes involve the development of a permanent causeway to the River Thames to allow for the receipt of abnormal loads by water and a temporary haul road (zone G) and temporary road access from the west (rather than the previous northern approach route) (zone H).

We note that we have replied to earlier consultations, as listed below, and this response should be read in conjunction with that earlier correspondence.

Request for Scoping Opinion 06 September 2018 Public Consultation: Section 42 28 November 2018

The additional information supplied does not change our previous responses above. We note that the change in the access road (zone H) potentially leads to development traffic being in closer proximity to a larger number of residential properties, although it is recognised that the development of the River access will remove some vehicular traffic. We would expect to see detailed impact

assessments included within the Environmental Statement for these proposed construction access routes.

Yours faithfully

On behalf of Public Health England nsipconsultations@phe.gov.uk

Please mark any correspondence for the attention of National Infrastructure Planning Administration.

From: Matthew.Trigg@rwe.com
Sent: 11 November 2019 11:29

To: contact

Subject: RWE Generation UK Plc - Thurrock Power Consultation on Project Changes

Attachments: 00206BB9E01F191107162808.pdf

Dear Sir/Madam,

RWE Generation UK Plc (RWE) writes in response to the current consultation on Thurrock Power Limited's proposed Flexible Generation Plant at Tilbury (the Development).

RWE owns Tilbury Power Station (the Site) which lies to the South of the proposed Development. The Change Plan that accompanies the consultation (Your ref: 10872-01338-09) shows that the Site is now included within the Development for the purposes of constructing a causeway on the River Thames, a temporary heavy haul road through the Site to the Development, a further access to the adopted highway and ecological mitigation.

RWE has been in discussion with the applicant regarding these proposals and in principle is supportive of the Development. However, RWE is retaining the option to develop energy proposals on its Site that may be effected by the Development (particularly the proposed heavy haul route (Zone G), the access route to public highway (Zone H) and the ecological mitigation land (Zone F4)). RWE is a holder of an electricity generation licence under Section 6 of the Electricity Act 1989 and a deemed statutory undertaker under the Planning Act 2018 and wishes to ensure that its land interests at the Site are suitably protected in any future DCO. It also wishes to ensure that a negotiated settlement is reached, in relation to the grant of property rights, to further ensure that RWE's future development proposals are not inhibited as a result of the Development.

In terms of minimizing the impact of the Development on RWE's land, in relation to the haul road identified on the Change Plan, RWE wishes the applicant to consider an alternative route from the proposed causeway running directly North (see attached plan). This route option will ensure that the haul road will remain peripheral to RWE's land ownership and minimises the possibility of any disruption to future development plans. RWE also wishes to be satisfied that any changes to the existing flood defence on its land are agreed with it. Regarding the ecological mitigation land (Zone F4), it is probable that this land will be required by RWE for its own development purposes and will not be available for use by the applicant.

If you have any gueries please do not hesitate to contact me.

Kind regards

Matthew Trigg
Development Planning Manager
RWE Generation UK plc
Electron
Windmill Hill Business Park
Whitehill Way
Swindon
SN5 6PB

tel: 01793 893184 mob: 07866 625588

This e-mail is provided for general information purposes only and does not constitute investment or transactional advice. For the avoidance of doubt the contents of this e-mail are subject to contract and will not constitute a legally binding contract.

The information contained in this e-mail is private and confidential. If you have received this message in error or you have come into possession of it and are not an addressee, you must not use, copy, disclose or take any action as a result of the information contained in or attached to it.

If you have received this e-mail in error, please notify postmaster@npower.com and delete it immediately and permanently remove it from your system.

None of the companies named below nor any other company in their respective groups on whose behalf this e-mail is sent accept any responsibility for losses or damage as a result of any viruses and it is your responsibility to check attachments (if any) for viruses.

This e-mail may be sent on behalf of a member of these RWE UK group companies: Innogy Business Services UK Limited, company number 6052966
Innogy Renewables UK Holdings Limited, company number 6451278
Innogy Renewables UK Limited, company number 2550622
Npower Group Limited, company number 8241182
Npower Limited, company number 3653277
RWE Generation UK plc, company number 3892782
RWE Technology UK Limited, company number 7056922

Registered Office: Windmill Hill Business Park, Whitehill Way, Swindon, Wiltshire SN5 6PB, Registered in England and Wales.

Civic Offices, New Road, Grays Essex, RM17 6SL

Development Management

Applicant: Stratera Energy Our Ref: 19/01838/SCO

E-Mail: dm@thurrock.gov.uk

Date: 13 January 2020

Dear Mr Troup

Planning Act 2008

Reference: 19/01838/SCO

Proposal: Further Consultation to a future Development Consent Order

[DCO/NSIP] - Two Gas Fired Electricity Generating Stations (GFEGS) at 299.99MW each and a Battery Storage Facility (BSF) at 150MW to be

known collectively as Thurrock Power Flexible Generation Plant

Location: Land to the north of the former Tilbury Power Station

Further to your letter and email dated 25 September 2019, your email dated 20 November 2019 and our recent telephone discussions I write to you regarding the above.

In light of the revised information the LPA has undertaken a further consultation process internally with the following internal consultees:

- Thurrock Council: Environmental Health;
- Thurrock Council: Flood Risk Advisor;
- Thurrock Council: Highways;
- Thurrock Council: Landscape and Ecology Advisor; and
- Thurrock Council: Public Health.

Consultation responses can be viewed via the website link below using the application reference provided:

https://www.thurrock.gov.uk/search-planning-records/planning-records-online

I trust that the above comments and enclosures are of assistance. The above information is given without prejudice to the LPA's future comments or position in relation to a formal submission pursuant to the 2008 Act.

Yours sincerely



Chris Purvis Major Applications Manager

From: Stephen Vanstone < Stephen. Vanstone@trinityhouse.co.uk>

Sent: 05 November 2019 10:56

To: contact

Cc: Trevor Harris; Russell Dunham

Subject: Flexible Generation Power Plant in Thurrock - Project Changes Consultation

Attachments: Scan_StephenV_051120191939_001.pdf

Good morning Andrew,

With reference to the attached, I note that the development area includes an area within the River Thames and a new marine facility. Therefore, Trinity House advise that any marine works below the high water mark should be fully assessed within a Marine Navigation Risk Assessment, provided as part of the Environmental Statement.

The Port of London Authority (PLA) should be consulted directly concerning the above, including any proposed risk mitigation measures relating to these marine works.

Kind regards,

Stephen Vanstone

Navigation Services Officer | Navigation Directorate | Trinity House stephen.vanstone@trinityhouse.co.uk | 0207 4816921 www.trinityhouse.co.uk



This communication, together with any files or attachments transmitted with it contains information that is confidential and may be subject to legal privilege and is intended solely for the use by the named recipient. If you are not the intended recipient you must not copy, distribute, publish or take any action in reliance on it. If you have received this communication in error, please notify the sender and securely delete it from your computer systems. Trinity House reserves the right to monitor all communications for lawful purposes. The contents of this email are protected under international copyright law. This email originated from the Corporation of Trinity House of Deptford Strond which is incorporated by Royal Charter in England and Wales. The Royal Charter number is RC 000622. The Registered office is Trinity House, Tower Hill, London, EC3N 4DH.

The Corporation of Trinity House, collect and process Personal Data for the Lawful Purpose of fulfilling our responsibilities as the appointed General Lighthouse Authority for our area of responsibility under Section 193 of the Merchant Shipping Act 1995 (as amended).

We understand that our employees, customers and other third parties are entitled to know that their personal data is processed lawfully, within their rights, not used for any purpose unintended by them, and will not accidentally fall into the hands of a third party.

Our policy covering our approach to Data Protection complies with UK law accordingly implemented, including that required by the EU General Data Protection Regulation (GDPR 2016), and can be accessed via our Privacy Notice and Legal Notice listed on our website (www.trinityhouse.co.uk)

https://www.trinityhouse.co.uk/legal-notices

From: > Plant Enquiries Team < PlantEnquiriesTeam@virginmedia.co.uk>

Sent: 17 October 2019 12:55

To: contact

Cc: Narayan, Vijay 02

Subject: RE: Development - Thurrock Power Station - Consultation Process 11 October to 11

November

Hi,

Would you please help us the correct postcode or grids to find the accurate details along with the map.

Alason Jennifer Nathan | Plant Enquiry Co-ordinator Virgin Media Services | Mayfair Business Park, Broad Lane, Bradford, BD4 8PW T 0870 888 3116 (Option 2) Plant.enquiries.team@virginmedia.co.uk

From: Clarke, Steven

Sent: 16 October 2019 10:52

To: >Plant Enquiries Team; Westcott, Ian; Browne, Mike

Cc: McCullagh, Stephen; 'Sharma, Gaurav 02'; Hudson, Ryan; >Core Wayleave; Inglis, Keith; Hammond, Jordan

Subject: Development - Thurrock Power Station - Consultation Process 11 October to 11 November

Dear all

Please find attached correspondence from Thurrock Power - in relation to development at the above.

Please note that any representations must be addressed to Freepost Thurrock Power or contact@thurrockpower.co.uk before 12th November 2019.

I am sending this to:

- 1. The Real Estate and Retail team (copying Steve McCullagh who can then, if required, assist with a "dots on map" exercise to identify whether we have any technical/corporate or retail properties within the area in question) and if so the relevant team member will then respond direct to the relevant enquirer/authority or their appointed agent.
- 2. The Plant Enquiries team (copying Ryan Hudson and Gaurav Sharma) to undertake their own investigations in respect of network infrastructure and, if appropriate, liaise directly with the relevant enquirer/authority/agent.
- 3. Wayleaves team in case they are affected.

Thanks

Steve

Steve Clarke | Senior Legal Counsel

Virgin Media Limited | Griffin House, 161 Hammersmith Road, London, W6 8BS

Mobile: 07970974585

Save Paper - Do you really need to print this e-mail?

Visit www.virginmedia.com for more information, and more fun.

This email and any attachments are or may be confidential and legally privileged and are sent solely for the attention of the addressee(s).

Virgin Media will never ask for account or financial information via email. If you are in receipt of a suspicious email, please report to www.virginmedia.com/netreport

If you have received this email in error, please delete it from your system: its use, disclosure or copying is unauthorised. Statements and opinions expressed in this email may not represent those of Virgin Media. Any representations or commitments in this email are subject to contract.

Registered office: Media House, Bartley Wood Business Park, Hook, Hampshire, RG27 9UP Registered in England and Wales with number 2591237

From: Sophie Dawkins <Sophie.Dawkins@wwutilities.co.uk>

Sent: 10 October 2019 15:24

To: contact

Subject: RE: Land to the north of Tilbury substation, Walton Common, Thurrock, RM18 8UL

Attachments: scanned-sophie.dawkins-20191010151648.pdf

Follow Up Flag: Follow up Flag Status: Flagged

Good afternoon,

Wales & West Utilities plans should now be obtained from LSBUD (https://www.linesearchbeforeudig.co.uk/).

If you are working on behalf of a utility company, local authority or contractor working on behalf of a local authority and would still like to continue receiving asset information directly from WWU's Plant Protection Team, an administration fee of £36.00 + VAT will now be applicable.

If you would like to proceed with your request, please let us know whether you will be paying by card or cheque and we will process your request.

Please note that your request will not be processed until we receive payment.

Kind Regards,

Sophie.

Sophie Dawkins

Administrative Assistant | Plant Protection Team Wales & West Utilities Ltd Wales & West House Spooner Close Coedkernew Newport

NP108FZ

Tel: 02920 278912

Email: Sophie.dawkins@wwutilities.co.uk

"Our privacy notice can be found on our website (http://www.wwutilities.co.uk/legal/) or a paper copy can be provided to you on your request. This sets out how we will collect and use information about you."

On 3rd December 2018, WWU's asset information became available on LinesearchbeforeUdig. (LSBUD). LSBUD is an online search facility that allows its users to obtain the asset information and safety advice for over 75 active members. Utility companies, Local Authorities and any Contractors working on behalf of a Local Authority, can obtain asset location details and associated safety information free of charge. WWU charges apply for those who are obtaining the information for the purposing of reselling. Please note; charges may apply from other asset owners.

From 1st October 2019, if you are working on behalf of a Utility company, Local Authority or Contractor working on behalf of a Local Authority and would still like to continue receiving asset information direct from WWU's Plant Protection Team, an administration fee of £36.00 + VAT will be applicable.

You can register for a LSBUD account by clicking on the following link and completing an application https://www.linesearchbeforeudig.co.uk/

This email transmission and any attachments to it are strictly confidential and are intended solely for the person or organisation to whom it is addressed. Its contents may contain legal professional or other privileged information. If you are not the intended recipient, please notify us immediately and delete it, without retaining it, copying it, disclosing its contents to anyone or acting upon it. You must ensure that you have appropriate virus protection before you open or detach any documents from this transmission. We accept no responsibility for viruses. We may monitor replies to emails for operational or lawful business reasons. The views or opinions expressed in this email are the author's own and may not, unless expressly stated to the contrary, reflect the views or opinions of Wales & West Utilities Limited, its affiliates or subsidiaries. Unless expressly stated to the contrary, neither Wales & West Utilities Limited, its affiliates or subsidiaries, their respective directors, officers or employees make any representation about, or accept any liability for, the accuracy or completeness of such views or opinions. Wales & West Utilities Limited Registered office: Wales & West House, Spooner Close, Celtic Springs, Coedkernew, NEWPORT NP10 8FZ Registered in England and Wales No 5046791

Appendix 8.4 (Part 5 of 5) All Consultation Responses 2019 – S47

11, The New College of Cotsham, Colhambury Road, Coham, Ganeserd. DAIZ 3BG 11/10/2019.

(less a reply ervelope) regarding the Thank you be all the papers Thurst revised plan.

primary construction access roule on the West is the best solution for all I welcome River delivery for lange Living and getting about in Essex. River Thames I have no further loads. I trust the new proposed From the Kert side of the comment to make.

Per Ratexion HARTLEY

639