7. Representative Viewpoint, Character, Photowireline and Photomontage Figures

- 7.1 Figures 3.4 to 3.29: Representative Viewpoints (Summer and Winter)
- 7.1.1 Viewpoint panorama images have been taken in summer and winter, where there is potential for a difference in the significance of impact. Therefore, not all viewpoints have corresponding winter views.





Approximate location of Development Zone Area A



Intentionally left blank










THURROCK POWER















THURROCK POWER


Viewpoint 5 - Date of photographs:12/09/2019 & 26/02/2019 Lens type: 50mm

Distance to Development Zone Area A: 0.91km

OS reference 566750, 178161


Thurrock Flexible Generation Plant Figure: 3.8






















THURROCK POWER

Viewpoint 10 - Date of photographs: 30/08/2018

Lens type: 50mm

Distance to Development Zone Area A: 0.68km

OS reference 567506, 177167

Thurrock Flexible Generation Plant Figure: 3.13





& 26/02/2019







