Figures 4.1 to 4.20: Thurrock Flexible Generation Plant Photowirelines 7.3





























Distance to site: 0.869km OS reference: 565739, 177493

Viewpoint height: 2.9m AOD

Horizontal field of view: Approx. 750 Viewing distance: 300mm @ A3

Thurrock FGP Facility (40m Stacks)

















Date of Photo: 12/09/2019

Distance to site: 0.869km OS reference: 565739, 177493 Direction to site: southeast Viewpoint height: 2.9m AOD Horizontal field of view: Approx. 750 Viewing distance: 300mm @ A3

Thurrock FGP Facility (40m Stacks)

Stacks in groups of 6 Lower 30m at 3.2mOD Viewpoint 6 Figure: 4.2c







































Date of Photo: 12/09/2019

Distance to site: 0.84km OS reference: 566911, 177559 Direction to site: southwest Viewpoint height: 3.5m AOD

Horizontal field of view: Approx. 750 Viewing distance: 300mm @ A3

Thurrock FGP Facility (40m Stacks)









Date of Photo: 12/09/2019 Lens Type: 50mm Distance to site: 0.84km OS reference: 566911, 177559 Direction to site: southwest Viewpoint height: 3.5m AOD Horizontal field of view: Approx. 75° Viewing distance: 300mm @ A3

Thurrock FGP Facility (40m Stacks)







THURROCK POWER Lens Type: 50mm Distance to site: 0.68km OS reference: 565431, 176817 Direction to site: southeast Viewpoint height: 2.85m AOD Horizontal field of view: Approx. 750 Viewing distance: 300mm @ A3

Thurrock FGP Facility (40m Stacks)












Date of Photo: 25/09/2018 THURROCK POWER Lens Type: 50mm









Date of Photo: 30/08/2018 Lens Type: 50mm Distance to site: 0.776km OS reference: 565335, 176364 Direction to site: east northeast Viewpoint height: 6.4m AOD Horizontal field of view: Approx. 75° Viewing distance: 300mm @ A3

Thurrock FGP Facility (40m Stacks)









Date of Photo: 30/08/2018 Lens Type: 50mm Distance to site: 0.776km OS reference: 565335, 176364 Direction to site: east northeast Viewpoint height: 6.4m AOD Horizontal field of view: Approx. 75° Viewing distance: 300mm @ A3

Thurrock FGP Facility (40m Stacks)

















Date of Photo: 04/09/2018 Lens Type: 50mm Distance to site: 1.093km
OS reference: 565278,175783

Direction to site: northeast Viewpoint height: 4.567m AOD Horizontal field of view: Approx. 75° Viewing distance: 300mm @ A3

Thurrock FGP Facility (40m Stacks)







THURROCK POWER Lens Type: 50mm Distance to site: 1.093km OS reference: 565278,175783 Direction to site: northeast Viewpoint height: 4.567m AOD Horizontal field of view: Approx. 75º Viewing distance: 300mm @ A3

Thurrock FGP Facility (40m Stacks)






























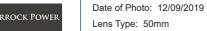













Distance to site: 1.093km OS reference: 566905, 175513 Direction to site: north northwest Viewpoint height: 8.8m AOD

Horizontal field of view: Approx. 75º Viewing distance: 300mm @ A3


Thurrock FGP Facility (40m Stacks)































THURROCK POWER

Date of Photo: 12/09/2019 Lens Type: 50mm Distance to site: 2.31km OS reference: 564842, 174534

Direction to site: northeast Viewpoint height: 3.5m AOD Horizontal field of view: Approx. 75° Viewing distance: 300mm @ A3

—— Thurrock FGP Facility (40m Stacks)







