Planning Act 2008
The Infrastructure Planning (Applications:
Prescribed Forms and Procedure) Regulations
2009

Regulations 5(2)(i)

Document Reference Number: 2.2

November 2020

**Author: Ardent Management Limited** 

#### Thurrock Flexible Generation Plant Order 2020

## Land Plans and Special Category Land Plans





# Planning Act 2008 Thurrock Flexible Generation Plant Order 2020

## Land Plans and Special Category Land Plans

#### Contents

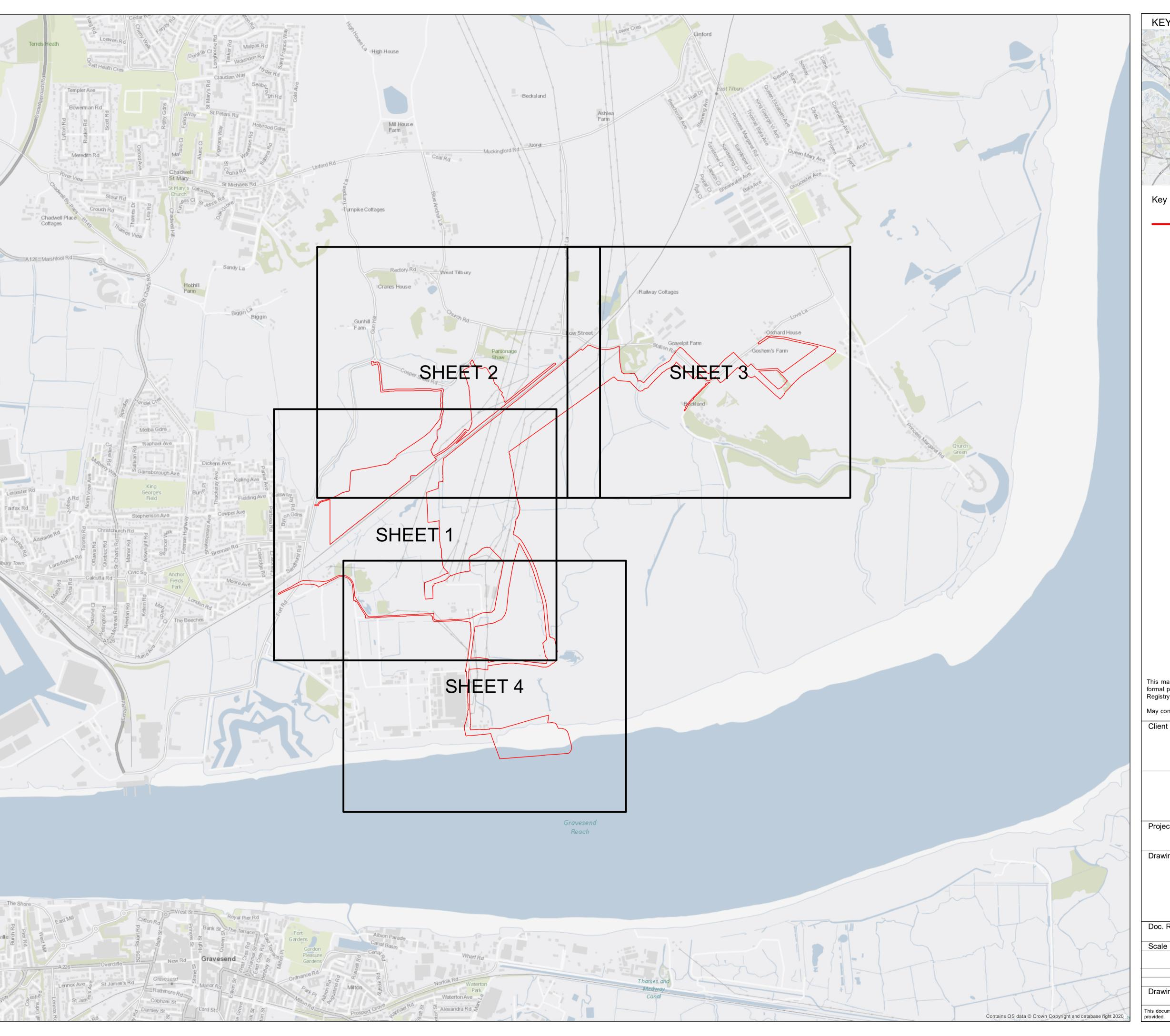
Key Plan

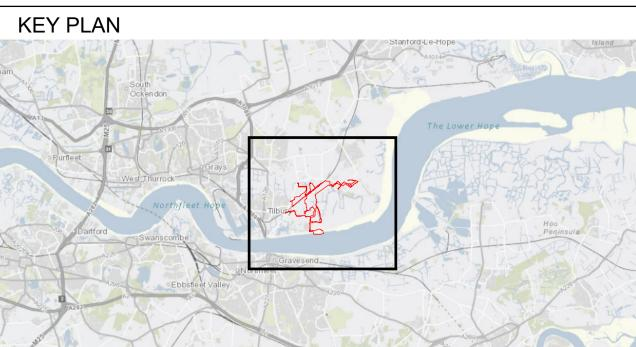
Land Plans - 1 - 4

Special Category Land Plans - 5-8










Limits of land to be acquired or used permanently or temporarily (the Order limits)

This material was last updated in 2020 and may not be copied distributed, sold or published without the formal permission of Land Registry. Only an official copy of a title plan or register obtained from the Land Registry may be used for legal or other official purposes.

May contain public sector information licensed under the Open Government Licence v3.0.



Thurrock Flexible Generation Plant

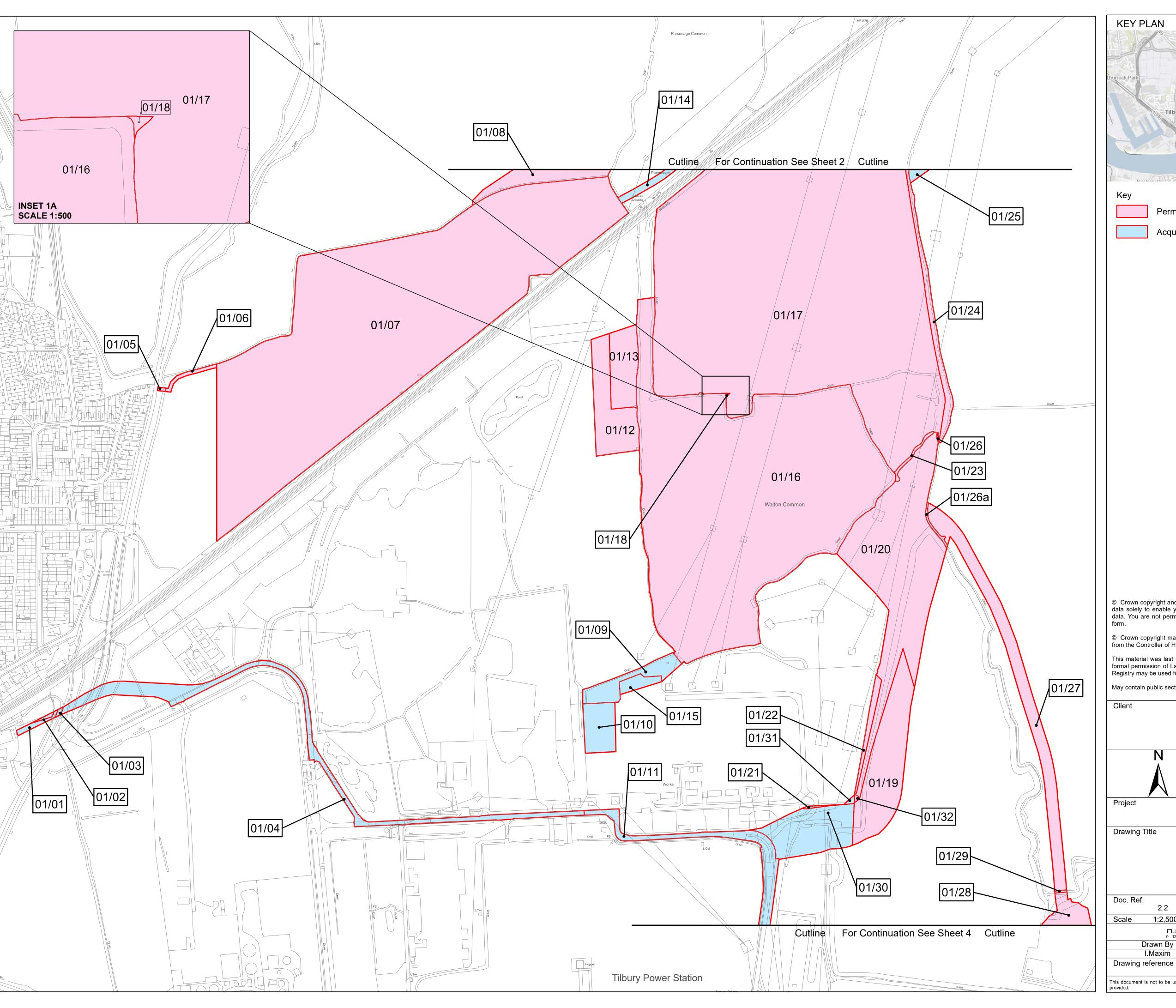
Drawing Title

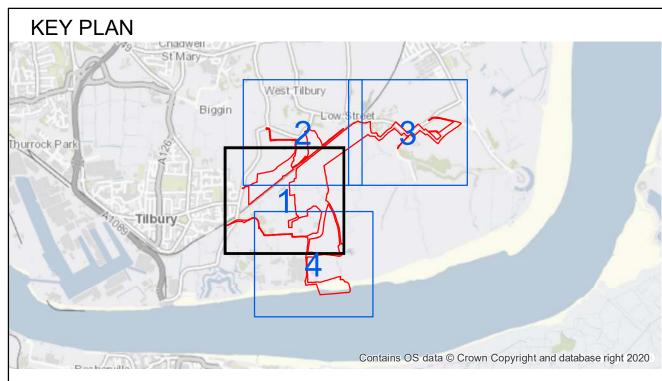
Key Plan Development Consent Order Boundary

	Doc. Ref.	APFP Ref.	Revision 001		
	2.2	5(2)(i)	Date 28/10/2020		
	Scale 1:10,000 @ A1	Spatial Reference System	British National Grid		
	0 50 100 200	300 400 500 600 700 800	Metres 900 1,000		
Ī	Drawn By	Checked By	Approved By		
- 1					

P.Gibbard I.Maxim Drawing reference

007\_ARDG\_STATERA\_THRCK\_DCO\_Key\_Plan This document is not to be used in whole or in part other than for the intended purpose and project for which it was prepared and provided.






Permanent Freehold Acquisition Acquisition of Permanent New Rights

© Crown copyright and database rights 2018 Ordnance Survey 100031673. You are permitted to use this data solely to enable you to respond to, or interact with, the the organisation that provided you with the data. You are not permitted to copy, sub-licence, distribute or sell any of this data to third parties in any form.

© Crown copyright material is reproduced with the permission of Land Registry under delegated authority from the Controller of HMSO.

This material was last updated in 2020 and may not be copied distributed, sold or published without the formal permission of Land Registry. Only an official copy of a title plan or register obtained from the Land Registry may be used for legal or other official purposes.

May contain public sector information licensed under the Open Government Licence v3.0.



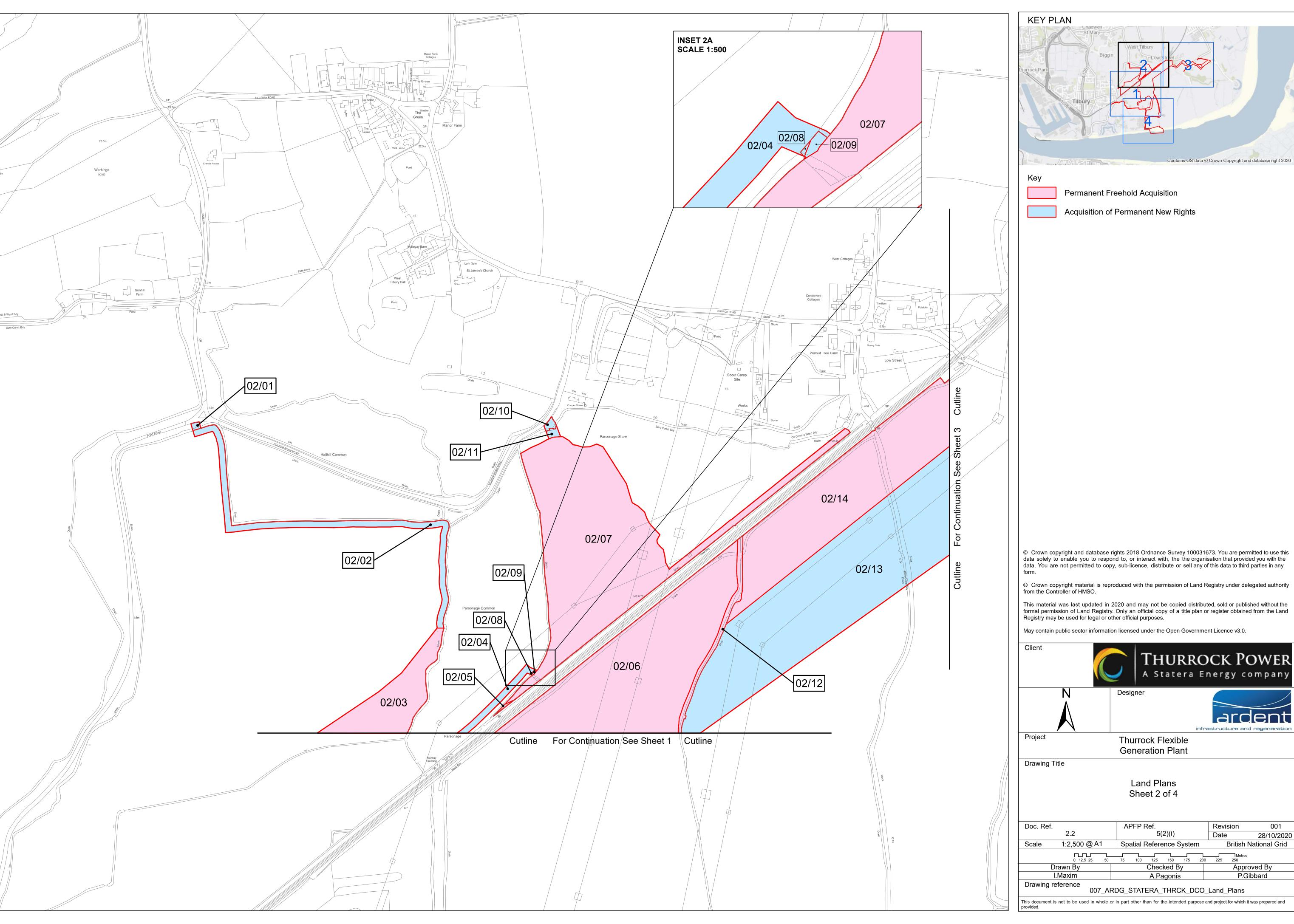
Thurrock Flexible **Generation Plant** 

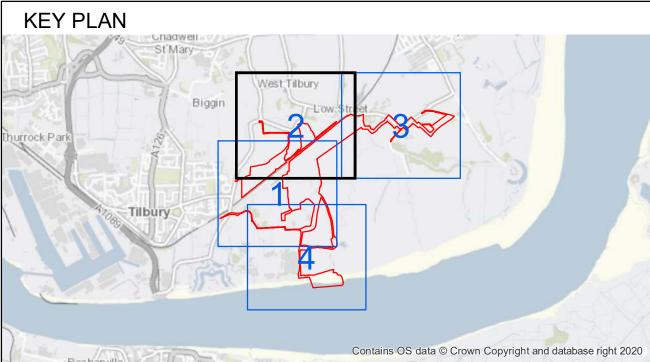
Land Plans Sheet 1 of 4

1	Г	rown Dy		Chaokad E	),,		Annroi	rod Dv
		0 12.5 25 50	75 100	125 150	175 200	225	Metres 250	
	Scale	1:2,500 @ A1	Spatial R	eference S	System	British National Grid		
		2.2		5(2)(i)		Date		28/10/2020
	Doc. Ref.		APFP R			Revis	ion	001

Checked By Approved By Drawn By I.Maxim A.Pagonis P.Gibbard

007\_ARDG\_STATERA\_THRCK\_DCO\_Land\_Plans This document is not to be used in whole or in part other than for the intended purpose and project for which it was prepared and





© Crown copyright and database rights 2018 Ordnance Survey 100031673. You are permitted to use this data solely to enable you to respond to, or interact with, the the organisation that provided you with the data. You are not permitted to copy, sub-licence, distribute or sell any of this data to third parties in any form.

© Crown copyright material is reproduced with the permission of Land Registry under delegated authority from the Controller of HMSO.

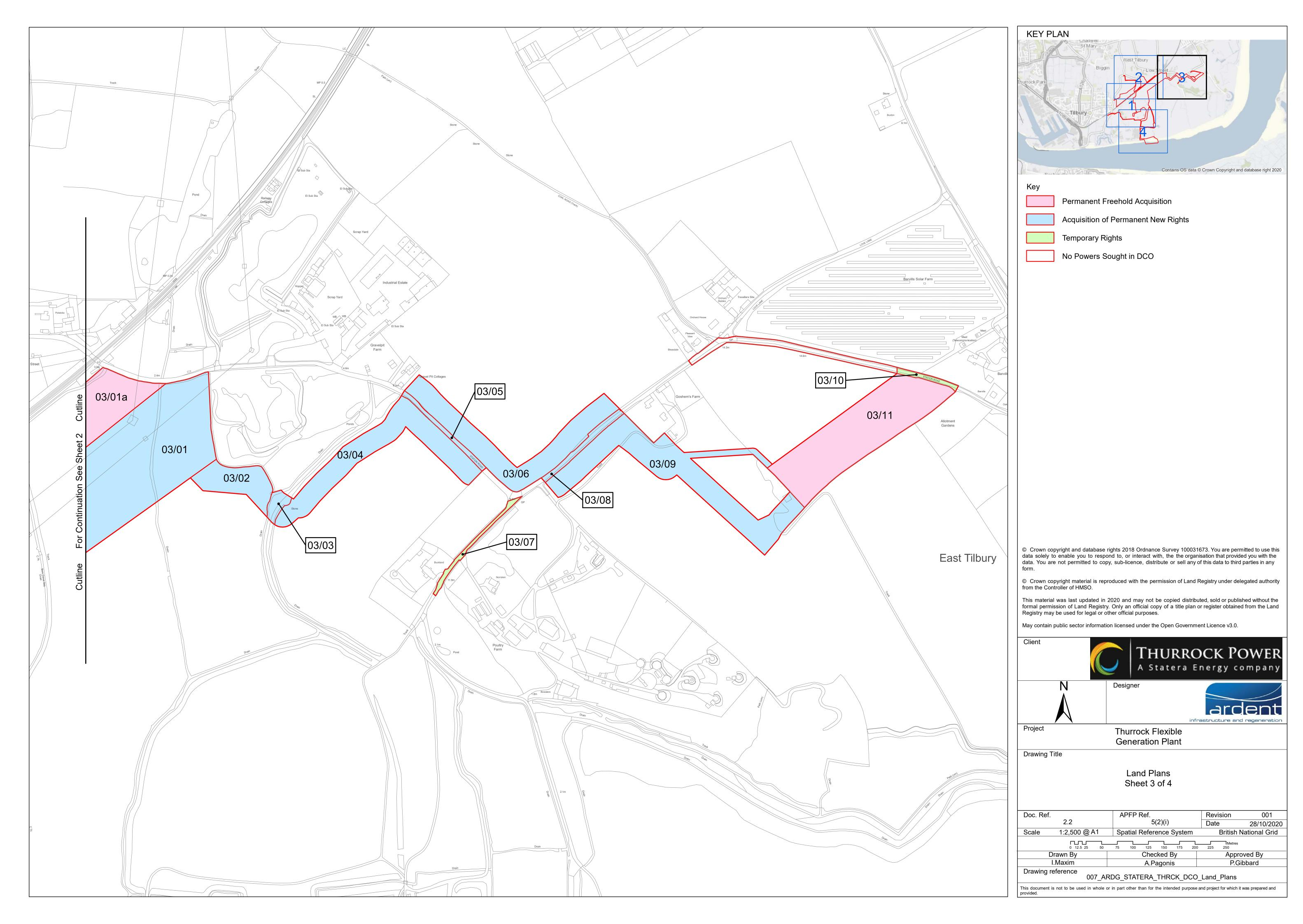
May contain public sector information licensed under the Open Government Licence v3.0.

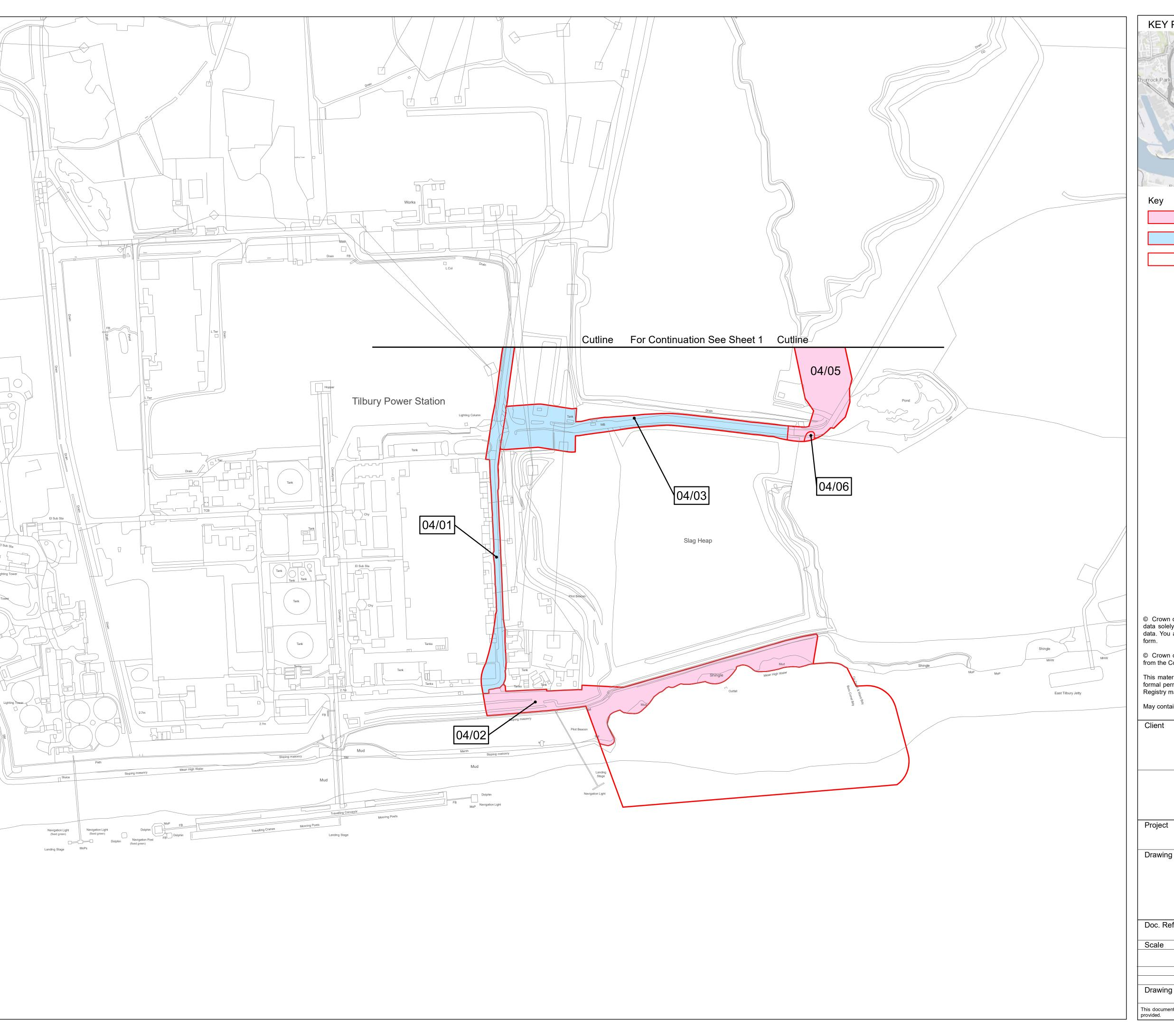


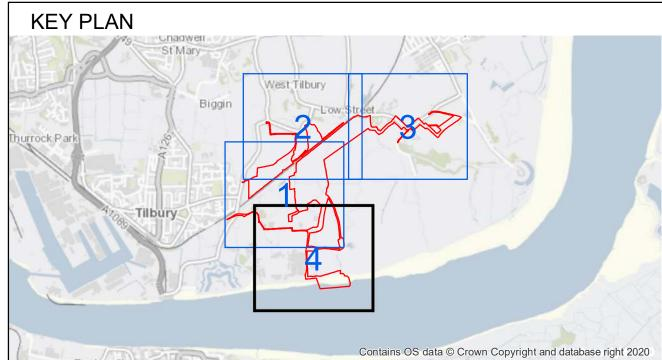
Doc. Ref	f.	APFP Ref.	Revision 001		
	2.2	5(2)(i)	Date 28/10/2020		
Scale	1:2,500 @ A1	Spatial Reference System	British National Grid		
	0 12.5 25 50	75 100 125 150 175 200	Metres 225 250		
	Drawn By	Checked By	Approved By		

P.Gibbard

007\_ARDG\_STATERA\_THRCK\_DCO\_Land\_Plans







Permanent Freehold Acquisition Acquisition of Permanent New Rights No Powers Sought in DCO

© Crown copyright and database rights 2018 Ordnance Survey 100031673. You are permitted to use this data solely to enable you to respond to, or interact with, the the organisation that provided you with the data. You are not permitted to copy, sub-licence, distribute or sell any of this data to third parties in any form.

© Crown copyright material is reproduced with the permission of Land Registry under delegated authority from the Controller of HMSO.

This material was last updated in 2020 and may not be copied distributed, sold or published without the formal permission of Land Registry. Only an official copy of a title plan or register obtained from the Land Registry may be used for legal or other official purposes.

May contain public sector information licensed under the Open Government Licence v3.0.



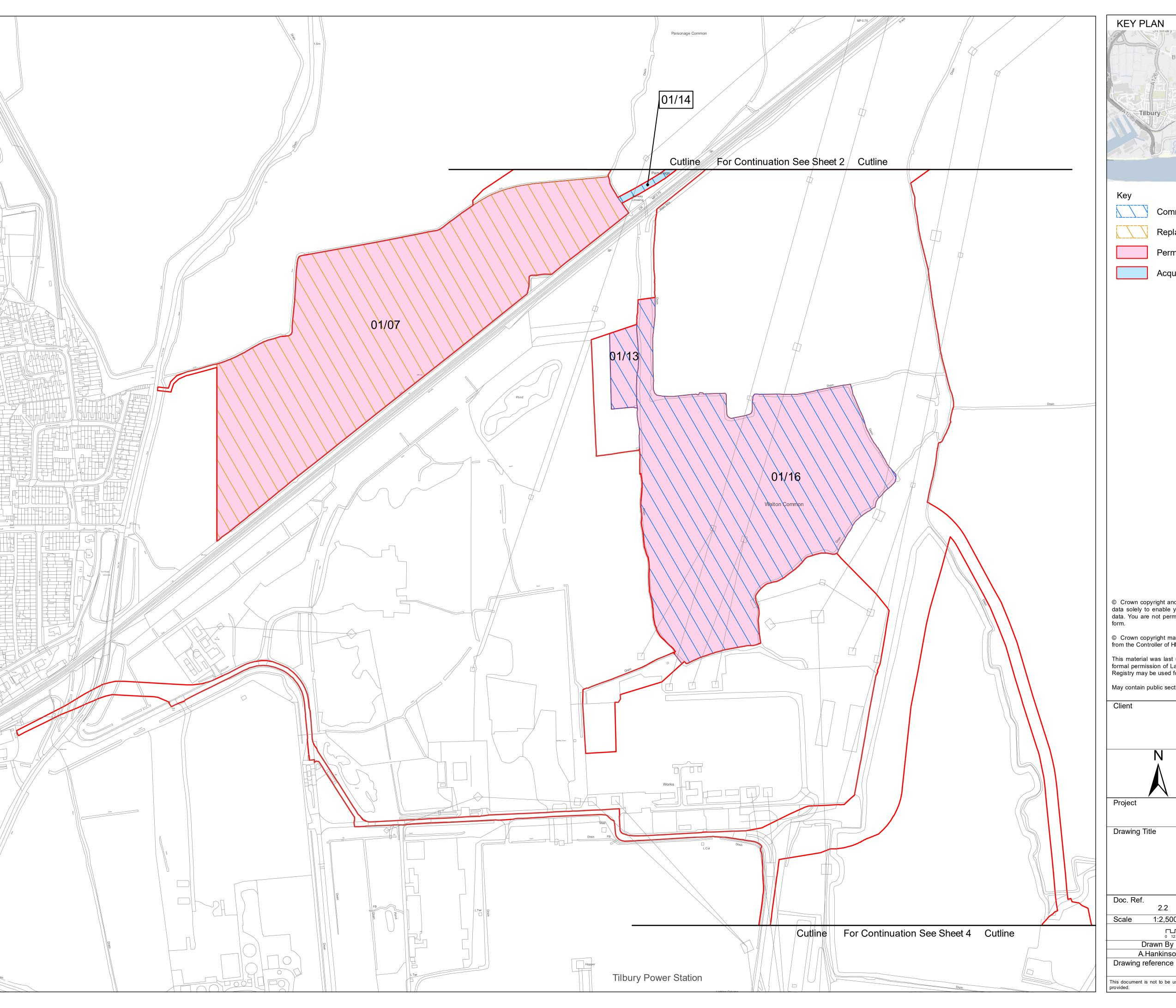
Thurrock Flexible **Generation Plant** 

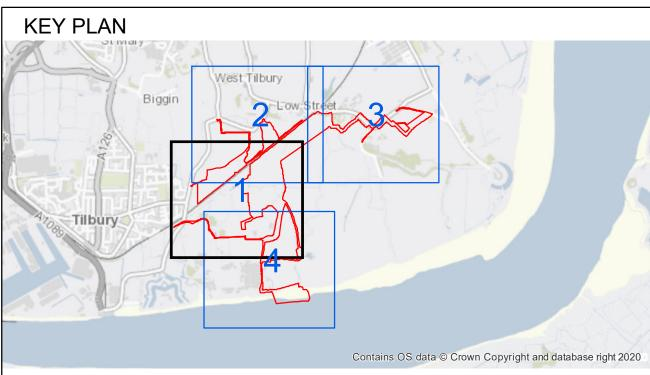
Drawing Title

Land Plans Sheet 4 of 4

Doc. Re	f.	APFP Ref.	Revision 001		
	2.2	5(2)(i)	Date 28/10/2020		
Scale	1:2,500 @ A1	Spatial Reference System	British National Grid		
	0 12.5 25 50	75 100 125 150 175 200	Metres 225 250		
	Drawn By	Checked By	Approved By		

I.Maxim A.Pagonis P.Gibbard Drawing reference 007\_ARDG\_STATERA\_THRCK\_DCO\_Land\_Plans





Common Land parcels

Replacement Common Land

Permanent Freehold Acquisition

Acquisition of Permanent New Rights

© Crown copyright and database rights 2018 Ordnance Survey 100031673. You are permitted to use this data solely to enable you to respond to, or interact with, the the organisation that provided you with the data. You are not permitted to copy, sub-licence, distribute or sell any of this data to third parties in any form.

© Crown copyright material is reproduced with the permission of Land Registry under delegated authority from the Controller of HMSO.

This material was last updated in 2020 and may not be copied distributed, sold or published without the formal permission of Land Registry. Only an official copy of a title plan or register obtained from the Land Registry may be used for legal or other official purposes.

May contain public sector information licensed under the Open Government Licence v3.0.





Project

Thurrock Flexible Generation Plant

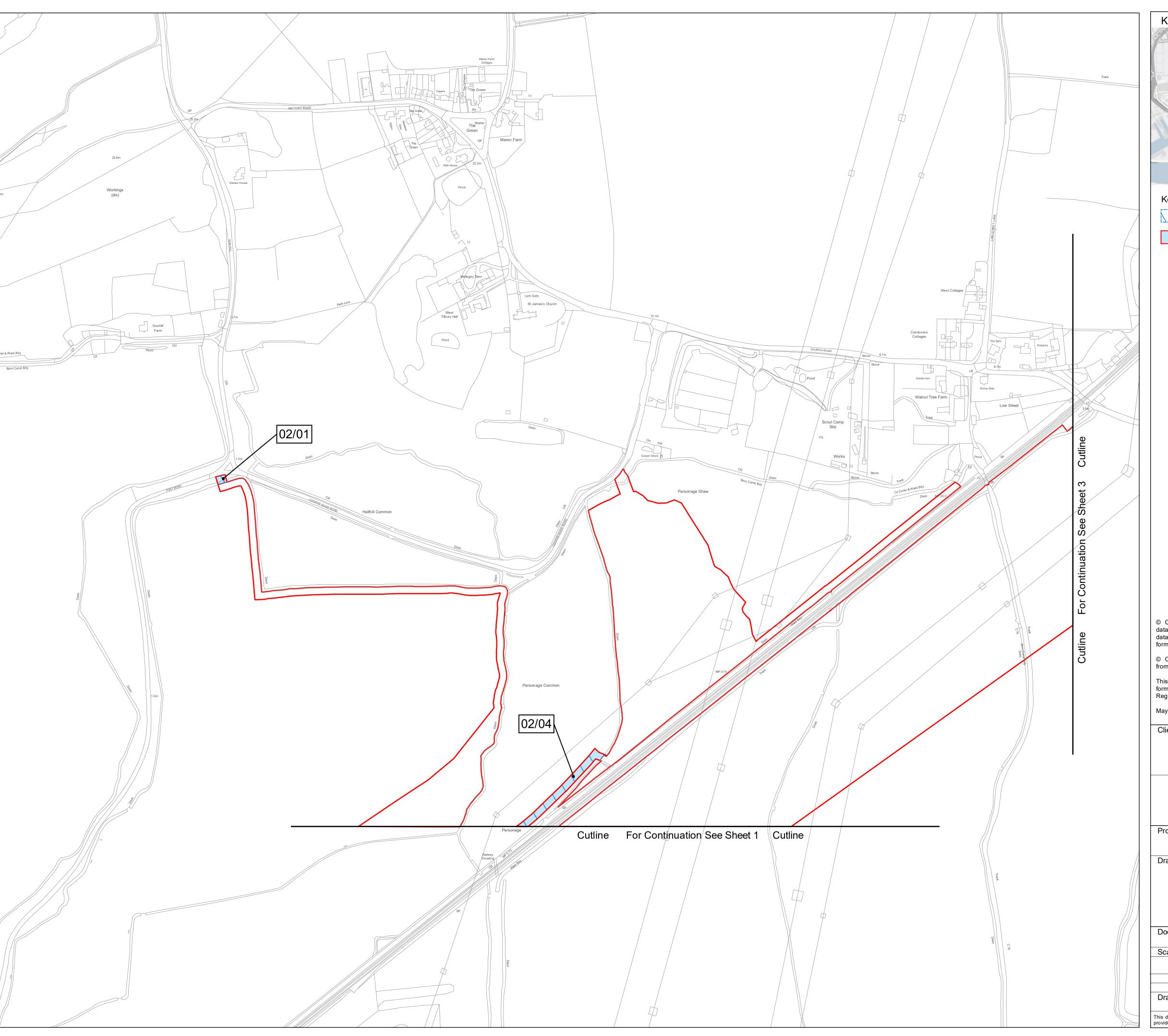
Drawing Title

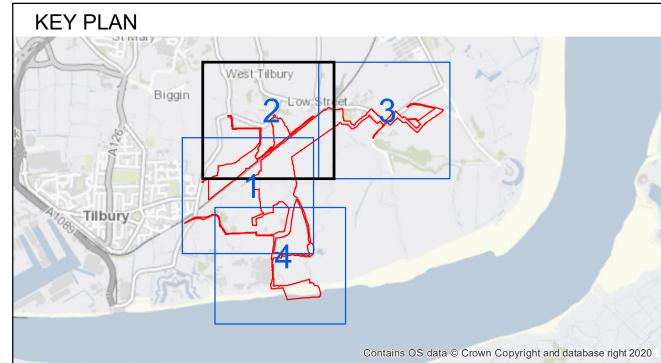
Special Category Land Plans Sheet 1 of 4

Do	Doc. Ref.			Al	APFP Ref.					Rev	ision	001	
		2.2				5(	(2)(i)			Date	)	28/10/2	020
Sc	Scale 1:2,500 @ A1			Spatial Reference System			m	British National Grid			rid		
											Metres		
-	Г	0 12.5 25 )rawn Rv	50	75	100	Chec	ked F	175 <b>3.</b> /	200	225	<sup>250</sup> Δnnro	ved By	

A.Pagonis A.Hankinson

007\_ARDG\_STATERA\_THRCK\_DCO\_S\_C\_Land\_Plans





Key

Common Land parcels


Acquisition of Permanent New Rights

© Crown copyright and database rights 2018 Ordnance Survey 100031673. You are permitted to use this data solely to enable you to respond to, or interact with, the the organisation that provided you with the data. You are not permitted to copy, sub-licence, distribute or sell any of this data to third parties in any form.

© Crown copyright material is reproduced with the permission of Land Registry under delegated authority from the Controller of HMSO.

This material was last updated in 2020 and may not be copied distributed, sold or published without the formal permission of Land Registry. Only an official copy of a title plan or register obtained from the Land Registry may be used for legal or other official purposes.

May contain public sector information licensed under the Open Government Licence v3.0.



Project

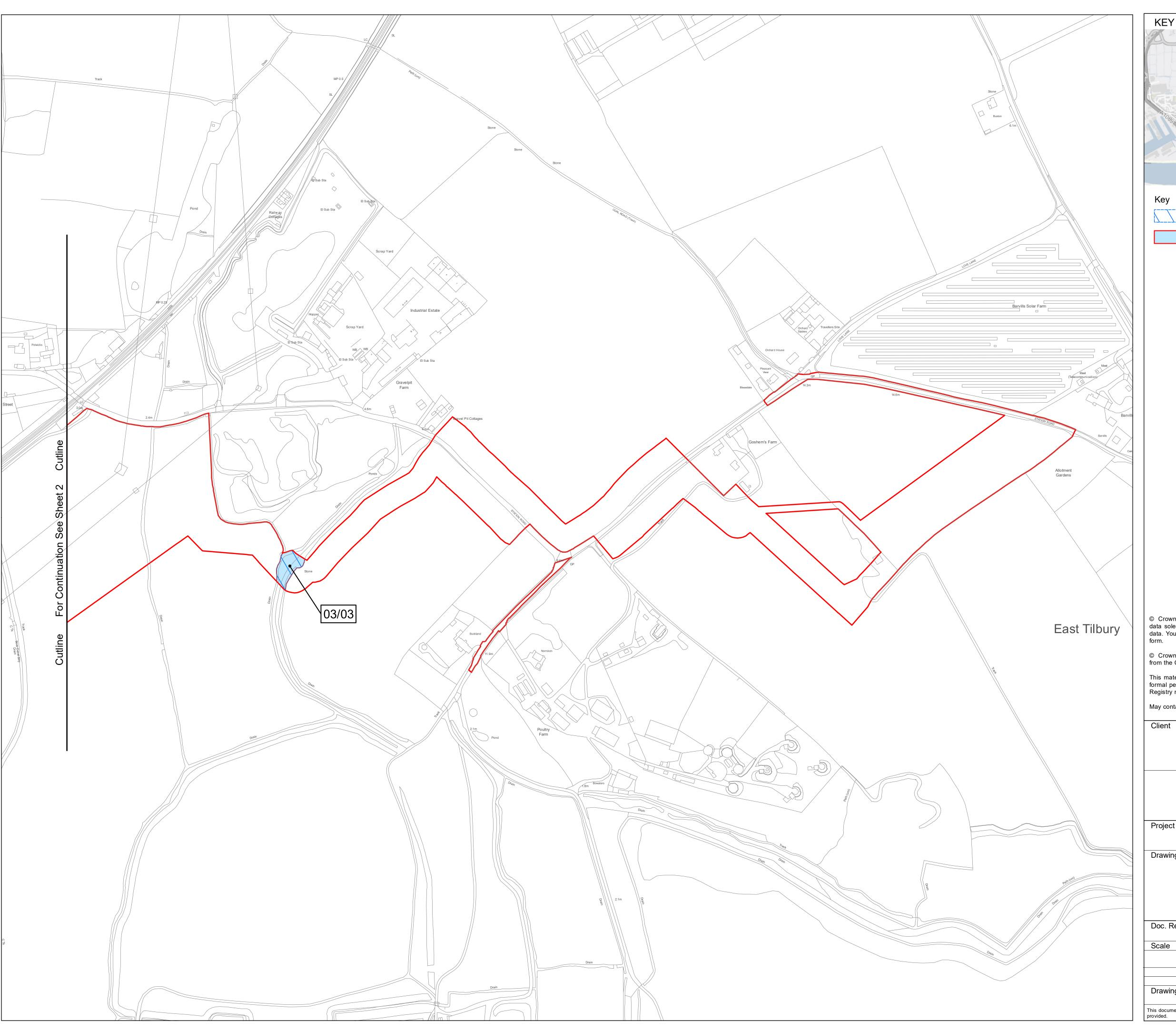
Thurrock Flexible Generation Plant

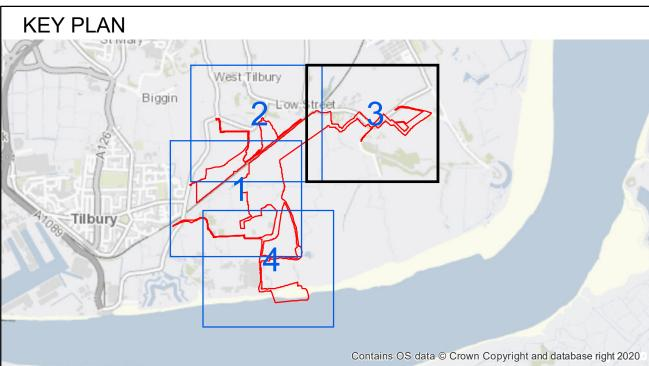
Drawing Title

Special Category Land Plans Sheet 2 of 4

Doc. Ref.	APFP Ref.	Revision 001		
2.2	5(2)(i)	Date 28/10/2020		
Scale 1:2,500 @ A1	Spatial Reference System	British National Grid		
0 12.5 25 50	75 100 125 150 175 200	Metres 225 250		
Drawn By	Checked By	Approved By P.Gibbard		
A.Hankinson	A.Pagonis			

Drawing reference 007\_ARDG\_STATERA\_THRCK\_DCO\_S\_C\_Land\_Plans





Common Land parcels

Acquisition of Permanent New Rights

© Crown copyright and database rights 2018 Ordnance Survey 100031673. You are permitted to use this data solely to enable you to respond to, or interact with, the the organisation that provided you with the data. You are not permitted to copy, sub-licence, distribute or sell any of this data to third parties in any form.

© Crown copyright material is reproduced with the permission of Land Registry under delegated authority from the Controller of HMSO.

This material was last updated in 2020 and may not be copied distributed, sold or published without the formal permission of Land Registry. Only an official copy of a title plan or register obtained from the Land Registry may be used for legal or other official purposes.

May contain public sector information licensed under the Open Government Licence v3.0.





Project

Thurrock Flexible Generation Plant

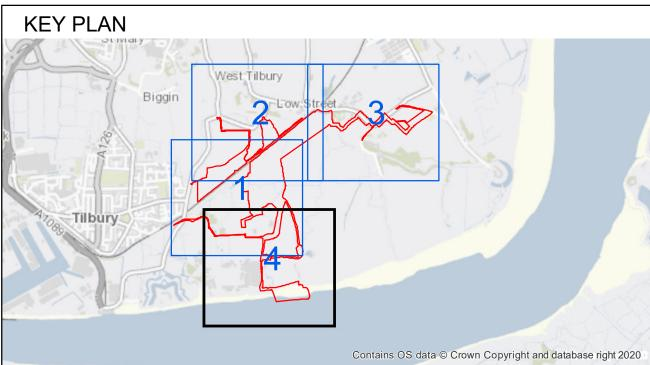
Drawing Title

Special Category Land Plans Sheet 3 of 4

Doc. Ref	Doc. Ref.			APFP Ref.				Revi	sion	001	
	2.2			5(2)(i)				Date	;	28/10/2020	
Scale	Scale 1:2,500 @ A1			Spatial Reference System			m	British National Grid			
	0 12.5 25	50	75	100	125	150	175	200	225	Metres 250	
Drawn By			Checked By				Approved By				
	Scale	2.2 Scale 1:2,500 @ A	2.2 Scale 1:2,500 @ A1	2.2 Scale 1:2,500 @ A1 Span	2.2  Scale 1:2,500 @ A1 Spatial Re  0 12.5 25 50 75 100	2.2 5( Scale 1:2,500 @ A1 Spatial Reference  0 12.5 25 50 75 100 125	2.2 5(2)(i)  Scale 1:2,500 @ A1 Spatial Reference S	2.2 5(2)(i)  Scale 1:2,500 @ A1 Spatial Reference Syste	2.2 5(2)(i)  Scale 1:2,500 @ A1 Spatial Reference System  0 12.5 25 50 75 100 125 150 175 200	2.2 5(2)(i) Date  Scale 1:2,500 @ A1 Spatial Reference System  0 12.5 25 50 75 100 125 150 175 200 225	2.2 5(2)(i) Date  Scale 1:2,500 @ A1 Spatial Reference System British N  1:2,500 @ A1 Spatial Reference System British N

A.Hankinson Drawing reference 007\_ARDG\_STATERA\_THRCK\_DCO\_S\_C\_Land\_Plans





Key

© Crown copyright and database rights 2018 Ordnance Survey 100031673. You are permitted to use this data solely to enable you to respond to, or interact with, the the organisation that provided you with the data. You are not permitted to copy, sub-licence, distribute or sell any of this data to third parties in any form.

© Crown copyright material is reproduced with the permission of Land Registry under delegated authority from the Controller of HMSO.

This material was last updated in 2020 and may not be copied distributed, sold or published without the formal permission of Land Registry. Only an official copy of a title plan or register obtained from the Land Registry may be used for legal or other official purposes.

May contain public sector information licensed under the Open Government Licence v3.0.



Project

Thurrock Flexible Generation Plant

Drawing Title

Special Category Land Plans Sheet 4 of 4

Doc. Re	ef.	APFP Ref.	Revision 001		
	2.2	5(2)(i)	Date 28/10/2020		
Scale	1:2,500 @ A1	Spatial Reference System	British National Grid		
	0 12.5 25 50	75 100 125 150 175 200			
	Drawn By	Checked By	Approved By		
	A.Hankinson	A.Pagonis	P.Gibbard		
Duantina					

Drawing reference 007\_ARDG\_STATERA\_THRCK\_DCO\_S\_C\_Land\_Plans