Planning Act 2008
The Infrastructure Planning (Applications:
Prescribed Forms and Procedure) Regulations
2009

Regulations 5(2)(i)

Document Reference Number: 2.2

April 2021

Author: Ardent Management Limited

Thurrock Flexible Generation Plant Order 2020

Land Plans and Special Category Land Plans





Planning Act 2008 Thurrock Flexible Generation Plant Order 2020

Land Plans and Special Category Land Plans

Contents

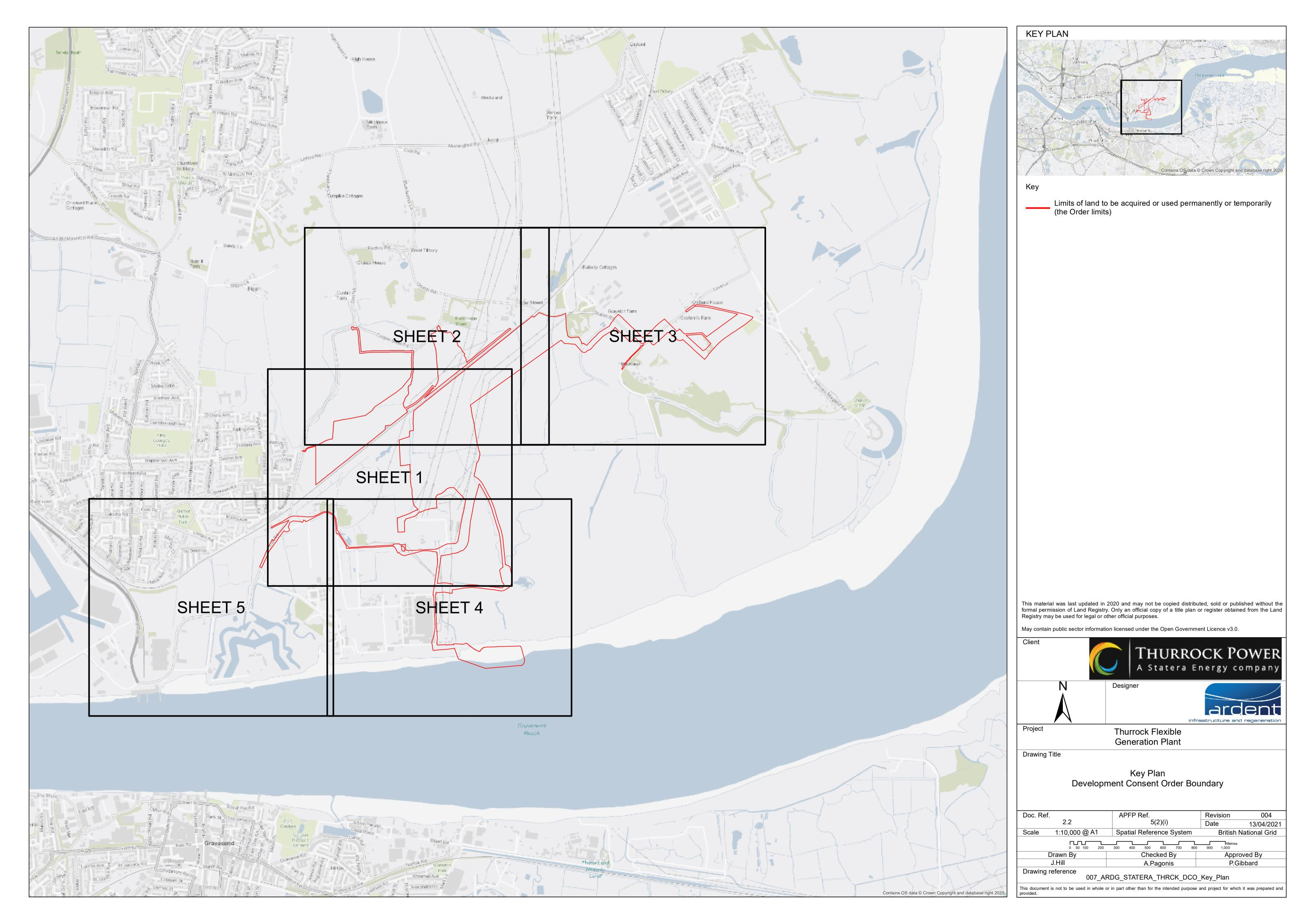
Key Plan

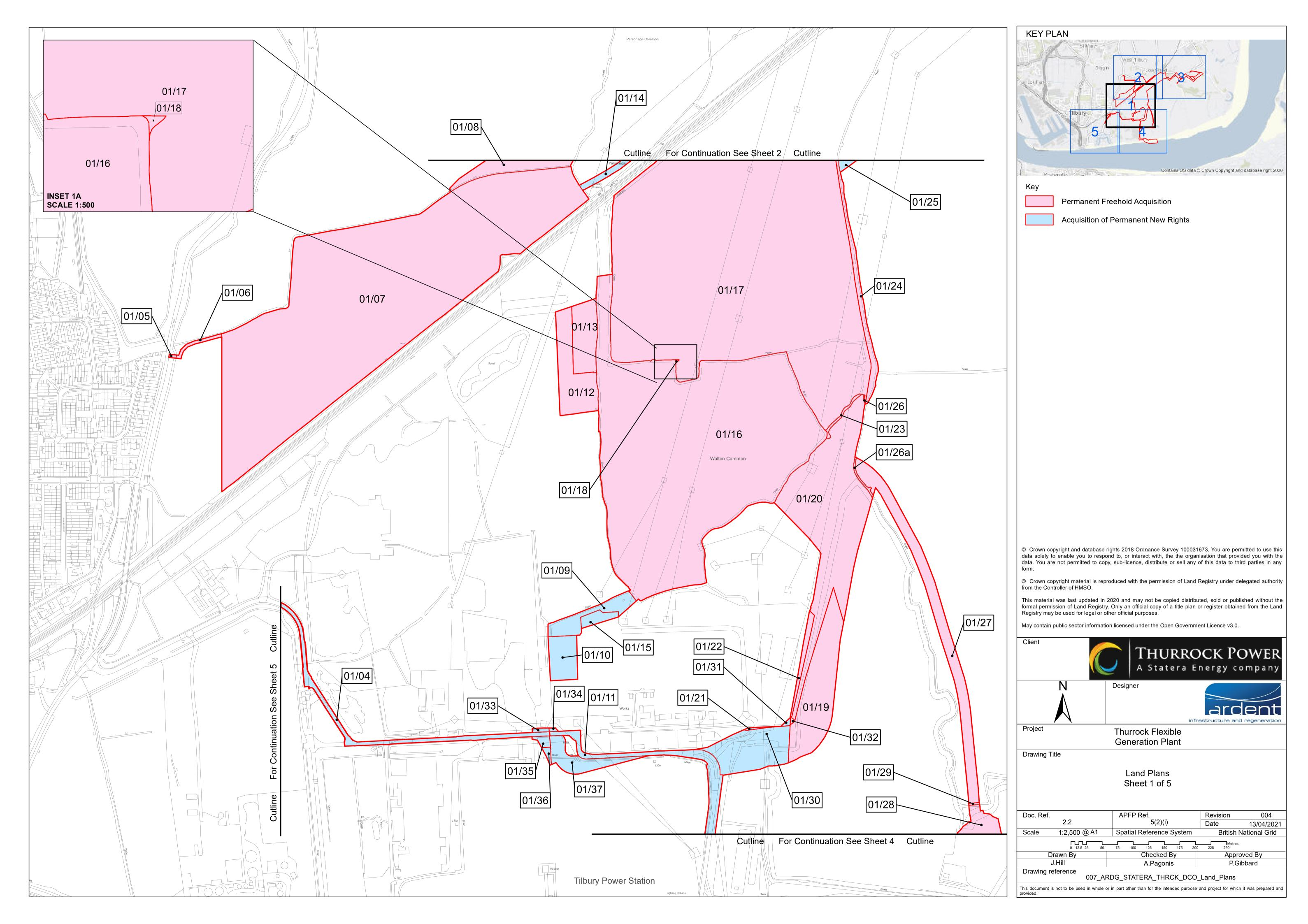
Land Plans – 1 – 5

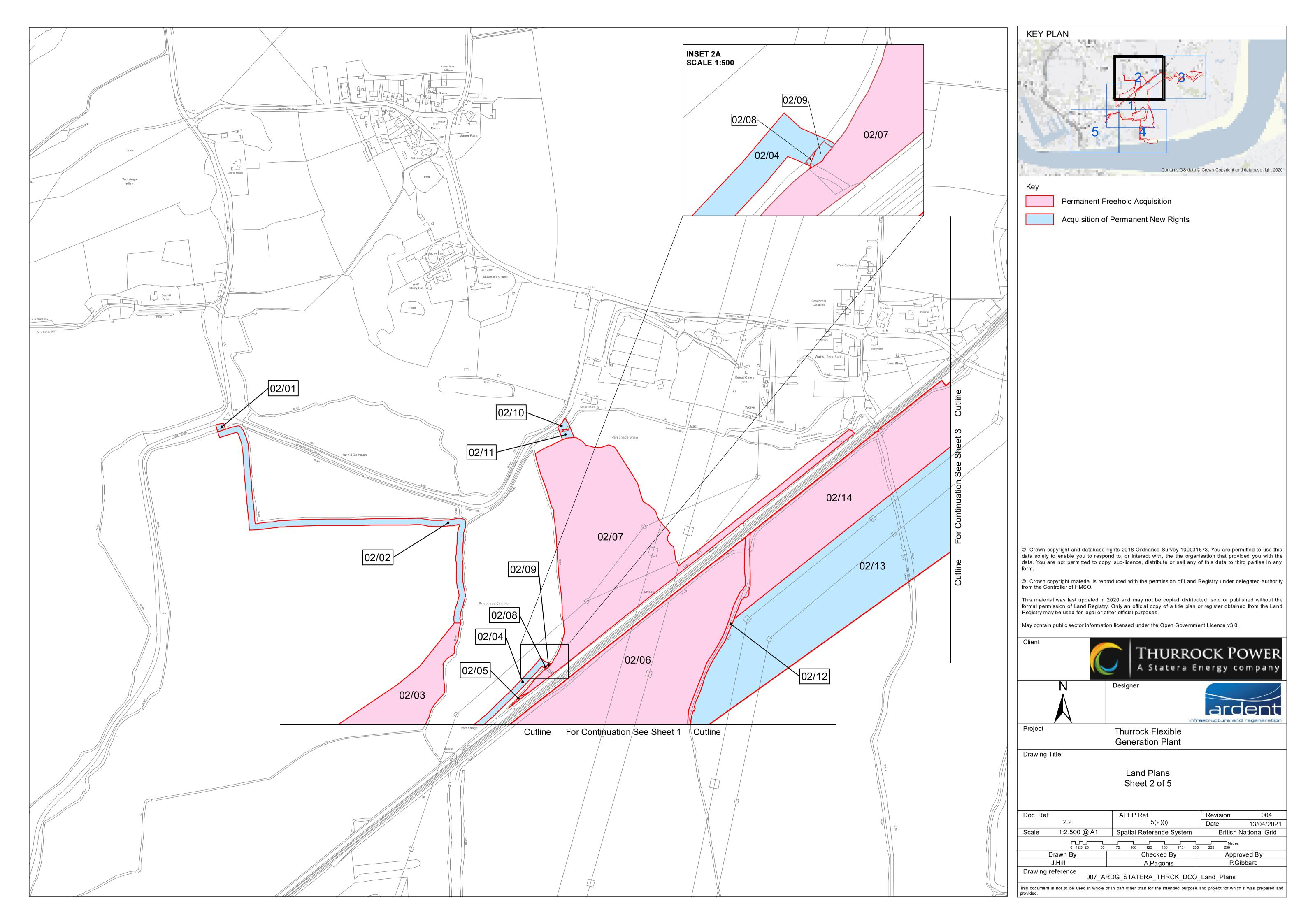
Special Category Land Plans – 6 – 10

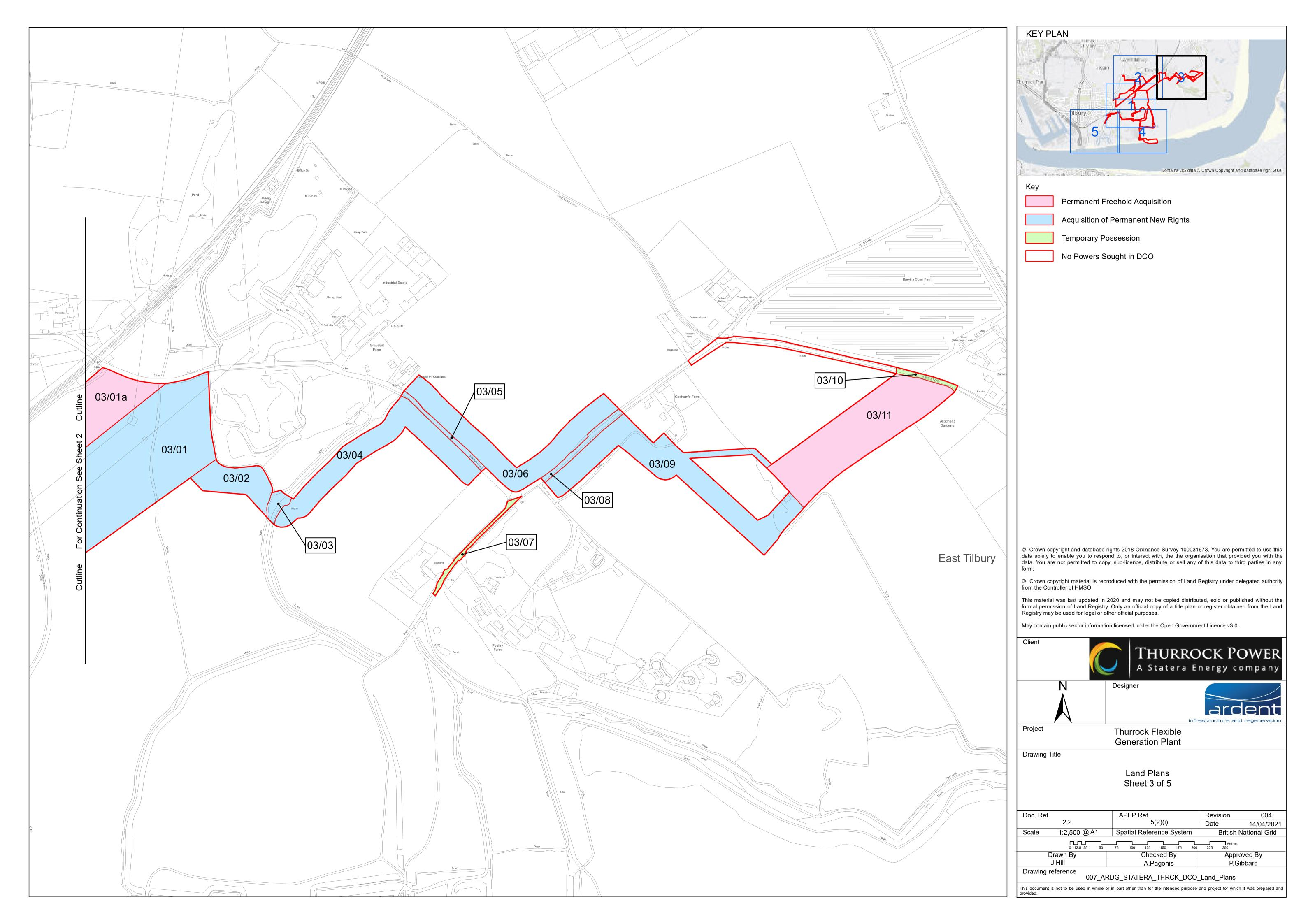


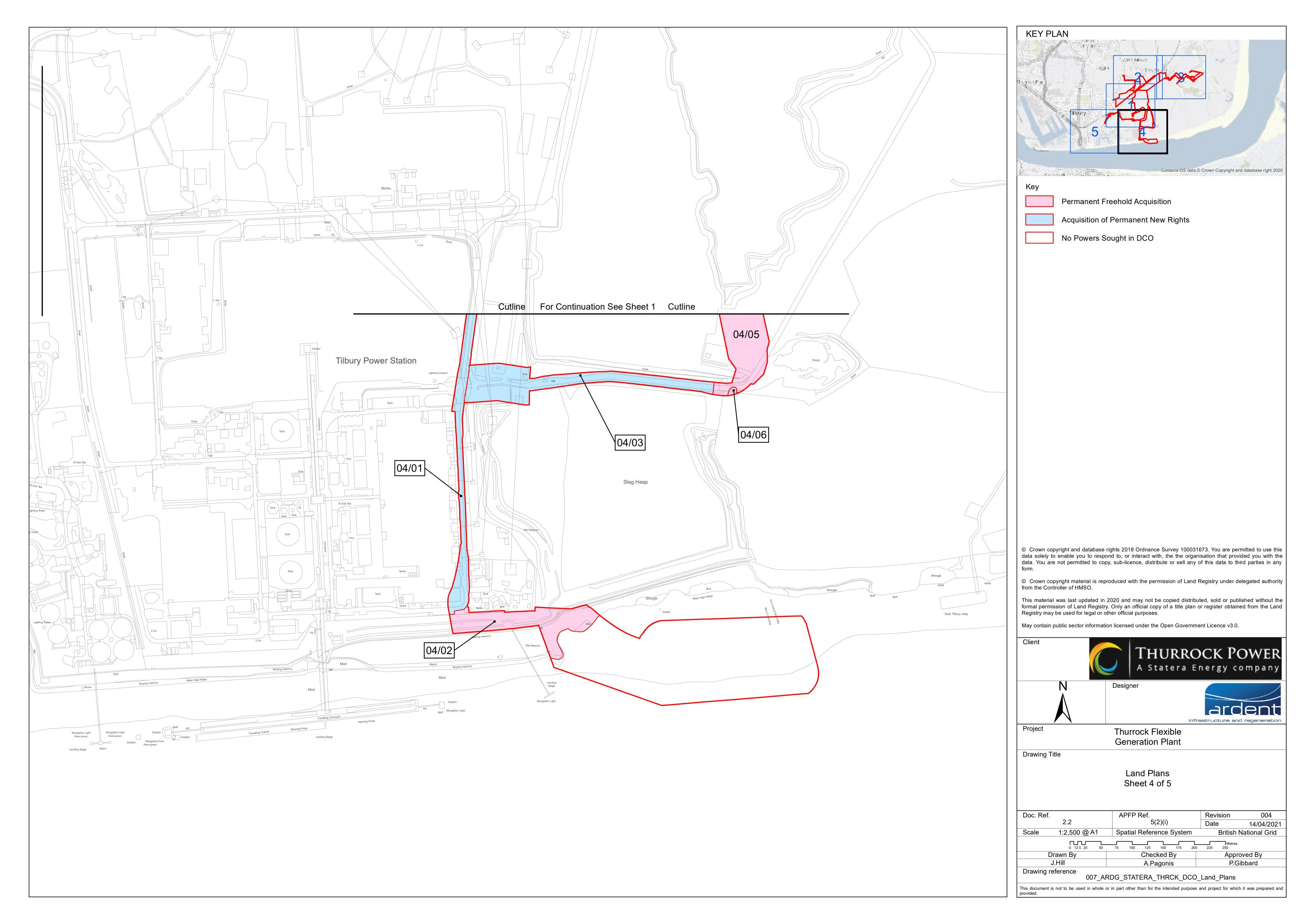


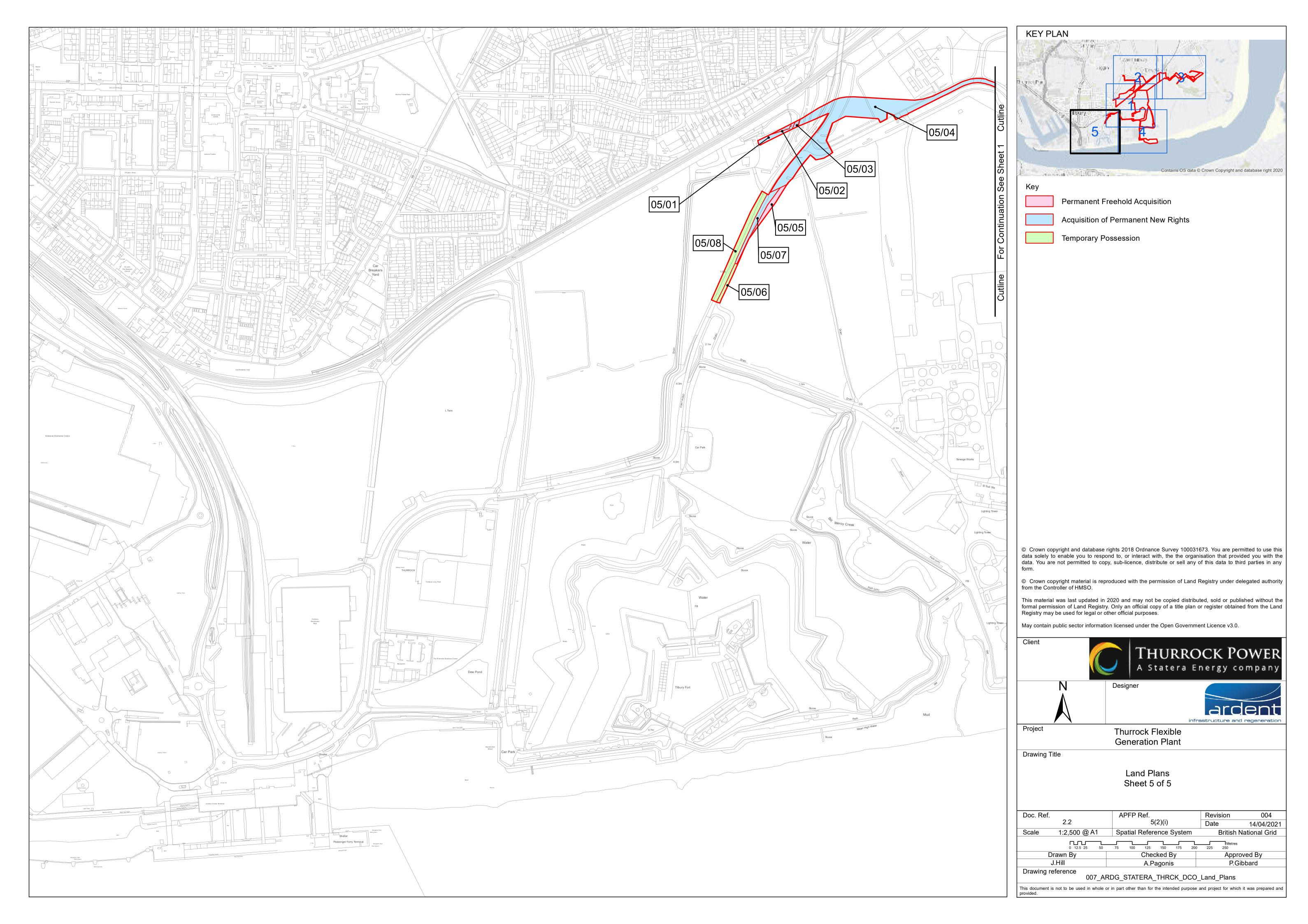


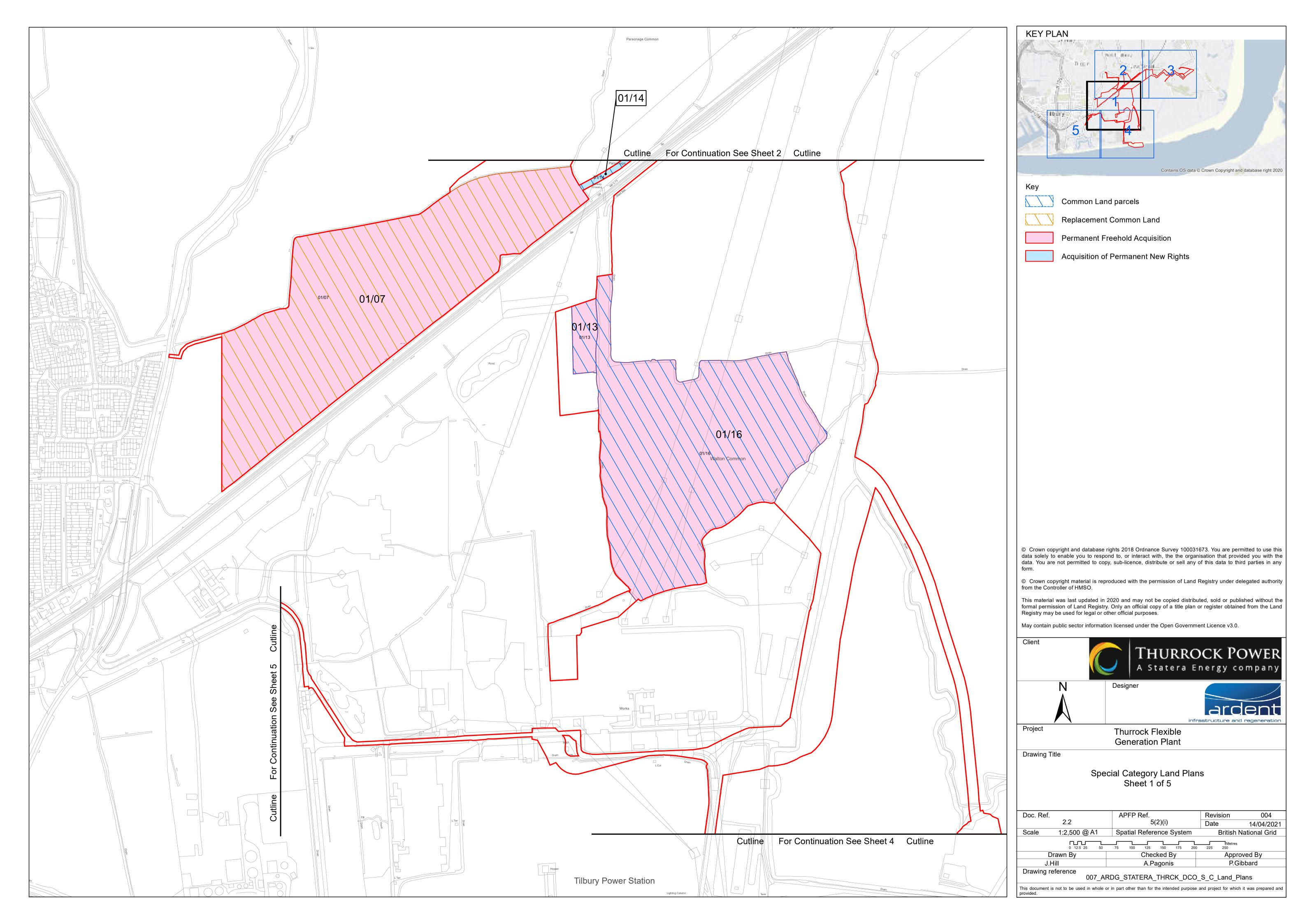






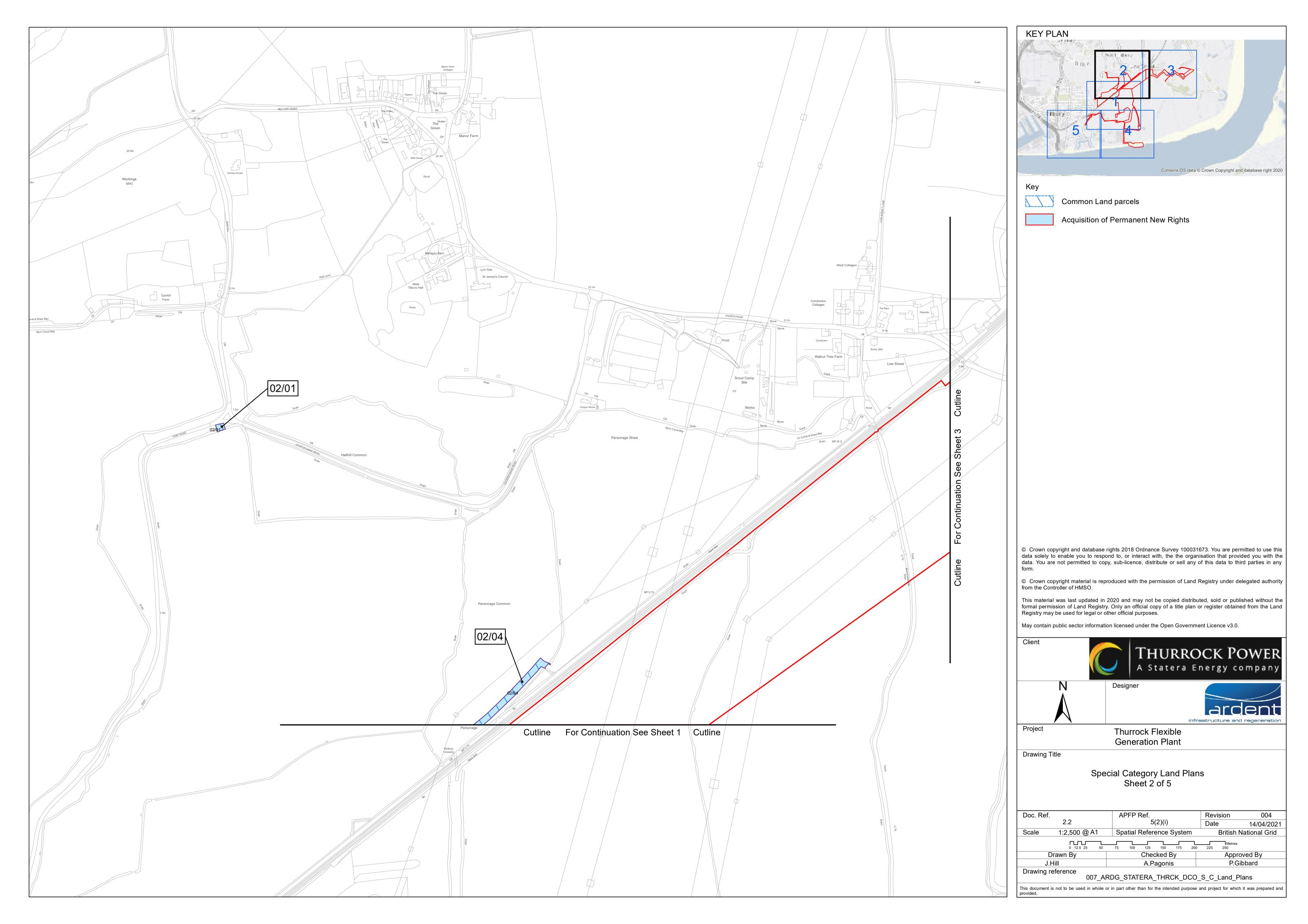


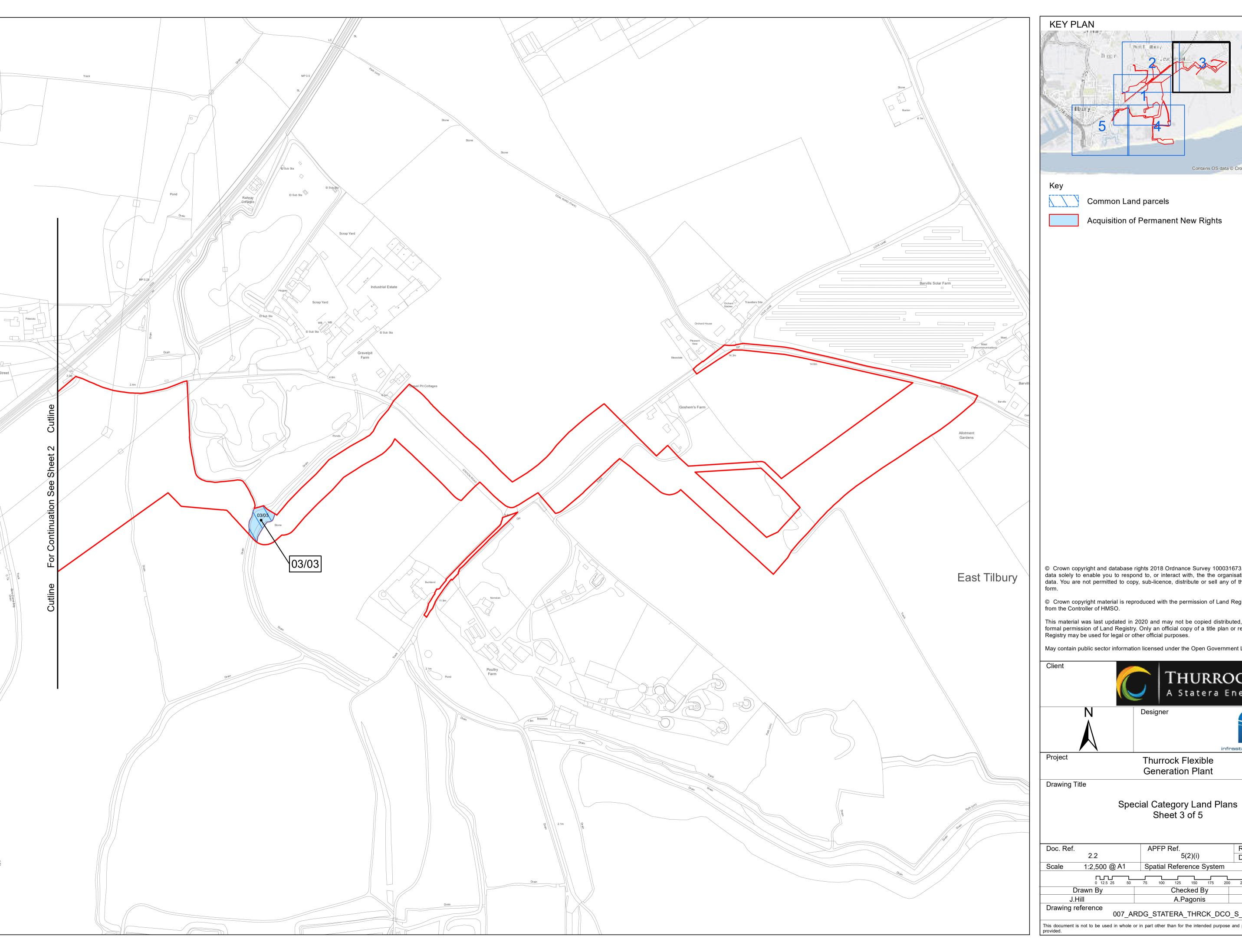


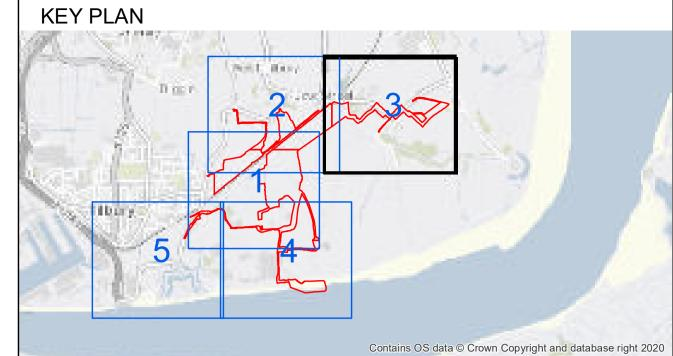


004

14/04/2021







© Crown copyright and database rights 2018 Ordnance Survey 100031673. You are permitted to use this data solely to enable you to respond to, or interact with, the the organisation that provided you with the data. You are not permitted to copy, sub-licence, distribute or sell any of this data to third parties in any form.

© Crown copyright material is reproduced with the permission of Land Registry under delegated authority from the Controller of HMSO.

This material was last updated in 2020 and may not be copied distributed, sold or published without the formal permission of Land Registry. Only an official copy of a title plan or register obtained from the Land Registry may be used for legal or other official purposes.

May contain public sector information licensed under the Open Government Licence v3.0.



Doc. Ref.		APFP Ref.	Revision	004	
	2.2	5(2)(i)	Date	14/04/2021	
Scale	1:2,500 @ A1	Spatial Reference System	British National Grid		
	0 12.5 25 50	75 100 125 150 175 200	Metres		

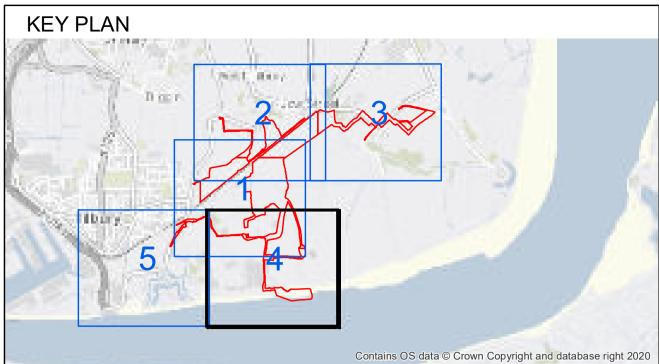
Approved By

P.Gibbard

007_ARDG_STATERA_THRCK_DCO_S_C_Land_Plans

This document is not to be used in whole or in part other than for the intended purpose and project for which it was prepared and provided.






© Crown copyright and database rights 2018 Ordnance Survey 100031673. You are permitted to use this data solely to enable you to respond to, or interact with, the the organisation that provided you with the data. You are not permitted to copy, sub-licence, distribute or sell any of this data to third parties in any form.

© Crown copyright material is reproduced with the permission of Land Registry under delegated authority from the Controller of HMSO.

This material was last updated in 2020 and may not be copied distributed, sold or published without the formal permission of Land Registry. Only an official copy of a title plan or register obtained from the Land Registry may be used for legal or other official purposes.

May contain public sector information licensed under the Open Government Licence v3.0.



Thurrock Flexible Generation Plant

Drawing Title

Special Category Land Plans Sheet 4 of 5

	Doc. Ref.			Α	PFP I					Rev	ision	004
	2.2				5(2)(i)			Date)	14/04/2021		
	Scale 1:2,500 @ A1				Spatial Reference System				British National Grid			
		0 12.5 25	50	75	100	125	150	175	200	225	Metres 250	
Ī	Drawn By				Checked By			Approved By				
Γ				Δ Pagonis			P Gibbard					

007_ARDG_STATERA_THRCK_DCO_S_C_Land_Plans

This document is not to be used in whole or in part other than for the intended purpose and project for which it was prepared and provided.

