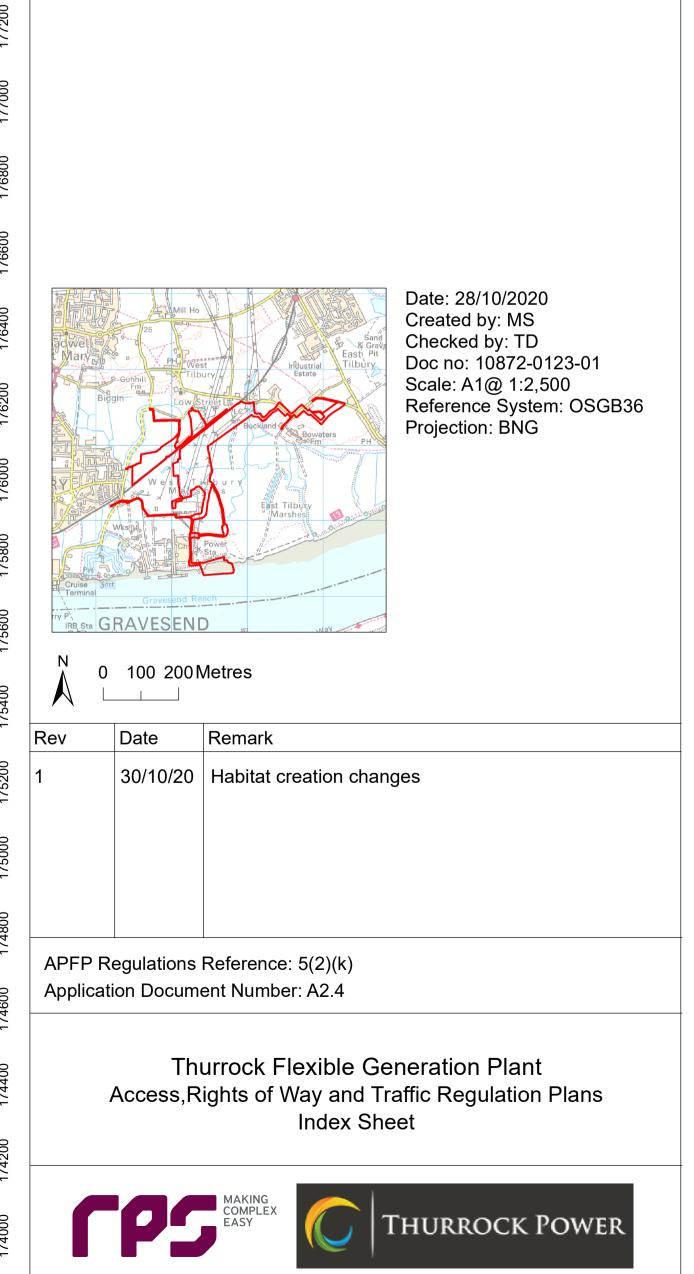
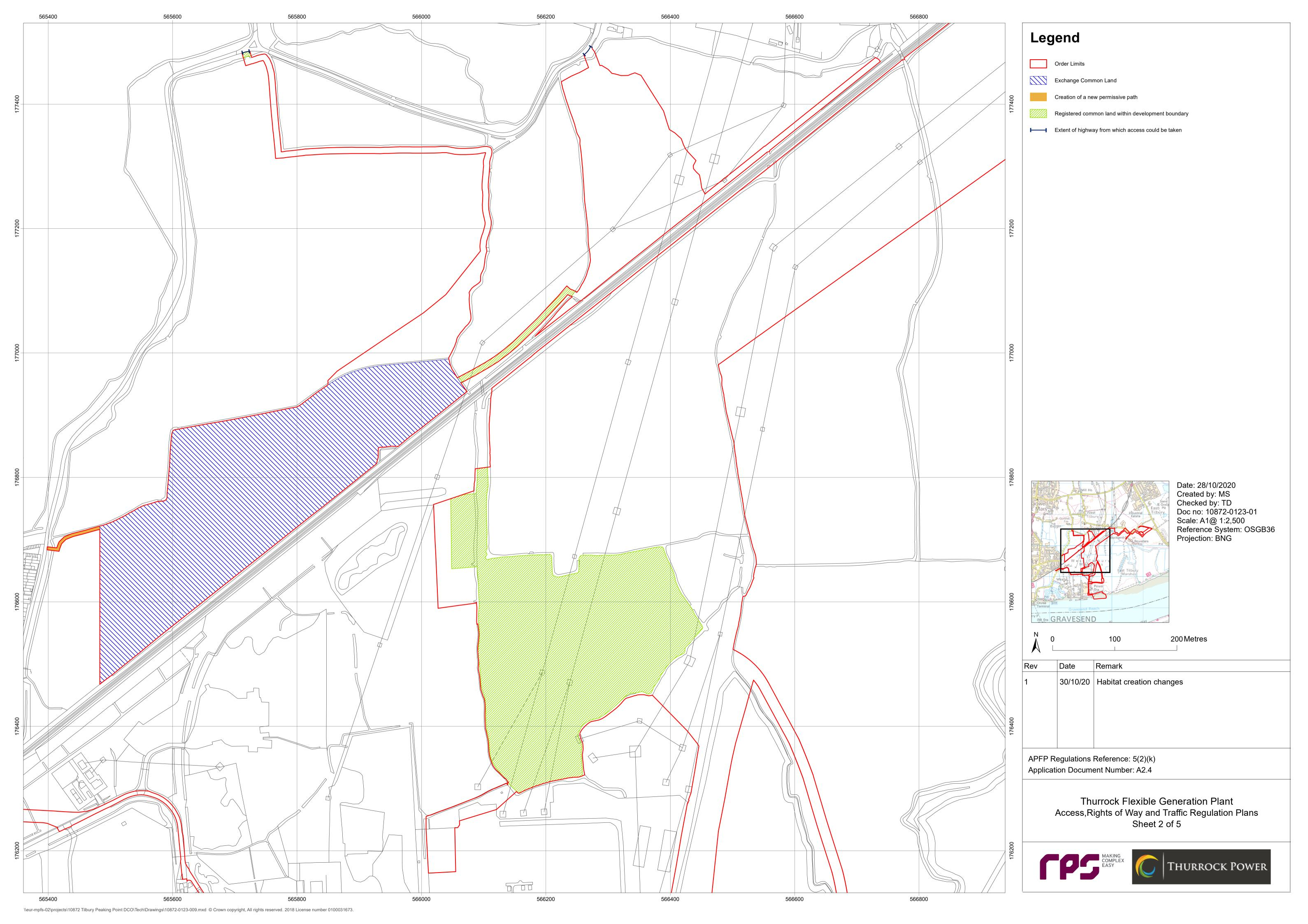
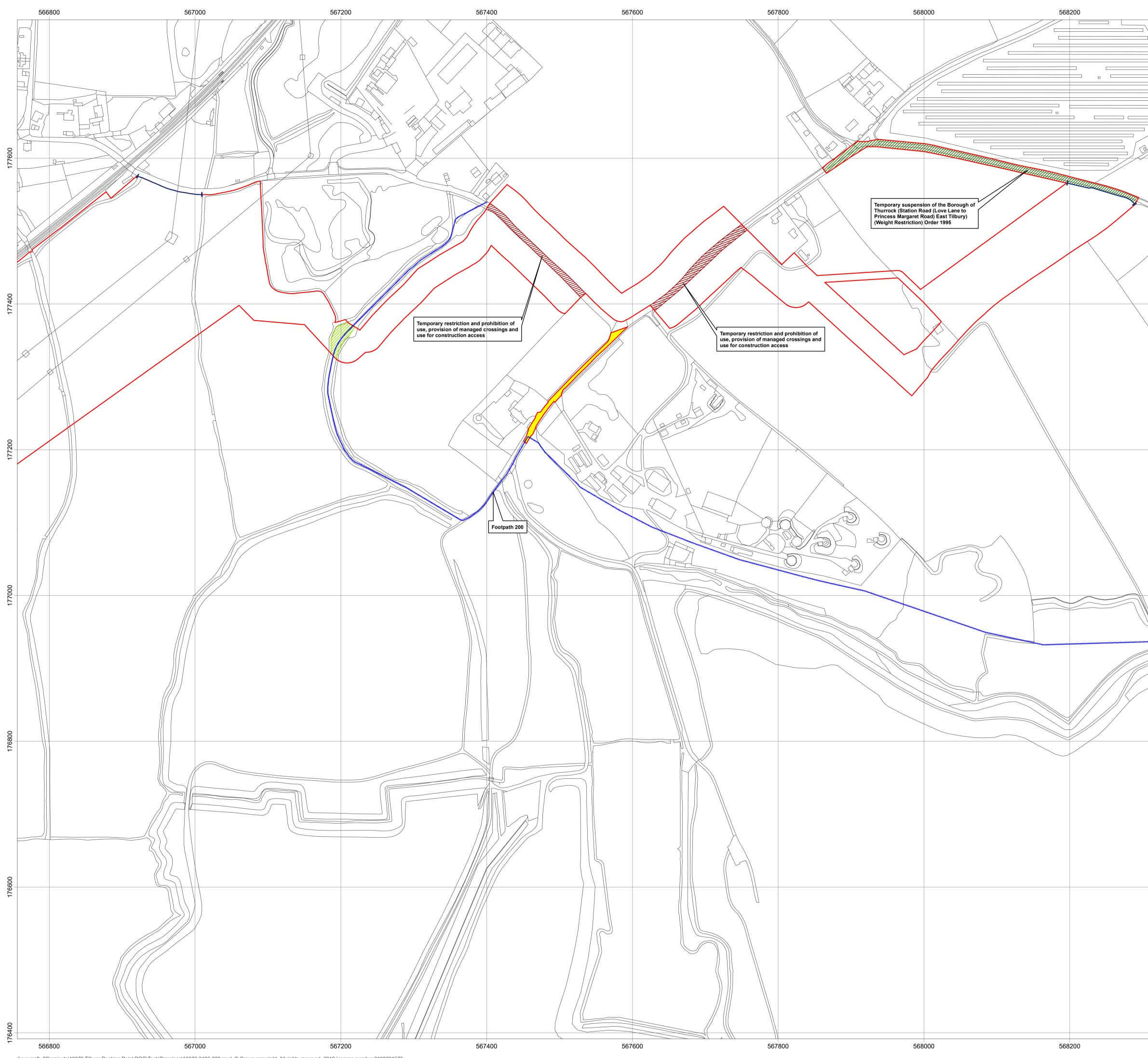




Order Limits







\\eur-mpfs-02\projects\10872 Tilbury Peaking Point DCO\Tech\Drawings\10872-0123-009.mxd © Crown copyright, All rights reserved. 2018 License number 0100031673.

Legend



Temporary restriction and prohibition of use, provision of managed crossings and use for construction access

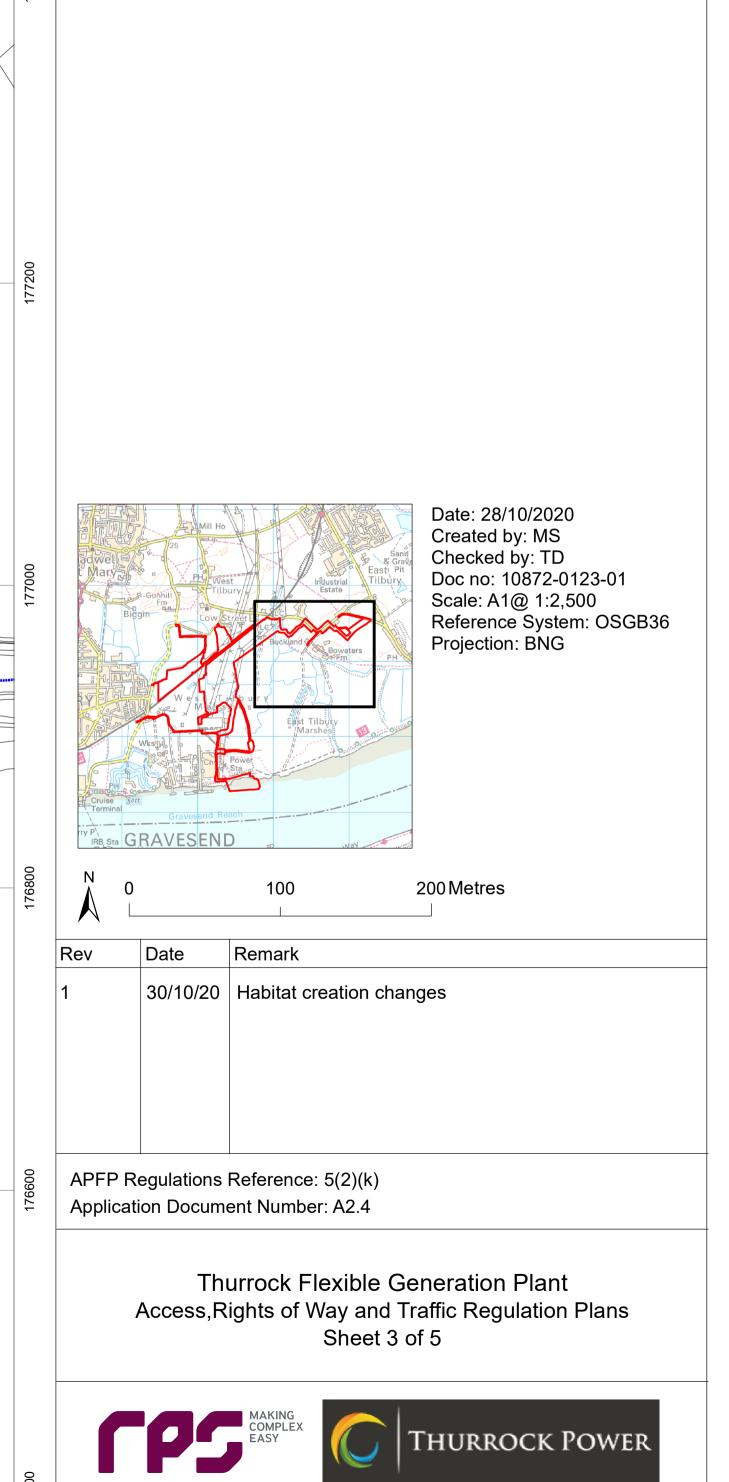
Temporary diversion of Public Right of Way

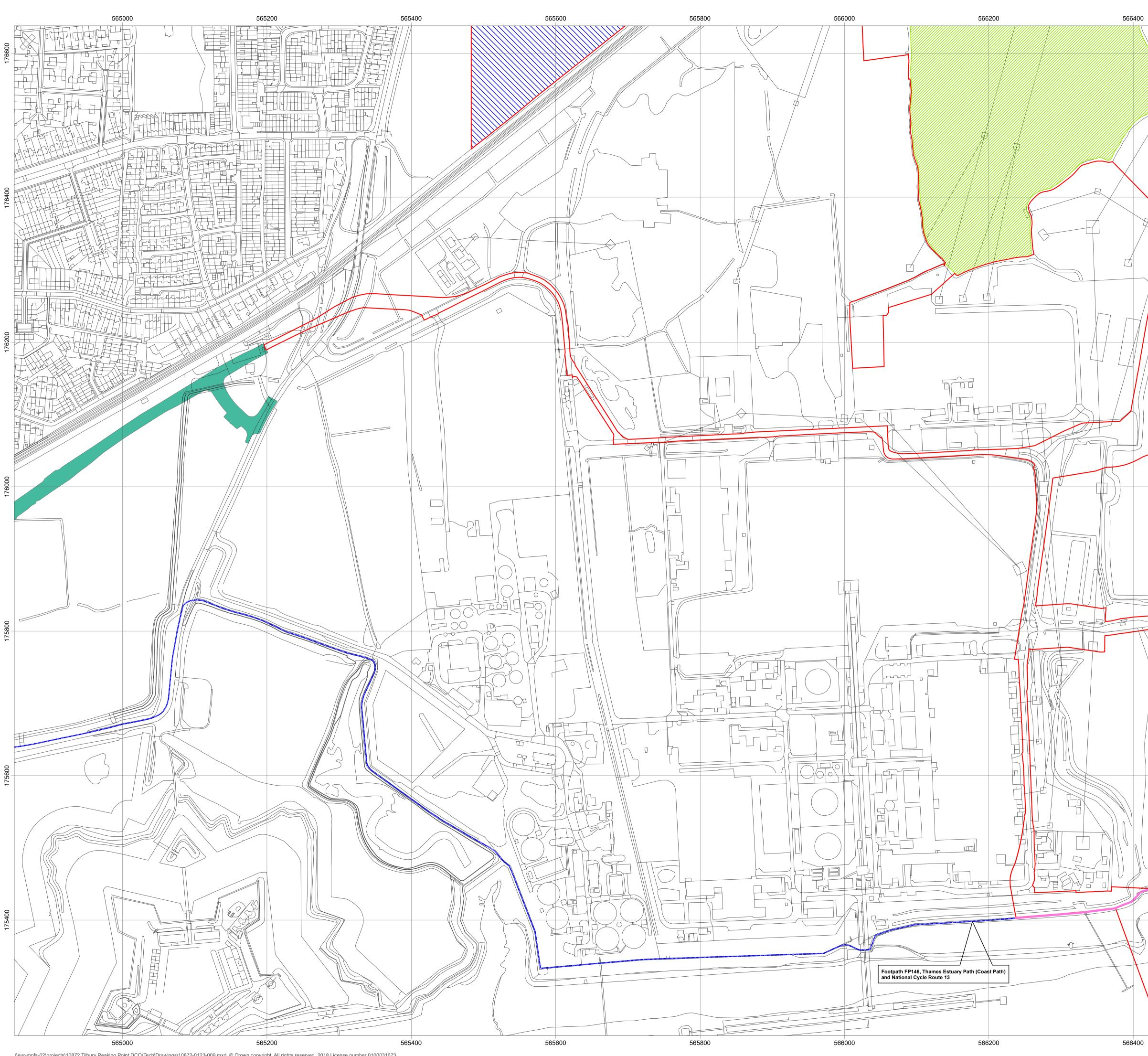
Temporary suspension of the Borough of Thurrock (Station Road (Love Lane to Princess Margaret Road) East Tilbury) (Weight Restriction) Order 1995

Registered common land within development boundary

Public right of way

Extent of highway from which access could be taken





\\eur-mpfs-02\projects\10872 Tilbury Peaking Point DCO\Tech\Drawings\10872-0123-009.mxd © Crown copyright, All rights reserved. 2018 License number 0100031673.



Order Limits

Exchange Common Land

Registered common land within development boundary

A1089 St Andrew's Road (public highway to be adopted) and realigned Fort Road as consented for Tilbury2 development

Public right of way

Temporary managment of the interface of pedestrians/cyclists and construction traffic

