

Environmental Statement Volume 6 Appendix 9.4: Foreshore Wintering Bird Surveys 2019-2020

Date: April November 2020

Environmental Impact Assessment

Environmental Statement

Volume 6

Appendix 9.4

Report Number: OXF10872

Version: Final Post-submission rev. 1

Date: April November 2020

This report is also downloadable from the Thurrock Flexible Generation Plant website at: http://www.thurrockpower.co.uk

Thurrock Power Ltd

1st Floor

145 Kensington Church Street

London W8 7LP

Copyright © RPS

The material presented in this report is confidential. This report has been prepared for the exclusive use of Thurrock Power Ltd and shall not be distributed or made available to any other company or person without the knowledge and written consent of RPS.

Prepared by: Matthew Fasham

Contributors: Andrew Seth

Checked by: Mike Barker





Table of Contents

1. Introduction	3
1.1 Background	3
2. Methods	5
2.1 Survey methods	5
2.2 Definitions	
2.3 Assessment criteria	6
3. Results	9
4. Evaluation	
4.1 Species of conservation interest	20
5. Initial assessment of potential impacts on wintering bird species	23
5.1 Species excluded from further analysis	23
5.2 Species included for further analysis	23
6. Conclusions	
7. References	45

List of Tables

Table 2.1: Intertidal waterbird survey dates, tide times and observers	5
Table 3.1: Conservation status and peak counts of wintering bird species	10
Table 3.2: Summary of wintering bird survey results (September – October)	15
Table 3.3: Summary of wintering bird survey results (November – December)	16
Table 3.4: Summary of wintering bird survey results (January – February)	17
Table 3.5. Summary of wintering bird survey results (March).	18
Table 4.1: Wintering bird species of conservation interest	21
Table 5.1: Thames Estuary & Marshes Qualifying Species	26
Table 5.2: Summary of waterbird counts (whole survey area)	27
Table 5.3: Maximum waterbird counts (Area 1a+1b+1c)	29
Table 5.4. Redshank distribution	37

List of Figures

Figure 1.1: Thurrock Flexible Generation Plant development zones	4
Figure 2.1: Winter bird survey compartments	
Figure 5.1: Avocet distribution.	
Figure 5.2: Curlew distribution	34
Figure 5.3: Dunlin distribution	36
Figure 5.4. Ringed plover distribution	39
Figure 5.5. Teal distribution	41

Summary

This appendix reports the survey methods, results, evaluation of intertidal wintering bird populations surveyed in Zone G and adjacent intertidal habitat, and initial impact assessment, for surveys undertaken between September 2019 and March 2020 inclusive.

Qualifications

This document has been prepared by Matthew Fasham, a Chartered Environmentalist and full Member of the Chartered Institute of Ecology and Environmental Management, who has fifteen years' experience of environmental impact assessment.

It has been checked by Mike Barker, BSc, MSc, a Chartered Environmentalist and Fellow of the Chartered Institute of Ecology and Environmental Management Director of Ecology at RPS who has 25 years' experience of environmental impact assessment.





1. Introduction

1.1 Background

- 1.1.1 Volume 3, Chapter 9: Onshore Ecology of the Environmental Statement (ES) for the Thurrock Flexible Generation Plant, and the Habitats Regulations Assessment Report (HRAR, application document A5.2), produced in 2019 and submitted in March 2020, assessed impacts on wintering birds using the foreshore in the vicinity of Zone G (see Figure 1.1 overleaf).
- 1.1.2 It is proposed to construct a causeway in the intertidal area of Zone G to deliver the gas engines to the main construction site in Zone A by barge. Due to the evolution of the project, and the timing of the addition of the causeway to the scheme, wintering bird surveys of the foreshore in the winter of 2018-2019 were not undertaken because at that time, the causeway option was not part of the proposed scheme.
- 1.1.3 Instead, analysis of the potential impact on wintering birds was undertaken using a review of previous surveys undertaken by RWE (2017-2018) and Bioscan (2016-2017), and also drew on the analysis and documentation submitted by Tilbury2 as part of the Examination for that project (see Volume 6, Appendix 9.1: Ecological desk study and surveys).
- 1.1.4 The RWE wintering bird survey report is included in Volume 6, Appendix 2: Third Party Surveys, and an overall summary and review of available data was conducted by Bioscan on behalf of Tilbury2 (Bioscan, 2018).
- 1.1.5 This review concluded that multiple surveys indicated sporadic to occasional use by low numbers of SPA species between London International Cruise Terminal and Coalhouse Point, with numbers generally lower at the west end of the survey area closest to the proposed causeway.
- 1.1.6 It was therefore concluded that the foreshore in the vicinity of Zone G was not used to any significant extent by significant numbers of wintering birds associated with the Thames Estuary & Marshes Special Protection Area (SPA) / Ramsar site.
- 1.1.7 This conclusion was accepted in the formal HRAR produced for Tilbury2.
- 1.1.8 However, the Thurrock Flexible Generation Plant project team took the decision to undertake a further round of surveys between September 2019 and March 2020 to ensure that a robust and up-to-date dataset of winter bird foreshore surveys was available, and to validate the conclusions of the analyses of previous survey data.

1.1.9 This Appendix presents the methods, results and <u>initial</u> evaluation of those surveys, <u>and identifies species requiring further assessment in the HRAR</u>.





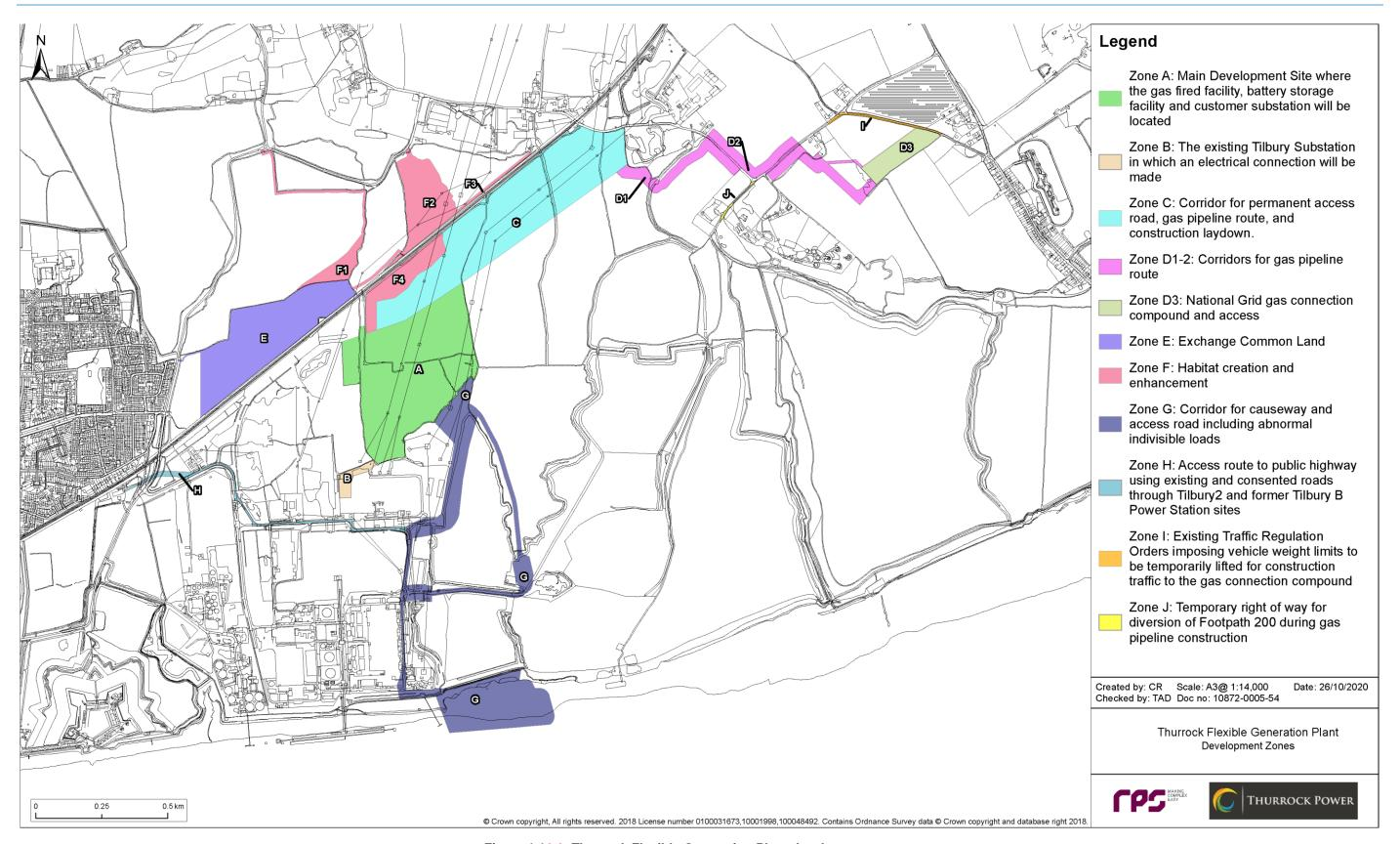


Figure 1.11.1: Thurrock Flexible Generation Plant development zones.





2. Methods

2.1 Survey methods

- 2.1.1 The aim of the intertidal survey was to undertake one survey at low tide and one survey at high tide each month. Each survey covered a six hour period (three hours either side of high/low tide).
- 2.1.2 For the purposes of the analysis, the tidal cycle is divided into two periods. The term 'low tide' is used to indicate the period three hours either side of low tide, 'high tide' the period three hours either side of high tide.
- 2.1.3 A total of 14 survey visits were undertaken between September 2019 and March 2020 to cover autumn passage and the winter period. The survey dates and tide details are tabulated in Table 2.1.

Table 2_12_1: Intertidal waterbird survey dates, tide times and observers

Date	Time of low tide	Tide Height (m)	Time of high tide	Tide Height (m)
17/09/19	09:55	0.9		
26/09/19			11:44	5.8
02/10/19	10:40	0.7		
09/10/19			10:46	5.3
19/11/19	11:15	1.1		
26/11/19			12:25	6.6
03/12/19	10:57	1.2		
12/12/19			12:55	6.4
09/01/20			11:48	6.1
16/01/20	11:18	0.4		
07/02/20			11:24	6.0
14/02/20	10:59	0.2		
09/03/20			12:50	6.7
16/03/20	11:36	0.9		

- 2.1.4 Observations during the survey were made from the sea wall and public footpath starting at the main jetty for old Tilbury Power Station and ending west of the old East Tilbury Radar Tower. The public footpath in general provided a suitable vantage point to observe all birds without causing undue disturbance. An experienced ornithologist, equipped with binoculars and telescope of appropriate magnification, walked slowly along the entire survey area on an hourly basis. The observer retraced their route of the first count during the second count, the procedure thereafter repeated for the remaining counts of the survey. As the site was a linear area with good visibility, birds could be observed from distance to avoid disturbance and minimise risk of double-counting.
- 2.1.5 The location and extent of flocks and individual waterbirds were recorded directly into ESRI Arcpad GIS Software on handheld PDA devices, with a 1:10,000 scale Ordnance Survey base map with the proposed development application boundary included. The distance from the recorder to birds was assessed through the use of landmarks present in the landscape and on the base map, which could be scaled as desired in the field. Birds were either plotted as individual counts at a location or as a flock, the extent of which could be plotted electronically directly onto the base map on the hand-held PDAs. The observers were proficient in the use of this method and equipment having undertaken such surveys on numerous occasions previously across the UK at coastal, estuarine and inland wetland sites. This is considered to be a robust and reliable method for recording birds and plotting their distribution.
- 2.1.6 The collected data, contained on flash memory cards, were then downloaded into ESRI ArcGIS software and distribution maps produced.
- 2.1.7 In addition to the waterbirds recorded along the intertidal areas, any observations of high tide wader roosts or raptors on the surrounding terrestrial areas were also recorded.
- 2.1.8 For the purposes of analysis, the survey area was divided up into three Areas, each of which was divided into three subzones (Figure 2.1). The Areas were defined as:
 - Area 1: Works area plus a 500m buffer (considered to be the zone within which impacts from construction or use of the causeway on birds is most likely to occur)
 - Areas 2 and 3: Equal-sized subsections of the remaining survey area east of Zone 1.
- 2.1.9 The subzones were defined as follows:
 - Subzone a: subtidal (below Mean Low Water)





- Subzone b: intertidal (between MLW and the sea wall / coast path)
- Subzone c: Terrestrial (landside of sea wall / coast path).
- 2.1.10 This gives a total of nine areas within which birds were counted. (In practice, the results use 8 zones as no birds were recorded in Zone 3c.)

2.1.7

2.2 Definitions

- 2.2.1 The definition of waterbirds used in this study is in accordance with the Ramsar convention upon which the SPA citation was based, i.e. "birds ecologically dependent on wetlands".
- 2.2.2 For the purposes of analysis of intertidal birds over winter, spring and autumn the term 'spring' is used to indicate the period March to May; 'autumn' to indicate the period of August to October and 'winter' November-February. Within this assessment, data has been collected between September 2019 and March 2020. The period of time between June and July is considered of low activity and usually left out when assessing activity on intertidal areas.

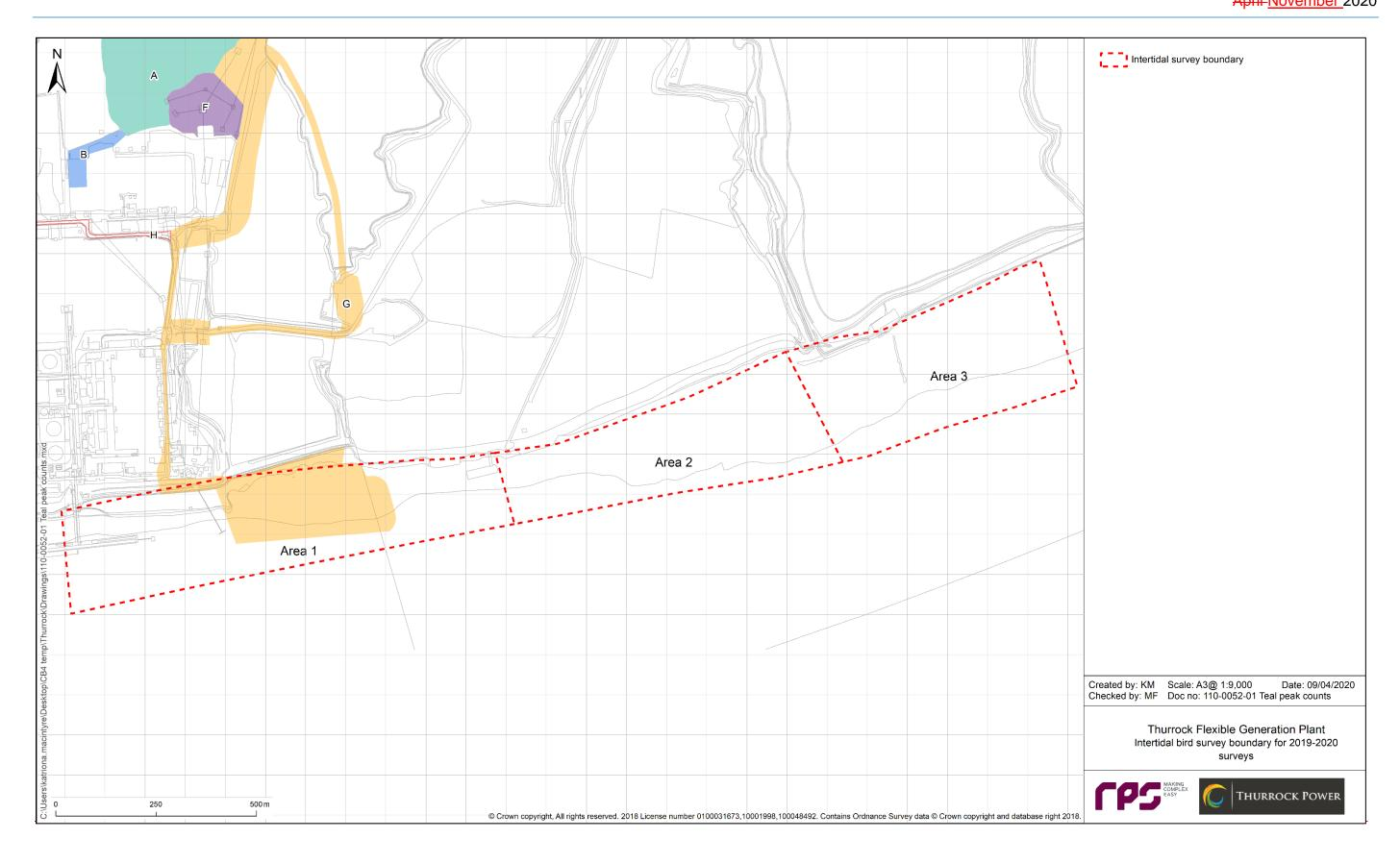
2.3 Assessment criteria

- 2.3.1 The assessment of the wintering bird community includes a focus on species that are afforded special statutory protection or those included on one, or more, of the lists of species of conservation interest. These include:
 - Species listed on Annex 1 of the EC Birds Directive (Directive 2009/147/EC);
 - Species included in the Birds of Conservation Concern (BoCC) Red and Amber Lists (Eaton et al 2015), and priority species within the UK Biodiversity Action Plan (UKBAP) (Anon, 2008) or Essex Local BAP species (EBAP, 2011); and
 - Those occurring in nationally, regionally or locally important numbers.
 - Annex 1 species are those for which the UK Government are required to take special measures, including the designation of Special Protection Areas, to ensure the survival and reproduction of these species throughout their area of distribution.
 - Species which are qualifying features of the Thames Estuary & Marshes SPA/Ramsar site.

- 2.3.2 The NERC list of Species of Principal Importance is used to guide decision-makers such as public bodies, including local and regional authorities, in implementing their duty under section 40 of the Natural Environment and Rural Communities Act 2006; under section 40 every public authority (e.g. a local authority or local planning authority) must, in exercising its functions, have regard, so far as is consistent with the proper exercise of those functions, to the purpose of conserving biodiversity. In addition, with regard to those species on the list of Species of Principal Importance prepared under section 41, the Secretary of State must:
 - "(a) take such steps as appear to the Secretary of State to be reasonably practicable to further the conservation of the living organisms and types of habitat included in any list published under this section", or
 - "(b) promote the taking by others of such steps."
- 2.3.3 Species listed on the BoCC Red List are those that have declined in numbers by 50% over the last 25 years, those that have shown an historical population decline between 1800 and 1995 and species that are of global conservation concern. The 67 species on the Red List are of the most urgent conservation concern.
- 2.3.4 Species listed on the BoCC Amber List, of which there are currently 96, include those that have shown a moderate decline in numbers (25%-49%) over the last 25 years and those with total populations of less than 300 breeding pairs. Also included are those species which represent a significant proportion (greater than 20%) of the European breeding or wintering population, those for which at least 50% of the British population is limited to 10 sites or less, and those of unfavourable conservation status in Europe.
- 2.3.5 The remaining species are placed on the Green List, indicating that they are of low conservation priority. These species still receive full protection through the provisions of the Wildlife and Countryside Act 1981, as amended.
- 2.3.6 The UKBAP was launched in 1994 and established a framework and criteria for identifying species and habitat types of conservation concern. From this list, action plans for priority species of conservation concern were published and have subsequently been amended and updated. Species listed as priority bird species on the Essex local BAP are also included as evaluation criteria.











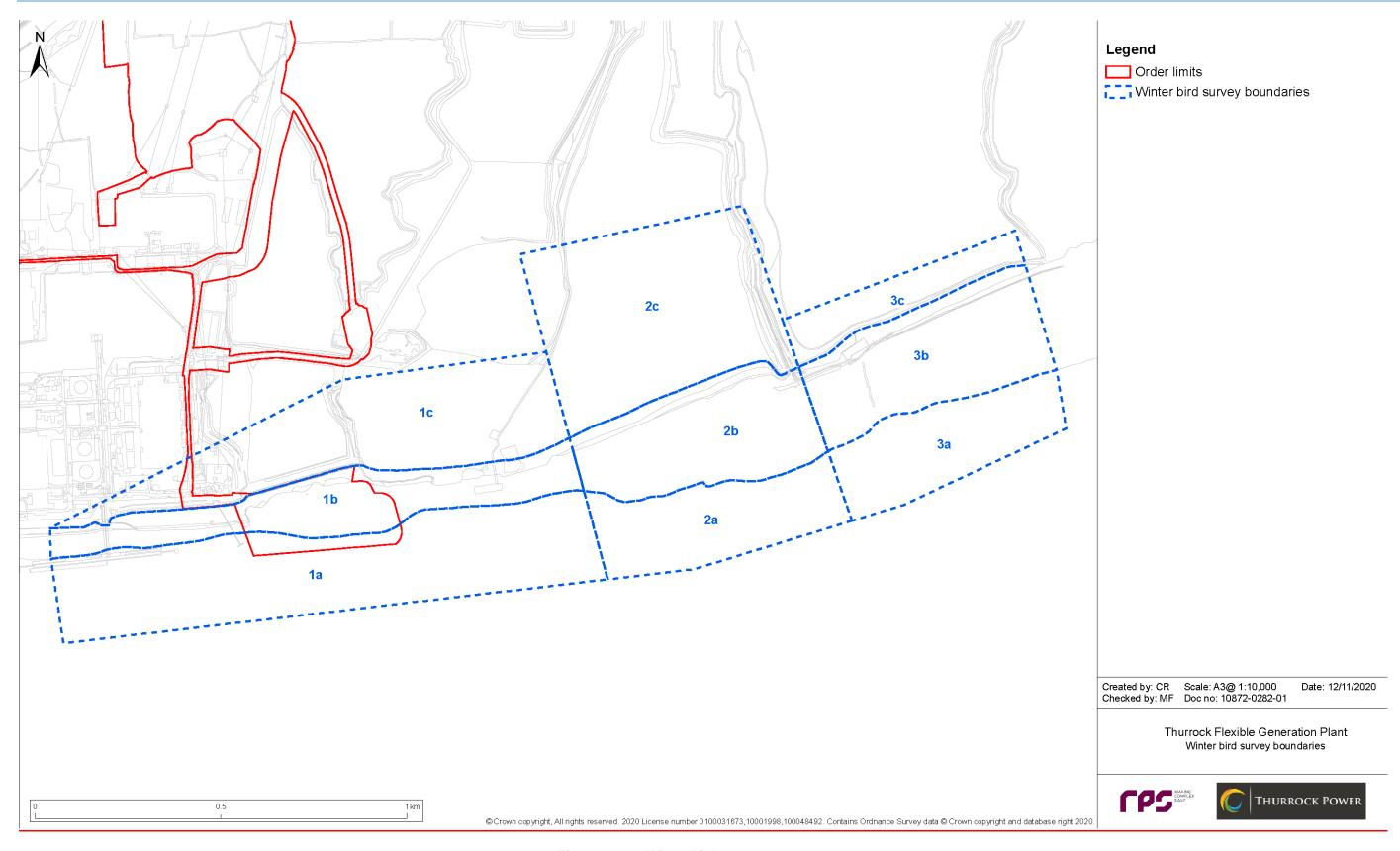


Figure 2.2.14: Winter bird survey compartments.





3. Results

A total of 29 bird species were recorded during the surveys. The peak count across the whole survey period for each species in each of the three-survey areas and peak counts across the combined survey area is provided in





- 3.1.1 Table 3.1, along with the conservation status of each species (as defined in Section 2.3) and an assessment of the county status of each species.
- 3.1.2 A summary of the results from the surveys, giving peak counts recorded on each survey visit in each of the three-eight survey areas is provided in Table 3.2 (September October), Table 3.3 (November-December), Table 3.4 (January February) and Table 3.5 (March).





Table 3_13.1: Conservation status and peak counts of wintering bird species

Cresies				P	eak count	September	r – March			Concernation Status	County Status
<u>Species</u>	<u>1a</u>	<u>1b</u>	<u>1c</u>	<u>2a</u>	<u>2b</u>	<u>2c</u>	<u>3a</u>	<u>3c</u>	Whole survey area	Conservation Status	County Status
Avocet		<u>49</u>			11			<u>15</u>	<u>49</u>	Qualifying species for Thames Estuary & Marshes SPA/Ramsar Sch1, BoCC Amber,	Increasing summer visitor, passage migrant and winter visitor.
Bar-tailed Godwit					<u>12</u>			<u>12</u>	<u>14</u>	BoCC Amber	Common passage migrant and winter visitor.
Black- headed Gull	<u>150</u>	240	<u>22</u>	<u>150</u>	372		<u>31</u>	<u>360</u>	903	BoCC Amber	Abundant resident and passage migrant.
Black-tailed Godwit		2			<u>12</u>			340	<u>340</u>	Qualifying species for Thames Estuary & Marshes SPA/Ramsar, Sch1, NERC SPI, BoCC Red, , UK BAP	Much increased passage migrant and winter visitor.
Canada Goose					<u>48</u>				<u>48</u>		Common resident, winter visitor and passage migrant.
Common Gull	<u>3</u>	<u>6</u>		<u>3</u>	<u>12</u>				<u>12</u>		An introduced resident with a stable breeding population.
Common Sandpiper		1							1	BoCC Amber	Common passage migrant and winter visitor.
Cormorant	2	2	<u>1</u>		<u>3</u>			2	<u>3</u>	BoCC Amber	Common passage migrant. A few winter.
Curlew		<u>27</u>	2	1	<u>21</u>		<u>1</u>	<u>5</u>	<u>29</u>	NERC SPI, BoCC Red, UK BAP	Common passage migrant and winter visitor.
<u>Dunlin</u>		124	1		<u>113</u>			<u>250</u>	<u>250</u>	Qualifying species for Thames Estuary & Marshes SPA/Ramsar BoCC Amber,	Very common passage migrant and winter visitor.
Gadwall	<u>11</u>	<u>11</u>			2			<u>3</u>	<u>16</u>	Annex 1	Rapidly increasing visitor at all seasons. First bred 2000.
Great Black- backed Gull	7			1	<u>5</u>		4	7	9	BoCC Amber	Slowly increasing winter visitor and passage migrant. Stable breeding population.
Green Sandpiper			<u>1</u>						1	BoCC Amber	Winter visitor and passage migrant. Small non-breeding population in summer
Grey Heron		1			1			1	2	Sch1, BoCC Amber	Common passage migrant and much increased winter visitor.
Grey Plover					2			<u>3</u>	<u>4</u>	BoCC Amber	Common winter visitor and passage migrant.
Herring Gull	1	<u>19</u>		<u>30</u>	101		<u>10</u>	<u>27</u>	<u>135</u>		Common resident, winter visitor and passage migrant.
Kingfisher		1							1	NERC SPI, BoCC Red, UK BAP	Common winter visitor and passage migrant. Breeds in small numbers.





Omerica				<u>P</u>	eak count	September	- March			Compounding Clatus	County Status
<u>Species</u>	<u>1a</u>	<u>1b</u>	<u>1c</u>	<u>2a</u>	<u>2b</u>	<u>2c</u>	<u>3a</u>	<u>3c</u>	Whole survey area	Conservation Status	County Status
Lapwing					<u>6</u>			<u>9</u>	9	Annex 1, Sch1, BoCC Amber	Resident and passage migrant.
Lesser Black- backed Gull		<u>2</u>		<u>1</u>	<u>11</u>		4	<u>6</u>	<u>17</u>	NERC SPI, BoCC Red, UK BAP	Declining breeding population. Numerous passage migrant and winter visitor.
Little Egret		2			1			1	2	BoCC Amber	Common passage migrant. Present all year. Breeds in small numbers, but increasing.
Mallard	<u>58</u>	<u>60</u>			<u>6</u>			<u>4</u>	<u>60</u>	BoCC Amber	Common and widespread resident, winter visitor and passage migrant.
Oystercatch er		<u>6</u>			<u>6</u>			<u>12</u>	<u>16</u>	BoCC Amber	Resident, passage migrant and winter visitor.
Redshank		<u>5</u>			10			<u>28</u>	38	Qualifying species for Thames Estuary & Marshes SPA/Ramsar BoCC Amber	Resident, passage migrant and winter visitor.
Ringed Plover		<u>65</u>	<u>25</u>		<u>54</u>	<u>17</u>			<u>65</u>	Qualifying species for Thames Estuary & Marshes SPA/Ramsar BoCC Red	Resident, passage migrant and winter visitor.
Shelduck	1	<u>8</u>		<u>0</u>	<u>26</u>		2	<u>25</u>	<u>37</u>	BoCC Amber	Locally common breeding species, numbers greatly augmented in winter.
<u>Teal</u>	<u>35</u>	<u>33</u>			<u>167</u>		<u>40</u>	<u>477</u>	<u>480</u>	BoCC Amber	Common winter visitor and passage migrant. Very scarce breeding species.
Turnstone								<u>1</u>	1	BoCC Amber	Passage migrant and winter visitor.
Wigeon		<u>6</u>		7	<u>24</u>		<u>13</u>	<u>31</u>	<u>32</u>	BoCC Amber	Common often ubundant, winter visitor and passage migrant. Erratic breeder.
Yellow- legged Gull	1	<u>3</u>			<u>3</u>		<u>12</u>	<u>3</u>	12	BoCC Amber	Late summer visitor to the Thames. Scarce elsewhere and at other times.





	Pea	k count Se	ptember –	March		
Species	Area 1	Area 2	Area 3	Whole survey area	Conservation Status	County Status
Avocet	44	5	15	44	Qualifying species for Thames Estuary & Marshes SPA/Ramsar Sch1, BoCC Amber,	Increasing summer visitor, passage migrant and winter visitor.
Bar-tailed Godwit	0	10	11	21	BoCC Amber	Common passage migrant and winter visitor.
Black- headed Gull	196	250	260	630	BoCC Amber	Abundant resident and passage migrant.
Black-tailed Gedwit	2	12	333	333	Qualifying species for Thames Estuary & Marshes SPA/Ramsar, Sch1, NERC SPI, BoCC Red, , UK BAP	Much increased passage migrant and winter visitor.
Cormorant	2	4	3	3		Common resident, winter visitor and passage migrant.
Canada Goose	0	48	θ	48		An introduced resident with a stable breeding population.
Common Gull	4	10	4	11	BeCC Amber	Common passage migrant and winter visitor.
Common Sandpiper	4	θ	θ	4	BoCC Amber	Common passage migrant. A few winter.
Curlew	27	19	3	31	NERC SPI, BoCC Red, UK BAP	Common passage migrant and winter visitor.
Dunlin	124	41	250	255	Qualifying species for Thames Estuary & Marshes SPA/Ramsar BoCC Amber,	Very common passage migrant and winter visitor.
Little Egret	4	4	4	2	Annex 1	Rapidly increasing visitor at all seasons. First bred 2000.





	Pea	k count Se	eptember –	March		
Species	Area 1	Area 2	Area 3	Whole survey area	Conservation Status	County Status
Gadwall	9	2	3	14	BeCC Amber	Slowly increasing winter visitor and passage migrant. Stable breeding population.
Great Black- backed Gull	4	7	7	14	BoCC Amber	Winter visitor and passage migrant. Small non-breeding population in summer
Green Sandpiper	4	4	0	4	Sch1, BoCC Amber	Common passage migrant and much increased winter visitor.
Grey Plover	θ	2	3	4	BoCC Amber	Common winter visitor and passage migrant.
Grey Heron	4	4	4	3		Common resident, winter visitor and passage migrant.
Herring Gull	16	50	14	71	NERC SPI, BoCC Red, UK BAP	Common winter visitor and passage migrant. Breeds in small numbers.
Kingfisher	4	θ	θ	4	Annex 1, Sch1, BoCC Amber	Resident and passage migrant.
Lapwing	θ	6	9	12	NERC SPI, BoCC Red, UK BAP	Declining breeding population. Numerous passage migrant and winter visitor.
Lesser Black- backed Gull	2	7	4	10	BeCC Amber	Common passage migrant. Present all year. Breeds in small numbers, but increasing.
Mallard	60	6	3	61	BeCC Amber	Common and widespread resident, winter visitor and passage migrant.
Oystercatche f	2	3	5	9	BeCC Amber	Resident, passage migrant and winter visitor.





	Pea	k count Se	ptember -	March		
Species	Area 1	Area 2	Area 3	Whole survey area	Conservation Status	County Status
Redshank	3	4	20	26	Qualifying species for Thames Estuary & Marshes SPA/Ramsar BoCC Amber	Resident, passage migrant and winter visitor.
Ringed Plover	23	25	θ	48	Qualifying species for Thames Estuary & Marshes SPA/Ramsar BoCC Red	Resident, passage migrant and winter visitor.
Shelduck	4	17	15	32	BoCC Amber	Locally common breeding species, numbers greatly augmented in winter.
Teal	46	145	350	433	BoCC Amber	Common winter visitor and passage migrant. Very scarce breeding species.
Turnstone	θ	θ	4	4	BoCC Amber	Passage migrant and winter visitor.
Wigeon	0	16	2 4	34	BoCC Amber	Common often ubundant, winter visitor and passage migrant. Erratic breeder.
Yellow- legged Gull	3	2	12	12	BoCC Amber	Late summer visitor to the Thames. Scarce elsewhere and at other times.





Table 3_23.2: Summary of wintering bird survey results (September - October).

									ı					N	laximun	n count l	by surve	ey sectio	<u>n</u>						_							
							1					l			1								1					1				
<u>Species</u>	<u>1a</u>	<u>1b</u>	<u>1c</u>	<u>2a</u>	<u>2b</u>	<u>2c</u>	<u>3a</u>	<u>3b</u>	<u>1a</u>	<u>1b</u>	<u>1c</u>	<u>2a</u>	<u>2b</u>	<u>2c</u>	<u>3a</u>	<u>3b</u>	<u>1a</u>	<u>1b</u>	<u>1c</u>	<u>2a</u>	<u>2b</u>	<u>2c</u>	<u>3a</u>	<u>3b</u>	<u>1a</u>	<u>1b</u>	<u>1c</u>	<u>2a</u>	<u>2b</u>	<u>2c</u>	<u>3a</u>	<u>3b</u>
Avocet																1																
Bar-tailed Godwit																					<u>1</u>			<u>2</u>								
Black-headed Gull	<u>13</u>	<u>240</u>		<u>150</u>	<u>249</u>			<u>360</u>	<u>27</u>	<u>154</u>	<u>22</u>		<u>9</u>			<u>4</u>	<u>47</u>	<u>147</u>		<u>9</u>	<u>159</u>			<u>81</u>	<u>63</u>	<u>98</u>			<u>1</u>			<u>3</u>
Black-tailed Godwit		<u>2</u>			2			1																<u>5</u>								
Canada Goose					<u>48</u>																											
Common Gull																		<u>1</u>			<u>4</u>											
Common Sandpiper										<u>1</u>																						
<u>Cormorant</u>					<u>2</u>			<u>2</u>									<u>1</u>									<u>2</u>						
Curlew		<u>2</u>			<u>2</u>			4		<u>22</u>	<u>2</u>		1			<u>2</u>		<u>19</u>			<u>7</u>			<u>3</u>		<u>27</u>			<u>1</u>			<u>3</u>
<u>Dunlin</u>					<u>65</u>					<u>10</u>			<u>10</u>													<u>7</u>			<u>7</u>			
<u>Gadwall</u>																																
Great Black-backed Gull				<u>1</u>	<u>5</u>																			<u>1</u>								
Green Sandpiper																																
Grey Heron																																
Grey Plover																																
Herring Gull		<u>1</u>		<u>30</u>	<u>23</u>		<u>10</u>	<u>14</u>		<u>1</u>			<u>1</u>			<u>1</u>		<u>9</u>		<u>12</u>	<u>101</u>		<u>3</u>	<u>27</u>								
<u>Kingfisher</u>																																
Lapwing																																
Lesser Black-backed Gull					<u>11</u>			<u>6</u>										<u>2</u>		1	<u>4</u>			<u>2</u>								
Little Egret		<u>1</u>			<u>1</u>			<u>1</u>										<u>1</u>			1			<u>1</u>								
Mallard	<u>58</u>	<u>60</u>						<u>1</u>		<u>15</u>							32	<u>13</u>			<u>3</u>				4	<u>24</u>						
<u>Oystercatcher</u>																									_							
Redshank								1																1								
Ringed Plover					<u>12</u>			_		65			<u>54</u>								1			_		6			<u>23</u>			
Shelduck																										_						
Teal																																
Turnstone																																
Wigeon																																
Yellow-legged Gull		2														1		3			3			3	4							





<u>Table 3.3: Summary of wintering bird survey results (November – December).</u>

														<u>N</u>	laximun	n count	by surve	y sectio	<u>on</u>													
				<u>19/</u>	11/29							<u>26/</u> 1	1/19							03/1	2/19							<u>12/1</u>	2/19			
Species	<u>1a</u>	<u>1b</u>	<u>1c</u>	<u>2a</u>	<u>2b</u>	<u>2c</u>	<u>3a</u>	<u>3b</u>	<u>1a</u>	<u>1b</u>	<u>1c</u>	<u>2a</u>	<u>2b</u>	<u>2c</u>	<u>3a</u>	<u>3b</u>	<u>1a</u>	<u>1b</u>	<u>1c</u>	<u>2a</u>	<u>2b</u>	<u>2c</u>	<u>3a</u>	<u>3b</u>	<u>1a</u>	<u>1b</u>	<u>1c</u>	<u>2a</u>	<u>2b</u>	<u>2c</u>	<u>3a</u>	<u>3b</u>
Avocet		<u>23</u>						<u>2</u>		<u>44</u>								<u>49</u>			<u>2</u>					<u>16</u>						
Bar-tailed Godwit					<u>12</u>			<u>8</u>													<u>10</u>			<u>12</u>							<u> </u>	
Black-headed Gull		<u>85</u>			<u>372</u>		<u>1</u>	<u>220</u>	<u>12</u>	<u>21</u>			<u>6</u>				<u>3</u>	<u>44</u>		<u>2</u>	<u>162</u>		<u>30</u>	<u>133</u>		<u>100</u>						
Black-tailed Godwit		<u>1</u>			<u>4</u>			<u>9</u>																<u>3</u>					<u>12</u>		<u> </u>	
Canada Goose																															<u> </u>	
Common Gull	<u>1</u>				<u>2</u>												<u>1</u>	<u>2</u>			<u>3</u>										<u> </u>	
Common Sandpiper																																
Cormorant	<u>1</u>				<u>1</u>			<u>1</u>		<u>1</u>							<u>1</u>								<u>1</u>				<u>1</u>			
Curlew		<u>17</u>			<u>21</u>			<u>5</u>		<u>7</u>						<u>1</u>		<u>13</u>			<u>21</u>		<u>1</u>	<u>5</u>		<u>2</u>			<u>1</u>			
<u>Dunlin</u>					<u>113</u>			<u>250</u>																<u>90</u>		<u>124</u>					<u> </u>	
<u>Gadwall</u>																									<u>11</u>	<u>1</u>						
Great Black-backed Gull	<u>1</u>			<u>1</u>	<u>2</u>				<u>1</u>												<u>1</u>			<u>1</u>								
Green Sandpiper			<u>1</u>																													
Grey Heron		<u>1</u>			<u>1</u>			<u>1</u>										<u>1</u>			<u>1</u>			<u>1</u>							<u> </u>	
Grey Plover					<u>2</u>			<u>3</u>																<u>3</u>								
Herring Gull		<u>5</u>			<u>14</u>			<u>4</u>										<u>19</u>		<u>2</u>	<u>28</u>			<u>5</u>								
Kingfisher		<u>1</u>																													<u> </u>	
Lapwing					<u>6</u>			<u>6</u>																<u>9</u>								
Lesser Black-backed Gull					<u>1</u>																											
<u>Little Egret</u>		<u>2</u>			<u>1</u>					<u>1</u>											1										<u> </u>	
Mallard	<u>3</u>	<u>25</u>			<u>6</u>			<u>4</u>	<u>5</u>	<u>21</u>								<u>35</u>			<u>4</u>			<u>3</u>	<u>16</u>	<u>12</u>						
<u>Oystercatcher</u>																																
Redshank		<u>3</u>			<u>6</u>			<u>28</u>										<u>5</u>			<u>10</u>			<u>26</u>		<u>3</u>			<u>4</u>			
Ringed Plover																					<u>6</u>										<u> </u>	
Shelduck					<u>26</u>			<u>25</u>					1											<u>12</u>							<u> </u>	
<u>Teal</u>	<u>5</u>	<u>4</u>			<u>84</u>			229		<u>4</u>			<u>19</u>			<u>19</u>		<u>15</u>			<u>99</u>			<u>477</u>	<u>5</u>	<u>5</u>			<u>89</u>		<u></u>	<u>4</u>
<u>Turnstone</u>																								1							<u> </u>	
Wigeon					<u>10</u>			<u>31</u>					<u>8</u>			<u>10</u>		<u>6</u>			<u>3</u>			<u>23</u>							<u> </u>	
Yellow-legged Gull										<u>1</u>											<u>1</u>										<u> </u>	





Table 3.4: Summary of wintering bird survey results (January – February).

														<u>N</u>	laximun	n count	by surve	ey sectio	<u>on</u>													
				<u>09/</u>	01/20							<u>16/0</u>	01/20							07/0	02/20		_					14/0	2/20			
<u>Species</u>	<u>1a</u>	<u>1b</u>	<u>1c</u>	<u>2a</u>	<u>2b</u>	<u>2c</u>	<u>3a</u>	<u>3b</u>	<u>1a</u>	<u>1b</u>	<u>1c</u>	<u>2a</u>	<u>2b</u>	<u>2c</u>	<u>3a</u>	<u>3b</u>	<u>1a</u>	<u>1b</u>	<u>1c</u>	<u>2a</u>	<u>2b</u>	<u>2c</u>	<u>3a</u>	<u>3b</u>	<u>1a</u>	<u>1b</u>	<u>1c</u>	<u>2a</u>	<u>2b</u>	<u>2c</u>	<u>3a</u>	<u>3b</u>
Avocet		<u>13</u>								<u>9</u>								<u>7</u>			1					<u>12</u>			<u>11</u>			<u>3</u>
Bar-tailed Godwit																																
Black-headed Gull		<u>150</u>			<u>3</u>				<u>150</u>	<u>167</u>		<u>15</u>	<u>361</u>		<u>30</u>	<u>253</u>	<u>34</u>	<u>119</u>			1				9	<u>100</u>		<u>0</u>	<u>127</u>		<u>20</u>	<u>266</u>
Black-tailed Godwit																																
Canada Goose																																
Common Gull									<u>3</u>			<u>3</u>	<u>7</u>					1								<u>6</u>			<u>12</u>			
Common Sandpiper																																
<u>Cormorant</u>					<u>3</u>				<u>2</u>									1									1					
Curlew					1					<u>2</u>		1	<u>6</u>			<u>5</u>		<u>1</u>			<u>2</u>					<u>1</u>			<u>10</u>			<u>4</u>
<u>Dunlin</u>																										<u>1</u>	1		1			
Gadwall		<u>10</u>															<u>4</u>	<u>11</u>			<u>2</u>			<u>3</u>								
Great Black-backed Gull									<u>7</u>				<u>5</u>			<u>7</u>													1		<u>4</u>	1
Green Sandpiper																			<u>1</u>													
Grey Heron										<u>1</u>																						
Grey Plover																																
Herring Gull		<u>2</u>							<u>1</u>			<u>2</u>	<u>4</u>			<u>4</u>		1											<u>2</u>		<u>1</u>	<u>3</u>
Kingfisher																																
Lapwing																																
Lesser Black-backed Gull																													<u>1</u>		<u>2</u>	<u>2</u>
<u>Little Egret</u>		<u>1</u>																														
<u>Mallard</u>		<u>40</u>			<u>2</u>				<u>12</u>	<u>11</u>							<u>20</u>	<u>40</u>			<u>5</u>					<u>4</u>			<u>1</u>			
<u>Oystercatcher</u>													<u>2</u>					<u>4</u>			<u>1</u>					<u>3</u>			<u>3</u>			<u>6</u>
Redshank																1																
Ringed Plover																					<u>18</u>					<u>24</u>	<u>25</u>		<u>25</u>			
Shelduck					<u>2</u>					<u>8</u>			<u>12</u>			<u>4</u>	1	<u>4</u>		<u>0</u>	<u>14</u>		<u>2</u>	<u>2</u>		<u>2</u>			<u>17</u>			<u>25</u>
Teal	<u>6</u>	<u>25</u>			<u>95</u>			<u>250</u>	<u>30</u>	<u>28</u>			<u>3</u>			<u>439</u>	<u>35</u>	<u>33</u>			<u>167</u>			<u>279</u>	2	<u>11</u>			<u>5</u>			<u>295</u>
<u>Turnstone</u>																																
<u>Wigeon</u>															<u>13</u>	<u>17</u>					<u>24</u>			<u>16</u>				<u>7</u>	<u>6</u>			<u>6</u>
Yellow-legged Gull																													<u>1</u>		<u>12</u>	<u>0</u>





Table 3.5. Summary of wintering bird survey results (March).

		Maximum count by survey section														
				09/0	03/20							<u>16/0</u>	<u> 3/20</u>			
Species	<u>1a</u>	<u>1b</u>	<u>1c</u>	<u>2a</u>	<u>2b</u>	<u>2c</u>	<u>3a</u>	<u>3b</u>	<u>1a</u>	<u>1b</u>	<u>1c</u>	<u>2a</u>	<u>2b</u>	<u>2c</u>	<u>3a</u>	<u>3b</u>
Avocet		<u>6</u>						<u>15</u>		<u>23</u>						
Bar-tailed Godwit								<u>1</u>								
Black-headed Gull	<u>16</u>	<u>202</u>		<u>15</u>	<u>181</u>		<u>31</u>	<u>97</u>	<u>13</u>	<u>126</u>			<u>18</u>			
Black-tailed Godwit								<u>340</u>								
Canada Goose																
Common Gull	<u>1</u>				<u>1</u>											
Common Sandpiper																
Cormorant	<u>1</u>								<u>1</u>							<u>1</u>
Curlew				<u>1</u>			1	<u>1</u>								
<u>Dunlin</u>																
Gadwall																
Great Black-backed Gull																
Green Sandpiper																
Grey Heron																
Grey Plover																
Herring Gull					<u>10</u>			<u>6</u>								
<u>Kingfisher</u>																
Lapwing																
Lesser Black-backed Gull					<u>2</u>		<u>4</u>									
Little Egret																
<u>Mallard</u>					<u>2</u>			<u>2</u>		<u>3</u>						
<u>Oystercatcher</u>		<u>6</u>			<u>6</u>			<u>12</u>		<u>6</u>			<u>3</u>			
Redshank													<u>3</u>			
Ringed Plover		<u>2</u>			<u>4</u>						<u>19</u>		<u>2</u>	<u>17</u>		
Shelduck					<u>4</u>			<u>11</u>								
<u>Teal</u>		<u>15</u>			<u>22</u>		<u>40</u>	<u>106</u>	<u>10</u>	<u>20</u>			<u>23</u>			<u>2</u>
<u>Turnstone</u>																
<u>Wigeon</u>							<u>11</u>	<u>30</u>					<u>12</u>			1
Yellow-legged Gull																





																		M	aximum	count k	by surve	y section																	
Species	4	7/09/20)19	2	26/09/201	9	02	2/10/20	19	09	9/10/2019	4	9/11/20)19	2	6/11/20	19	03	3 /12/201	19	42	/12/2019		09/	/01/2020	4	16/01/20	020	0	7/02/20:	20	4-	4/02/202	:0	09)/03/202	20	46	6/03/2020
	4	2	3	4	2	3	4	2	3	4	2 3	4	2	3	4	2	3	4	2	3	4	2 3	3	4	2 3	4	2	3	4	2	3	4	2	3	4	2	3	4	2 3
Avocet						4						22		2	44			42	2		14			7		9			3	4		7	5	3	6		15	21	
Bar-tailed Godwit								4	2				8	7					10	11																	4		
Black-headed Gull	150	220	260	12	9	3	80	74	60	120	4 2	16	250	200	21	5		25	150	80	78			85	3	125	250	250	116	4		85	75	250	196	140	60	99	18
Black-tailed Godwit	2		2						5			4	2	7						3		12															333		
Cormorant		4	4				4			2		4	4	4	4			4			4	4			3	2				4			4		4			4	4
Canada Goose		48																																					
Common Gull							4	4	4				2						3								4		4				10	4	4	4			
Common Sandpiper				4																																			
Curlew	2	4	2	2	4	2	14	5	2	27	4 3	17	12	4	6		4	44	19	4	2	4			4	2	4	2	4	2		4	4	2			4		
Dunlin		41			10						7		5	250						90	124											4	4						
Little Egret		4	4					4	4			4	4		4				4					4															
Gadwall																					7			6					9	2	3								
Great Black- backed gull		5							4			4	2		4				4	4							7	7					4	4					
Green Sandpiper												4																		4									
Grey Plover													2	2						3																			
Grey Heron												4	4	4				4	4	4						4	4												
Herring Gull	4	30	14	4	4	4	9	50	12				7	4				16	30	4				2			2	4	4				2	2		10	4		
Kingfisher												4																											
Lapwing													6	6						9																			
Lesser Black- backed gull		7	3				2	3	2				4																				4	2		4	4		
Mallard	60		4	5			22	3		2 4		25	6	2	21			33	4	3	10	4		30	2	13			32	4		4	4			2	2	3	
Oystercatcher																											2		2	4		2	2	4	2	<u>2</u>	5	<u>2</u>	3
Redshank			1						4			2	3	17				3	3	20	2	4						4											3
Ringed Plover		12			2			1			23								6											18		2 3	25			4		18	17
Shelduck													6	15		4				12					2	4	12	4	3	10	2	2	17	13		2	8		
Teal												4	60	136	3	19	19	14	40	350	5	52 4	1	16	95 250	46		240	38	145	250	11	3	201	8	16	70	20	23 2
Turnstone																				4																			
Wigeon													10	<u>2</u> 4		8	10		6	23								20		16	10		7	6			18		13
Yellow-legged Gull	4					4	3	2	2	4					4				4															12					





4. Evaluation

4.1 Species of conservation interest

4.1.1 Twenty-six of the 29 species recorded during the survey qualify as being of 'conservation interest' by meeting one, or more, of the criteria listed under Section 2.3.

Specially protected species

- 4.1.2 Two species afforded special protection due to their inclusion on Annex 1 of the EU Birds Directive were recorded during the survey: Little Egret and Kingfisher.
- 4.1.3 Four of the species are protected under the Wildlife and Countryside Act 1981, namely Avocet, Black-tailed Godwit, Green Sandpiper and Kingfisher.

Species of principal importance

4.1.4 Four species recorded as wintering within the survey area, Black-tailed Godwit, Curlew, Herring Gull and Lapwing, are listed in Section 41 of the NERC Act 2006 as being of principal importance for the conservation of biodiversity in England.

Species of Conservation Concern

- 4.1.5 Five species recorded during the survey are included on the BoCC Red List. The species and reasons for Red list status are given below:
 - Black-tailed Godwit moderate breeding population decline over 25 years (- 35%); and is Threatened in Europe (Vulnerable).
 - Curlew moderate breeding population decline over 25 years (-49%) and severe longer term (-62%); and is Threatened in Europe (Vulnerable).
 - Herring Gull severe breeding population decline over 25 years (-60%); and severe non-breeding population decline over 25 years (-53-60%).
 - Lapwing severe breeding population decline over 25 years (-57%) and the longer term (-63%); and is Threatened in Europe (Vulnerable).
 - Ringed Plover moderate breeding decline over 25 years (-37%); and severe non-breeding decline (-52%) over the last 25 years.
- 4.1.6 Twenty species recorded during the survey are included on the BoCC Amber List. The species and reasons for Amber list status are given below:
 - Avocet UK non-breeding population is of international importance.
 - Bar-tailed Godwit UK non-breeding population is of international importance.

- Common Sandpiper moderate breeding population decline over 25 years (-45%).
- Dunlin moderate long-term non-breeding population decline over long term (-49%); and moderate breeding range decline over last 25 years (-27%).
- Gadwall UK non-breeding population is of international importance.
- Greater Black-backed Gull moderate breeding population long term decline (-29%); and non-breeding population decline over last 25 years (33 to -58%).
- Green Sandpiper very rare breeding species in UK 1-3 pairs.
- Grey Plover UK non-breeding population is of international importance.
- Lesser Black-backed Gull UK non-breeding population is of international importance.
- Oystercatcher UK non-breeding population is of international importance; and is Threatened in Europe (Vulnerable).
- Redshank moderate breeding population decline over last 25 years (-44%); and non-breeding decline (-32%).
- Mallard moderate non-breeding population decline over 25 years (-38%).
- Black-headed Gull moderate non-breeding population decline over 25 years (-33% to -41%).
- Common Gull UK non-breeding population is of international importance.
- Kingfisher Threatened in Europe (Vulnerable).
- Shelduck moderate breeding population decline; and UK non-breeding population of international importance.
- Teal UK non-breeding population is of international importance.
- Turnstone moderate none-breeding population decline over last 25 years.
- Wigeon UK non-breeding population is of international importance.
- Yellow legged Gull very rare breeding species in UK 1-4 pairs.
- 4.1.7 Four species are listed as a priority species in the UK Biodiversity Action Plan.
- 4.1.8 No species are listed as priority species in the Essex Biodiversity Action Plan.

Geographical importance

- 4.1.9 The following geographical frames of reference and selection criteria, based on the Guidelines for Ecological Impact Assessment in the United Kingdom (CIEEM, 2019), are used to ascribe nature conservation value or potential value to the bird populations within the survey area.
 - International importance a species which is cited as part of the designated interest of a SPA *and* occurs in internationally or nationally important numbers.
 - National importance a species which is cited as part of the designated interest of a SSSI and occurs in nationally important numbers.





- Regional importance NERC Species of Principal Importance, BoCC Red List species or UK BAP Priority species that regularly occur in regionally important numbers.
- County importance NERC Species of Principal Importance, BoCC Red List species, UK or BAP Priority Species that regularly occur in numbers that are important on a county basis.
- Local importance NERC Species of Principal Importance, BoCC Red or Amber List species, UK or BAP Priority Species which occur regularly in locally sustainable populations.
- Site all common and widespread species.
- 4.1.10 The number of birds recorded during survey is compared to the species national wintering population estimate and county status. National winter population estimates are derived from Musgrove, et al. (2013). County wintering population estimates are not available, therefore a descriptive status derived from the Essex Bird List (Essex Birdwatching Society, 2019) has been used in this evaluation. No regional (south-east England) or local population estimates are available for the species concerned to enable comparative quantification of the population at these geographic levels; as a result, professional judgment and comparisons with population estimates at higher geographical levels have been used to inform this evaluation.
- 4.1.11 Table 4<u>.</u>1 summarises the maximum counts of species of conservation interest recorded in Survey Area<u>s</u> 1<u>a-c</u> (<u>the works area and a 500m buffer within which where</u> impacts from causeway construction and use are most likely) and across the whole survey area, the national population estimate and county status, for these species and the geographical importance of the populations within the survey area as derived from the criteria outlined above.

Table 4.14.1: Wintering bird species of conservation interest

Species	Maximum Count (area <u>s</u> <u>1a-c</u> A)	Maximum count (whole survey area)	UK wintering population	County status	Geographical importance
<u>Avocet</u> Avocet	<u>49</u> 44	<u>49</u> 44	9,500	Increasing summer visiter, passage migrant and winter visitor.	Local
Bar-tailed GodwitBar-tailed Godwit	<u>0</u> 0	<u>1421</u>	41,000	Common passage migrant and winter visitor.	Local

Species	Maximum Count (area <u>s</u> <u>1a-c</u> A)	Maximum count (whole survey area)	UK wintering population	County status	Geographical importance
Black-headed GullBlack- headed Gull	<u>240196</u>	<u>903630</u>	2.2 million	Abundant resident and passage migrant.	Local
Black-tailed GodwitBlack- tailed Godwit	<u>2</u> 2	<u>340</u> 333	44,000	Much increased passage migrant and winter visitor. A few usually summer.	Local
Common GullCommon Gull	<u>6</u> 4	<u>12</u> 11	710,000	Common passage migrant and winter visitor.	Negligible
Common SandpiperComm on Sandpiper	<u>1</u> 4	<u>1</u> 4	890	Common passage migrant. A few winter.	Negligible
<u>Curlew</u> Curlew	<u>2727</u>	<u>29</u> 31	150,000	Common passage migrant and winter visitor.	Local
<u>Dunlin</u> Dunlin	<u>124124</u>	<u>250</u> 255	360,000	Very common passage migrant and winter visitor.	Local
<u>Gadwall</u> Gadwall	<u>119</u>	<u>16</u> 14	25,000	Slowly increasing winter visitor and passage migrant. Stable breeding population.	Local
Great Black- backed GullGreater Black-backed Gull	<u>7</u> 4	<u>9</u> 14	77,000	Winter visitor and passage migrant. Small non-breeding population in summer.	Negligible
<u>Green</u> <u>Sandpiper</u> Green Sandpiper	<u>1</u> 4	<u>1</u> 4	910	Common passage migrant and much increased winter visitor.	Local
<u>Grey Plover</u> Grey Plover	<u>0</u> 0	<u>4</u> 4	43,000	Common winter visiter and and passage migrant.	Negligible





Species	Maximum Count (area <u>s</u> <u>1a-c</u> A)	Maximum count (whole survey area)	UK wintering population	County status	Geographical importance
Herring GullHerring Gull	<u>19</u> 16	<u>135</u> 74	730,000	Common winter visitor and passage migrant. Breeds in small numbers.	Negligible
KingfisherKingfis	<u>1</u> 4	<u>1</u> 4	12,800	Resident and passage migrant.	Negligible
<u>Lapwing</u> Lapwing	<u>0</u> 0	<u>9</u> 12	650,000	Declining breeding population. Numerous passage migrant and winter visitor.	Negligible
Lesser Black- backed GullLesser Black-backed Gull	<u>2</u> 2	<u>1740</u>	130,000	Common passage migrant. Present all year. Breeds in small numbers, but increasing.	Negligible
Little EgretLittle Egret	<u>2</u> 4	<u>2</u> 2	6,500	Rapidly increasing visitor at all seasons. First bred 2000.	Negligible
<u>Mallard</u> Mallard	<u>60</u> 60	<u>60</u> 61	710,000	Common and widespread resident, winter visitor and passage migrant.	Local
OystercatcherOy stercatcher	<u>6</u> 2	<u>16</u> 9	340,000	Resident, passage migrant and winter visitor.	Negligible
RedshankRedsh ank	<u>5</u> 3	<u>38</u> 26	130,000	Resident, passage migrant and winter visitor.	Negligible
Ringed PloverRinged Plover	<u>6523</u>	<u>65</u> 4 8	36,000	Resident, passage migrant and winter visiter.	Local
<u>Shelduck</u> Sheldu ck	<u>8</u> 4	<u>3732</u>	66,000	Locally common breeding species, numbers greatly augmented in winter.	Negligible
<u>Teal</u> Teal	<u>46</u> 4 6	<u>480</u> 4 33	194,000	Common winter visitor and passage migrant. Very scarce breeding species.	Local

Species	Maximum Count (area <u>s</u> <u>1a-c</u> A)	Maximum count (whole survey area)	UK wintering population	County status	Geographical importance
Turnstone Turnst	<u>0</u> 0	<u>1</u> 4	51,000	Passage migrant and winter visitor.	Negligible
<u>Wigeon</u> Wigeon	<u>6</u> 9	<u>32</u> 34	450,000	Common often abundant, winter visitor and passage migrant. Erratic breeder.	Negligible
Yellow-legged GullYellow- legged Gull	<u>3</u> 3	<u>1242</u>	1100	Late summer visitor to the Thames. Scarce elsewhere and at other times.	





5. Initial assessment of potential impacts on wintering bird species

5.1 Species excluded from further analysis

- 5.1.1 Species which are either not of conservation interest, not present in Survey Area 1 (where impacts from construction or use are most likely to occur) or present across the whole survey area but in very low numbers, are not considered further in terms of potential impacts.
- 5.1.2 Species **excluded** from assessment on this basis are:
 - Bar-tailed Godwit
 - Cormorant
 - Canada Goose
 - Common Gull
 - Common Sandpiper
 - Little Egret
 - Gadwall
 - Great Black-backed Gull
 - Green Sandpiper
 - Grey Plover
 - Grey Heron
 - Herring Gull
 - Kingfisher
 - Lapwing
 - Lesser Black-backed Gull
 - Mallard
 - Oystercatcher
 - Redshank (although this species is discussed as part of the assessment of impacts on qualifying species of the Thames Estuary & Marshes SPA)
 - Shelduck
 - Turnstone
 - Wigeon
 - Yellow-legged Gull

5.2 Species included for further analysis

- 5.2.1 The following species accounts relate to the species present within the survey area that are regarded as being of conservation interest and present in non-negligible numbers across the survey area as a whole.
- 5.2.2 Figures showing distributions of the species across the survey area are provided for waterbird species that were present in non-negligible numbers within Area 1, or recorded regularly across the survey area. Bird numbers on figures are displayed either as point counts (with size of dot indicating size of count), or as 'rafts', where an ellipse containing a particular number of birds was drawn during surveys. Therefore, the figure keys contain both methods of displaying bird count and location, and not every figure contains all dot sizes shown in the key.

Avocet

- 5.2.3 Across the whole survey area, a maximum count of 494 Avocets was recorded on 26/11/19 and 03/12/19, with a maximum count of 44 from 26/11/19. Counts from January mid February onwards were generally lower (between 7-135), increasing again from mid February onwards to with the exception of March when counts across the whole survey area increased to 21 ranged from 21-26. The March counts are likely to have been boosted by Avocets on passage, and therefore the peak months for wintering Avocet on the survey area are November and December.
- 5.2.4 No Avocets were recorded <u>from Zone 1</u> in September or October. The peak counts of Avocet in Area 1 were 44 in November and 4<u>9</u>2 in December, indicating that across the survey area as a whole, Area 1 was most favoured by Avocet.
- 5.2.5 The peak count of 494 Avocet in Area 1 represents approximately 0.5% of the estimated UK winter population of 9,500. Avocet is also a qualifying feature of the Thames Estuary & Marshes SPA. On this basis, further assessment of the potential impacts of the Thurrock Flexible Generation Plant on Avocet has been undertaken in the HRAR(Section 6).
- 5.2.6 The distribution of Avocets across the survey area is shown on Figure 5.1.

Black-headed Gull

5.2.7 Across the whole survey area, a maximum count of 630-903 Black-headed Gulls was recorded on 17/09/19. Counts from October onwards were highly variable, ranging from 24-21 on 26/09/1926/11/19 to 65725 on 16/01/20. This indicates a mobile and fluctuating use of the survey area across the wintering period.





- 5.2.8 The maximum count within Area 1 was <u>240196</u> in <u>March September 2020</u>. Overall, counts tended to be higher in Areas 2 and / or 3 in the majority of months.
- 5.2.9 The peak count of 630–903 Black-headed Gulls represents approximately 0.043% of the estimated UK winter population of 2,200,000. Black-headed Gulls are an abundant resident species and are known to habituate to disturbance events. On the basis that a very small percentage of the national population is present on site and that it is unlikely the species would be affected by construction or use of the causeway in Area 1, it is not considered that impacts on Black-headed Gull would be significant.

Black-tailed Godwit

- 5.2.10 Across the whole survey area, a maximum count of 34033 Black-tailed Godwits was recorded on 09/03/20, all from Area 3b. These are likely to be passage birds given that no other count higher than 12 was recorded in any other month.
- 5.2.11 The maximum count of Black-tailed Godwit in Area 1 was two birds, recorded on in September 2019. This indicates that overall the species rarely uses the survey area, with the exception of a single high count in Area 3 in March.
- 5.2.12 The peak count of 34033 Black-tailed Godwits represents approximately 0.776% of the estimated UK winter population of 44,000. However, as this count was recorded in Area 3b which is sufficiently distant from the causeway to be unaffected by disturbance during construction or use, and the species was not recorded elsewhere in the survey area, it is not considered that impacts on Black-tailed Godwit would be significant.

Curlew

- 5.2.13 Across the whole survey area, a maximum count of 31–29 Curlew was recorded on 02/10/19 and 09/10/19. Higher numbers were recorded in October, November and September December compared to other months, although low numbers (typically below 10) birds were recorded throughout the survey season. The peak count of Curlew in Area 1 was 27 birds, recorded on 09/10/19.
- 5.2.14 The peak count of 31–29 Curlew represents approximately 0.02% of the estimated UK winter population of 150,000. On this basis it is not considered that impacts on Curlew would be significant.
- 5.2.15 The distribution of Curlew across the survey area is shown on Figure 5.2.

Dunlin

- 5.2.16 Across the whole survey area, a maximum count of 2505 Dunlin was recorded on 19/11/19 (all from Area 3b). The maximum count of Dunlin in Area 1 was 124 from 12/12/19 (in a single hour out of a 6-hour survey period). Another count of 90 Dunlin was recorded from Area 3 on 3/12/19 but otherwise counts of this species were generally very low or zero. This suggests a mobile and fluctuating population that only sporadically uses the survey area and Area 1.
- 5.2.17 The peak count of 25<u>0</u>5 Dunlin represents approximately 0.7% of the estimated UK winter population of 360,000. Although Dunlin is a qualifying feature of the Thames Estuary & Marshes SPA, and although the Dunlin only sporadically use by this species of the survey area, and Area 1 in particular, where impacts from construction and use of the causeway would be most likely to occur, further assessment of the potential impacts of the Thurrock Flexible Generation Plant on Dunlin has been undertaken (in the HRAR).indicates that the construction and use of the causeway is unlikely to have significant impacts on Dunlin.
- 5.2.18 The distribution of Dunlin across the survey area is shown on Figure 5.3.

Redshank

- 5.2.19 Across the whole survey area, a maximum count of 38 Redshank was recorded on 03/12/19, from Areas 2 and 3. Another count of 31 birds was recorded on 19/11/19, mostly from Area 3. All other counts were between 1-7 birds.
- 5.2.20 Redshank were absent entirely from Area 1 in 11 of the 14 surveys they were recorded in Area 1 on three occasions, in November and December, with 3 birds recorded on two occasions and 5 birds on another occasion. This indicates that the area likely to be affected by construction and use of the causeway is only sporadically used by very low numbers of Redshank.
- 5.2.21 The peak count of 38 Ringed Plover represents approximately 0.03% of the estimated UK winter population of 130,000. Redshank is a qualifying feature of the Thames Estuary & Marshes SPA, and although Redshank only sporadically use Area 1, where impacts from construction and use of the causeway would be most likely to occur, further assessment of the potential impacts of the Thurrock Flexible Generation Plant on Redshank has been undertaken in the HRAR.
- 5.2.22 The distribution of Redshank across the survey area is shown on Figure 5.4.





Ringed Plover

- 5.2.195.2.23 Across the whole survey area, a maximum count of 48–65 Ringed Plover was recorded on 1417/092/2019, from Area 1b. The maximum count of Ringed Plover in Area 1 was 23 from 14/02/20.
- 5.2.205.2.24 Ringed Plover were absent entirely from Area 1 in 12-9 of the 14 surveys they were only recorded in Area 1 on two-five occasions, with the other another four counts of ranging from 2-18-25 birds recorded in March 2020. This indicates that the area likely to be affected by construction and use of the causeway is only sporadically used by Ringed Plover.
- 5.2.215.2.25 The peak count of 6548 Ringed Plover represents approximately 0.183% of the estimated UK winter population of 36,000. Although Ringed Plover is a qualifying feature of the Thames Estuary & Marshes SPA, and although Ringed Plover only sporadically use the sporadic use by this species of the survey area, and Area 1-in particular, where impacts from construction and use of the causeway would be most likely to occur, further assessment of the potential impacts of the Thurrock Flexible Generation Plant on Ringed Plover has been undertaken in the HRAR.occur, indicates that the construction and use of the causeway is unlikely to have significant impacts on Ringed Plover.
- 5.2.225.2.26 The distribution of Ringed Plover across the survey area is shown on Figure 5.5.

Teal

- $\frac{5.2.235.2.27}{12}$ Across the whole survey area, a maximum count of 48033 Teal was recorded on 037/12/2019. The maximum count of Teal in Area 1 was 46 from 16/01/20.
- 5.2.245.2.28 Teal were absent entirely from the survey area in September and October. They were recorded in all three survey areas on every survey visit from November onwards, with counts in Area 1 ranging from 4-46 with the majority of counts being 20 or below.
- <u>5.2.255.2.29</u> On every survey visit where Teal were recorded, they were recorded in higher numbers in Areas 2 and 3 <u>combined</u> than in Area 1, and were generally recorded in higher numbers in Area 3 compared to the other two survey compartments.
- 5.2.265.2.30 This indicates that while the area likely to be affected by construction and use of the causeway is used regularly by Teal, Area 1 is not regularly used by high numbers relative to the rest of the survey area.

- 5.2.275.2.31 The peak count of 433 480 Teal represents approximately 0.101% of the estimated UK winter population of 450,000, and the peak count of 46 from Area 1 is only 0.01% of the UK population. This indicates that the construction and use of the causeway is unlikely to have significant impacts on Teal.
- 5.2.285.2.32 The distribution of Teal across the survey area is shown on Figure 5.6.

Thames Estuary & Marshes SPA/Ramsar qualifying features

Individual species

- 5.2.295.2.33 This section looks specifically at interest features associated with the Thames Estuary and Marshes SPA. Table 5.1 lists the individual species interest features from the SPA citation, along with recent estimates of the Thames Estuary population obtained from BTO Wetland Bird Survey (WeBS) data, accessed online via https://app.bto.org/webs-reporting/.
- <u>5.2.305.2.34</u> Species highlighted in grey are those that were not recorded at all during the survey and are therefore excluded from further analysis.
- 5.2.315.2.35 Species highlighted in green are species that were recorded during the survey but not in significant very low numbers in Area 1 (Redshank maximum count in Area 1 of three birds and (Black-tailed Godwit maximum count in Area 1 of two birds) and hence where no likely significant effect on the SPA population would occur.
- 5.2.325.2.36 Species highlighted in yellow are species where occasional higher counts were recorded in Area 1 but where assessment of the numbers elsewhere in the survey area were generally higher (Dunlin), or where low numbers of birds were recorded but <a href="https://natural-England-requested-further-assessment-during-consultation-relative-to-the-survey-area as a whole, indicate that no likely significant effect on the SPA population would occur (RedshankDunlin and Ringed Plover).
- <u>5.2.37</u> Species highlighted in orange are species where higher counts were recorded in Area A than elsewhere in the survey area, <u>and or</u> where the numbers recorded represent a not insignificant proportion of the SPA citation population (Avocet <u>and Ringed Plover</u>).
- 5.2.335.2.38 A likely significant effect (LSE) on Avocet, Dunlin, Redshank and Ringed Plover

 Avocet has therefore been identified on a precautionary basis, and further assessment of impacts on this these species is required for ES / HRA purposes has been undertaken in the HRAR(Section 6).





Wintering bird assemblage

- 5.2.345.2.39 The Thames Estuary & Marshes SPA is also designated for its waterbird assemblage. At designation (93/94-98/99 mean peak count) this was 75,019 waterbirds (wildfowl and waders).
- <u>5.2.355.2.40</u> A summary of the peak counts across the whole survey area for all wildfowl and waders is presented in Table 5.2. A summary of the peak counts in Area 1 is presented in Table 5.3.
- 5.2.365.2.41 Across the whole survey area, the maximum count of waterbirds was 79423, from 3/12/19. This represents 10.9606% of the 93-99 peak count of total waterbirds for the Thames Estuary & Marshes SPA.
- 5.2.375.2.42 In Area 1, where impacts from construction and use of the causeway are most likely to occur, the maximum count of waterbirds was 17764, from 12/12/19. This represents 0.242% of the 93-99 peak count of total waterbirds for the Thames Estuary & Marshes SPA.
- <u>5.2.385.2.43</u> On the basis that less than 1% of the SPA citation population of waterbirds would be potentially affected by construction and use of the causeway in Area 1, it is considered that there would be no significant effect on the overall SPA waterbird assemblage.

Table 5_15.1: Thames Estuary & Marshes Qualifying Species

Qualifying Feature	Present in survey area?	Present in Area 1?	SPA citation population (5 year mean 93/94-98/99)	Current SPA population (5 year mean winter 14/15- 18/19)	Current Thames Estuary population (5 year mean 14/15-189/19) (WeBs)
Avocet	Yes	Yes	283	<u>1033</u>	3255
Black-tailed Godwit	Yes	Yes	1699	<u>2140</u>	5690
Dunlin	Yes	Yes	29646	<u>11850</u>	27630
Grey Plover	No	No	N/a	<u>N/a</u>	N/a
Hen harrier	No	No	N/a	<u>N/a</u>	N/a
Knot	No	No	N/a	<u>N/a</u>	N/a

Qualifying Feature	Present in survey area?	Present in Area 1?	SPA citation population (5 year mean 93/94-98/99)	Current SPA population (5 year mean winter 14/15- 18/19)	Current Thames Estuary population (5 year mean 14/15-189/19) (WeBs)
Redshank	Yes	Yes	3251	<u>470</u>	2403
Ringed Plover	Yes	Yes	1324	<u>115</u>	775





Table 5_25.2: Summary of waterbird counts (whole survey area)

							Surve	y date						
Species	17/09/19	26/09/19	02/10/19	09/10/19	19/11/19	26/11/19	03/12/19	12/12/19	09/01/20	16/01/20	07/02/20	14/02/20	09/03/20	16/03/20
Avocet		<u>1</u>			<u>24</u>	<u>44</u>	<u>49</u>	<u>16</u>	<u>13</u>	<u>9</u>	<u>7</u>	<u>26</u>	<u>21</u>	<u>23</u>
Bar-tailed Godwit			<u>3</u>		<u>13</u>		<u>14</u>						<u>1</u>	
Black-tailed Godwit	<u>3</u>		<u>5</u>		<u>12</u>		<u>3</u>	<u>12</u>					<u>340</u>	
Canada Goose	<u>48</u>													
Common Sandpiper		<u>1</u>												
<u>Curlew</u>	<u>7</u>	<u>25</u>	<u>29</u>	<u>29</u>	<u>27</u>	<u>7</u>	<u>23</u>	<u>2</u>	1	<u>11</u>	<u>2</u>	<u>13</u>	<u>2</u>	
<u>Dunlin</u>	<u>65</u>	<u>10</u>		<u>7</u>	<u>250</u>		<u>90</u>	<u>124</u>				<u>1</u>		
Gadwall								<u>11</u>	<u>10</u>		<u>16</u>			
Green Sandpiper					<u>1</u>						<u>1</u>			
Grey Heron					<u>1</u>		<u>2</u>			<u>1</u>				
<u>Grey Plover</u>					<u>4</u>		<u>3</u>							
Lapwing					<u>6</u>		<u>9</u>							
<u>Little Egret</u>	1		<u>2</u>		2	<u>1</u>	<u>1</u>		1					
Mallard	<u>60</u>	<u>15</u>	<u>41</u>	<u>24</u>	<u>32</u>	<u>21</u>	<u>37</u>	<u>16</u>	<u>40</u>	<u>18</u>	<u>43</u>	4	<u>2</u>	<u>3</u>
<u>Oystercatcher</u>										<u>2</u>	<u>5</u>	<u>8</u>	<u>16</u>	9
<u>Redshank</u>	1		<u>1</u>		<u>31</u>		<u>38</u>	<u>7</u>		<u>1</u>				<u>3</u>
Ringed Plover	<u>12</u>	<u>65</u>	<u>1</u>	<u>23</u>			<u>6</u>				<u>18</u>	<u>50</u>	<u>4</u>	<u>19</u>
Shelduck					<u>37</u>	<u>1</u>	<u>12</u>		<u>2</u>	<u>18</u>	<u>17</u>	<u>36</u>	<u>14</u>	
Teal					<u>294</u>	<u>23</u>	<u>480</u>	<u>94</u>	<u>345</u>	<u>457</u>	<u>467</u>	<u>295</u>	<u>112</u>	<u>27</u>
<u>Turnstone</u>							<u>1</u>							
<u>Wigeon</u>					<u>32</u>	<u>12</u>	<u>26</u>			<u>20</u>	<u>32</u>	<u>8</u>	<u>30</u>	<u>13</u>
<u>Total</u>	<u>197</u>	<u>117</u>	<u>82</u>	<u>83</u>	<u>766</u>	<u>109</u>	<u>794</u>	<u>282</u>	<u>412</u>	<u>537</u>	<u>608</u>	<u>441</u>	<u>542</u>	<u>97</u>
Avocet		4			2 4	44	44	14	7	9	4	15	21	21
Bar-tailed godwit			3		15		21						4	
Black-tailed godwit	4		5		10		3	12					333	
Canada goose	48													
Common sandpiper		4												
Curlew	5	5	21	31	30	7	31	3	4	8	3	7	4	
Dunlin	41	10		7	255		90	124				2		
Little egret	2		2		2	4	4		4					
Gadwall								7	6		14			
Green sandpiper					4						4			
Grey plover					4		3							
Grey heron					3		3			2				





Lapwing					12		9							
Mallard	61	5	25	2 4	33	21	40	14	32	13	36	5	4	3
Oystercatcher										2	3	8	9	5
Redshank	4		4		22		26	6		4				3
Ringed plover	12	2	4	23			6				18	48	4	35
Shelduck					21	4	12		2	20	15	32	10	
Teal					200	41	404	61	361	286	433	215	94	4 5
Turnstone							4							
Wigeon					34	18	29			20	26	13	18	13
Total	174	2 4	58	85	666	133	723	241	410	361	553	345	4 95	125





Table 5_35-3: Maximum waterbird counts (Area 1a+1b+1c)

							Surve	y date						
Species	17/09/19	26/09/19	02/10/19	09/10/19	19/11/19	26/11/19	03/12/19	12/12/19	09/01/20	16/01/20	07/02/20	14/02/20	09/03/20	16/03/20
Avocet					<u>23</u>	<u>44</u>	<u>49</u>	<u>16</u>	<u>13</u>	<u>9</u>	<u>7</u>	<u>12</u>	<u>6</u>	<u>23</u>
Black-tailed Godwit	<u>2</u>				<u>1</u>									
Common Sandpiper		<u>1</u>												
Curlew	<u>2</u>	<u>24</u>	<u>19</u>	<u>27</u>	<u>17</u>	<u>7</u>	<u>13</u>	2		2	<u>1</u>	<u>1</u>		
<u>Dunlin</u>		<u>10</u>		<u>7</u>				<u>124</u>				<u>1</u>		
Gadwall								<u>11</u>	<u>10</u>		<u>11</u>			
Green Sandpiper					<u>1</u>						<u>1</u>			
Grey Heron					<u>1</u>		<u>1</u>			<u>1</u>				
Little Egret	<u>1</u>		<u>1</u>		<u>2</u>	<u>1</u>			<u>1</u>					
Mallard	<u>60</u>	<u>15</u>	<u>39</u>	<u>24</u>	<u>28</u>	<u>21</u>	<u>35</u>	<u>16</u>	<u>40</u>	<u>18</u>	<u>43</u>	<u>4</u>		<u>3</u>
Oystercatcher											<u>4</u>	<u>3</u>	<u>6</u>	<u>6</u>
Redshank					<u>3</u>		<u>5</u>	<u>3</u>						
Ringed Plover		<u>65</u>		<u>6</u>								<u>25</u>	<u>2</u>	<u>19</u>
Shelduck										<u>8</u>	<u>4</u>	<u>2</u>		
<u>Teal</u>					<u>5</u>	4	<u>15</u>	<u>5</u>	<u>31</u>	<u>46</u>	<u>40</u>	<u>11</u>	<u>15</u>	<u>20</u>
Wigeon							<u>6</u>							
<u>Total</u>	<u>65</u>	<u>115</u>	<u>59</u>	<u>64</u>	<u>81</u>	<u>77</u>	<u>124</u>	<u>177</u>	<u>95</u>	<u>84</u>	<u>111</u>	<u>59</u>	<u>29</u>	<u>71</u>
Avocet					22	44	42	14	7	9	3	7	6	21
Bar-tailed godwit														
Black-tailed godwit	2				4									
Canada goose														
Common sandpiper		4												
Curlew	2	2	14	27	17	6	11	2		2	4	4		
Dunlin								124				4		
Little egret					4	4			4					
Gadwall								7	6		9			
Green sandpiper					4									
Grey plover														
Grey heron					4		4			4				
Lapwing														
Mallard	60	5	22	2 4	25	21	33	10	30	13	32	4		3
Oystercatcher											2	2	2	2
Redshank					2		3	2						
Ringed plover												23		18

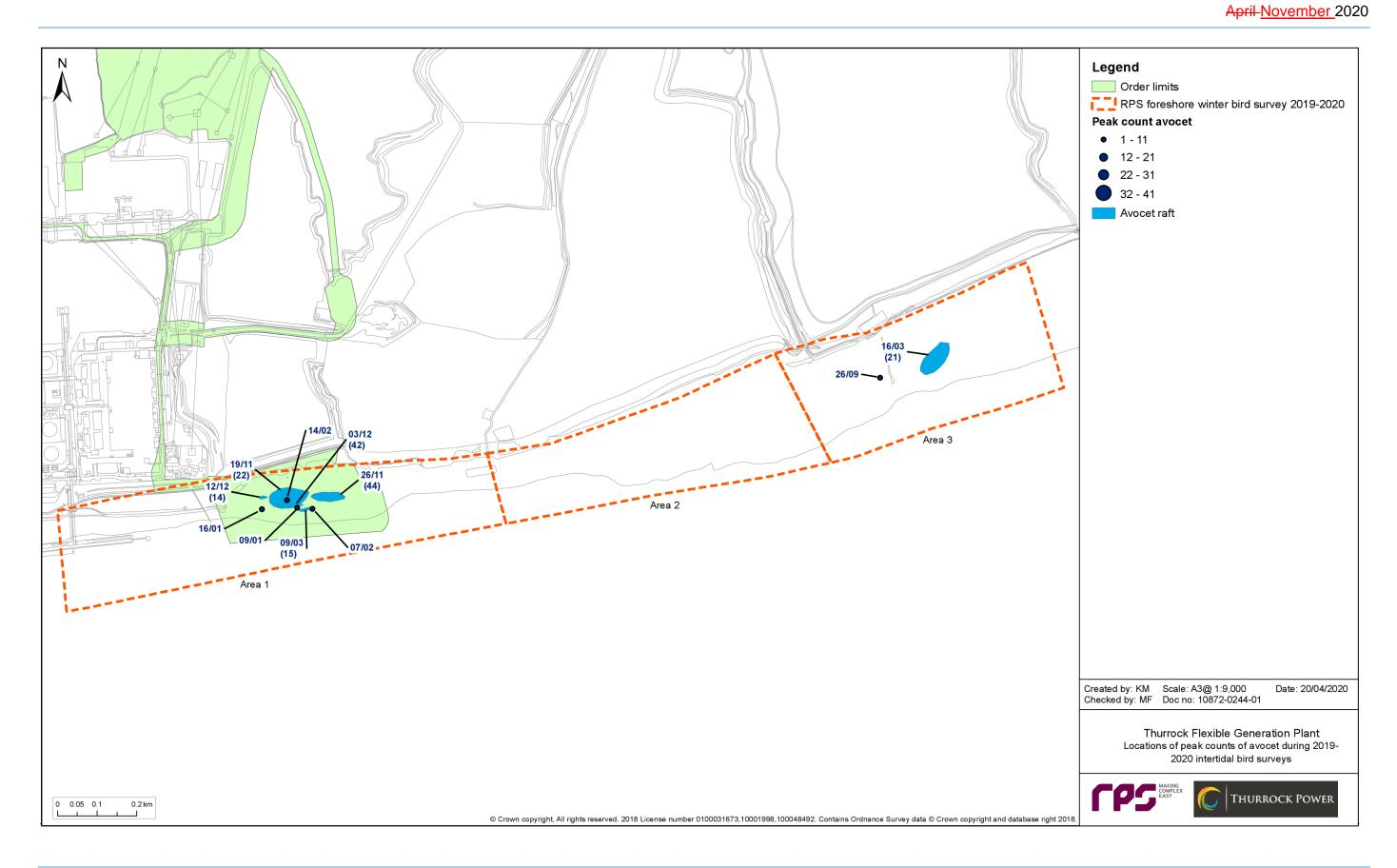




Shelduck										4	3	2		
Teal					4	3	14	5	16	46	38	11	8	20
Turnstone														
Wigeon														
Total	64	8	36	51	74	75	104	164	60	75	88	51	16	64











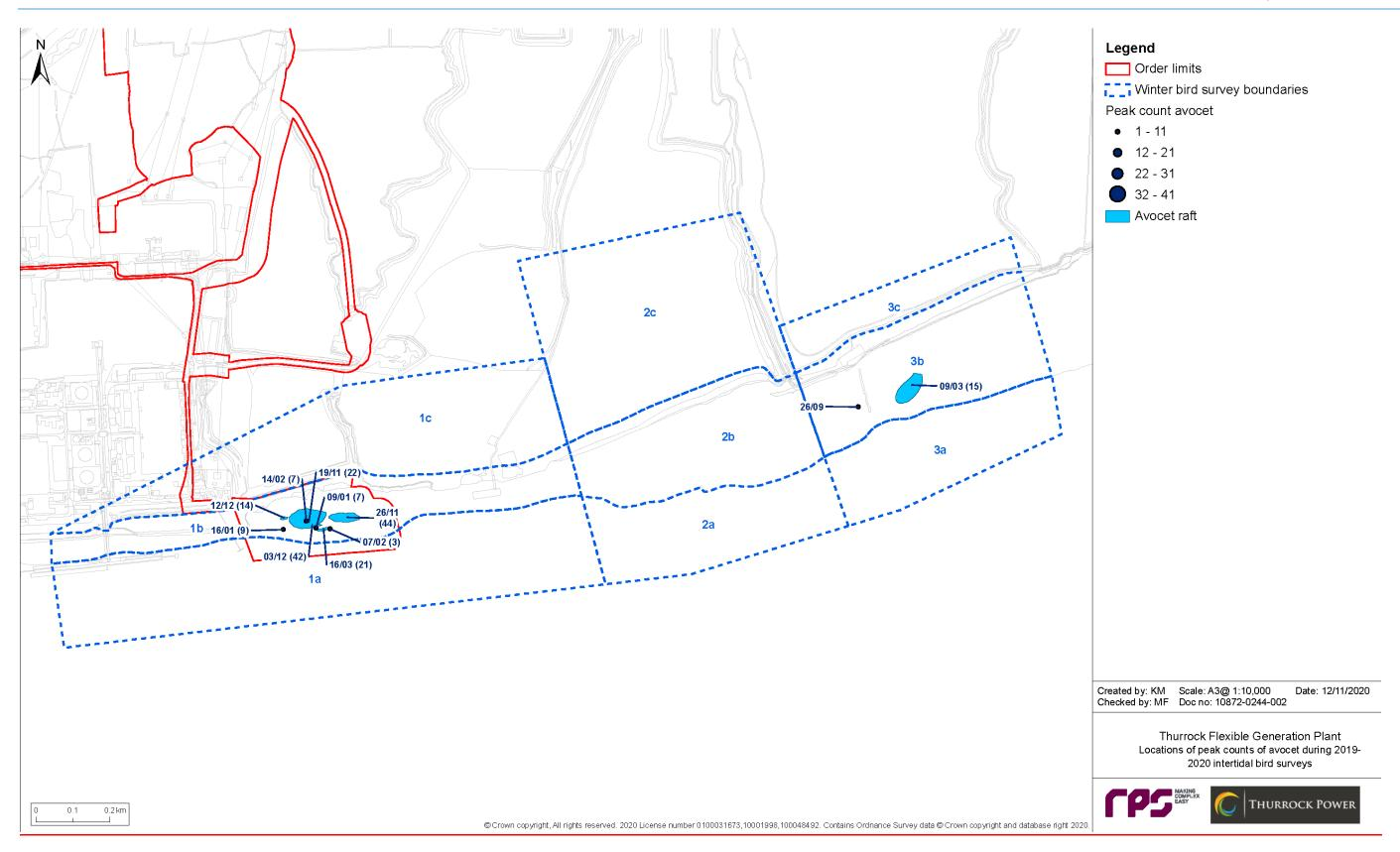


Figure 5.15.1: Avocet distribution.











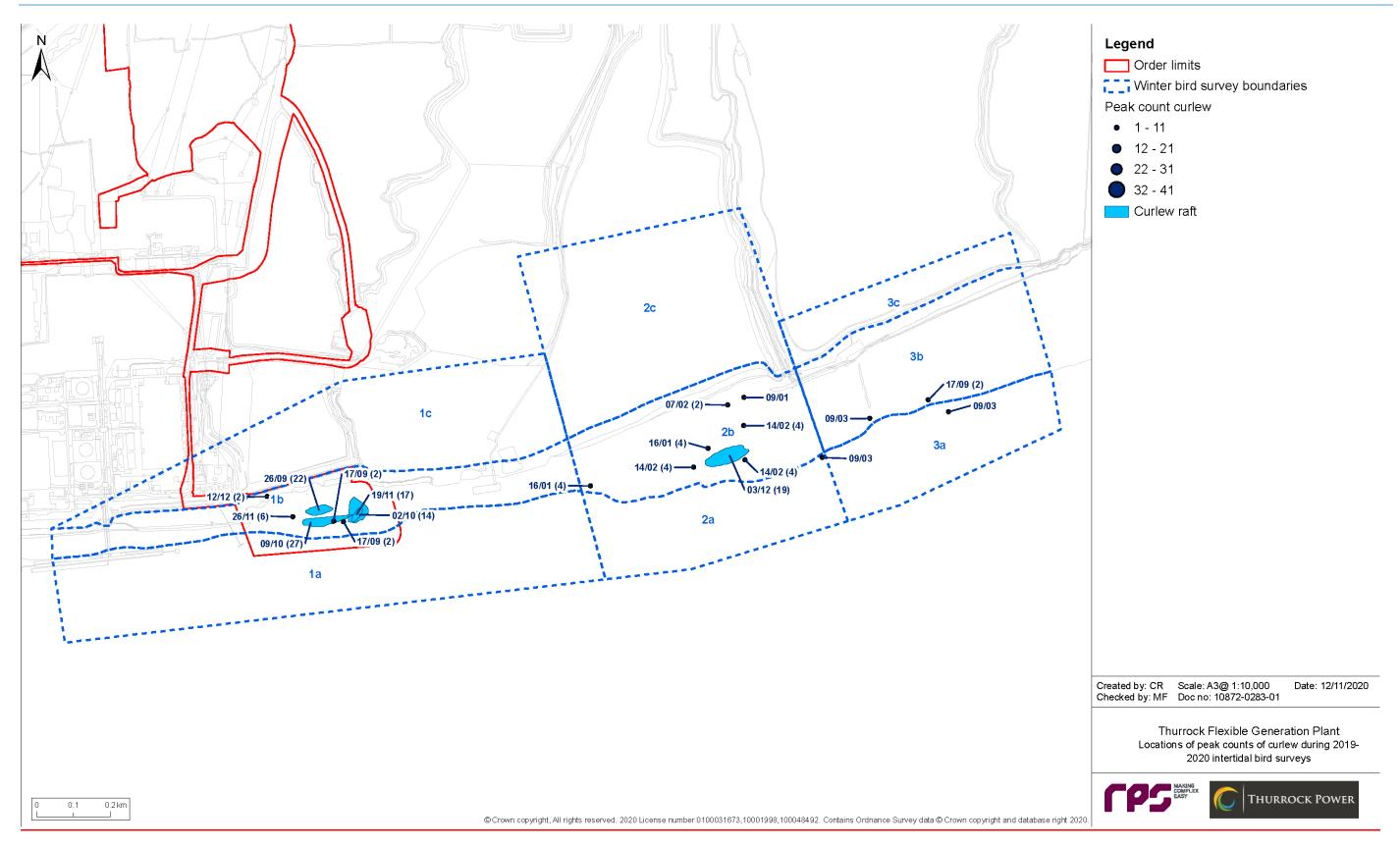
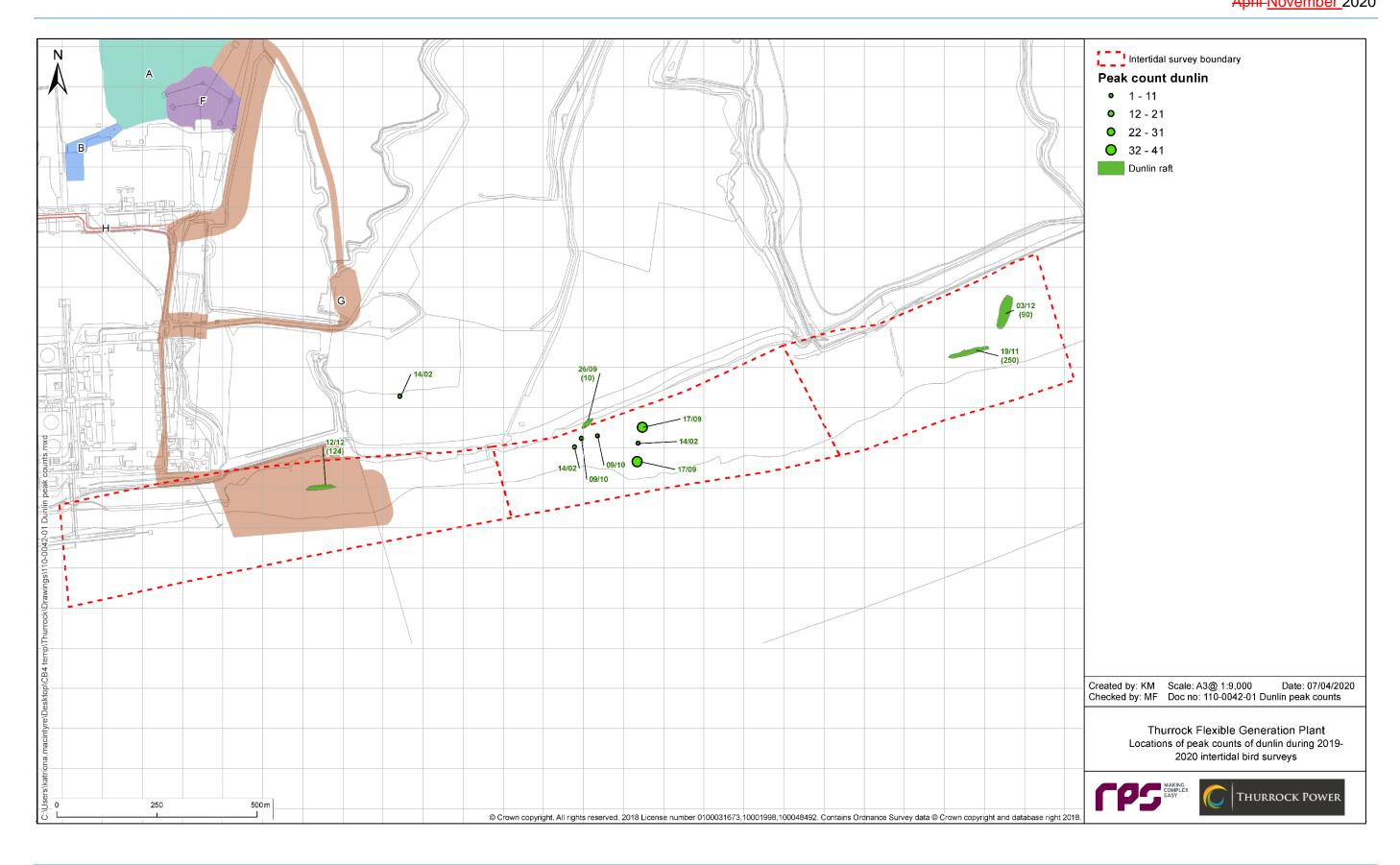


Figure 5.25.2: Curlew distribution.











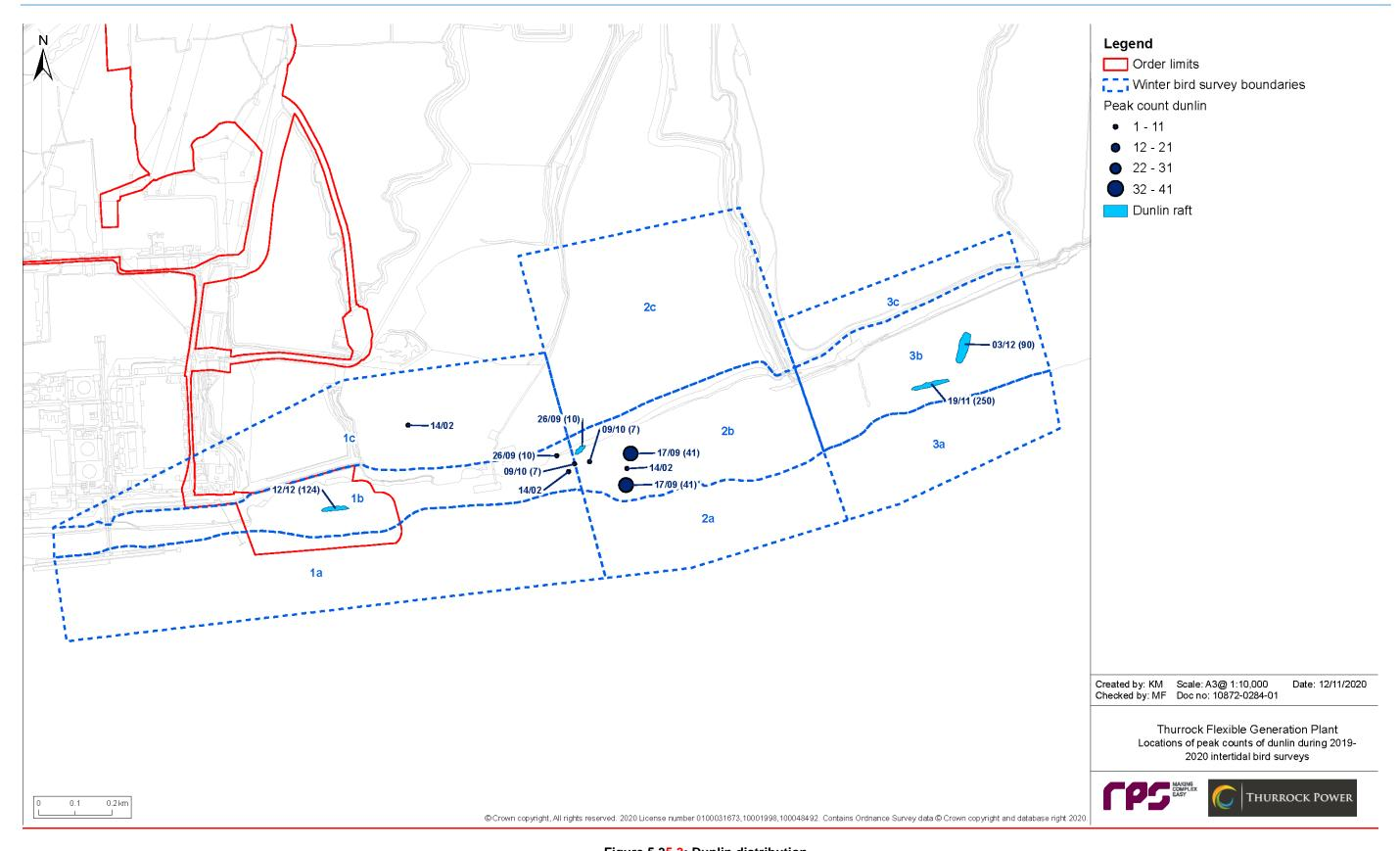


Figure 5.35.3: Dunlin distribution





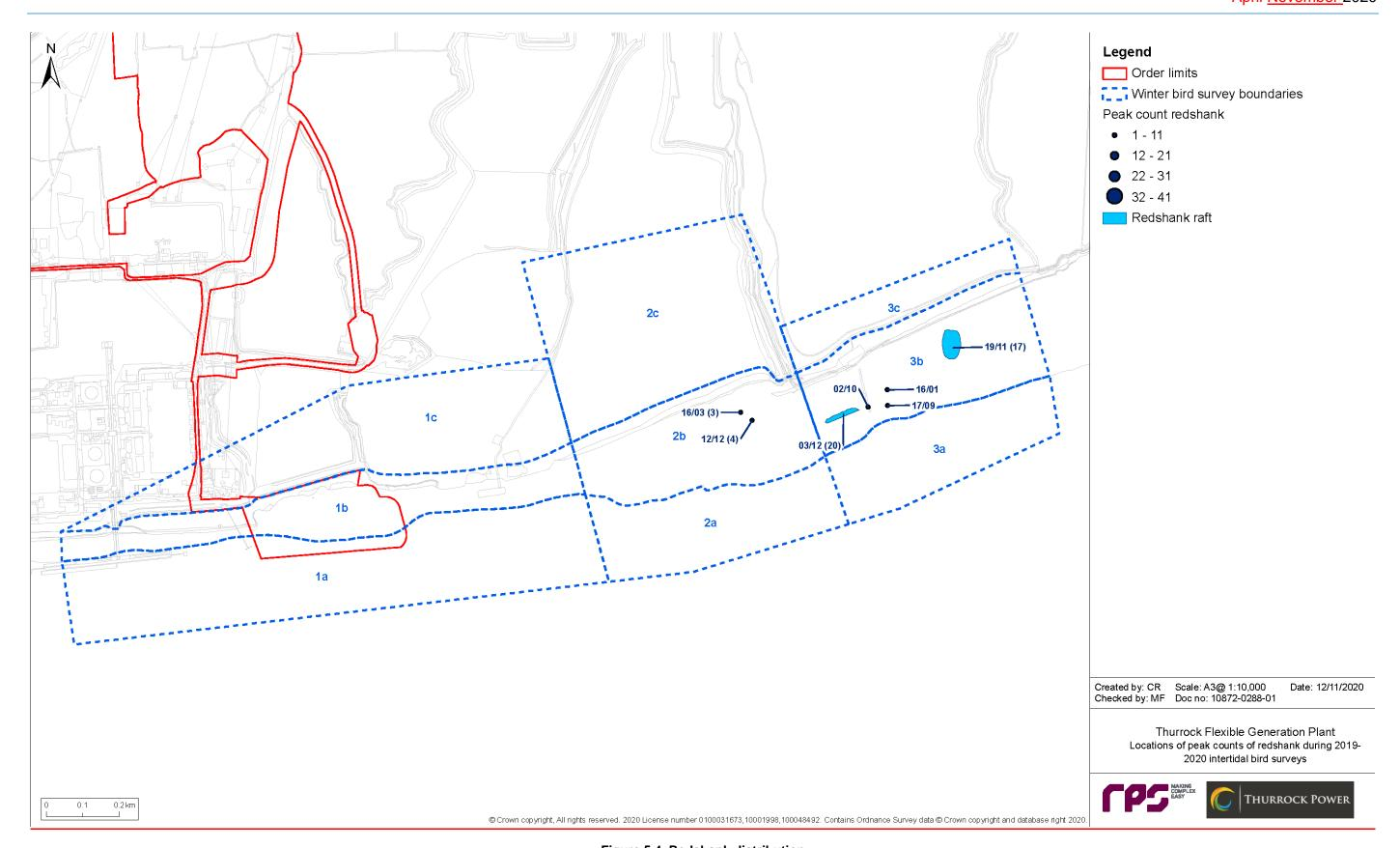
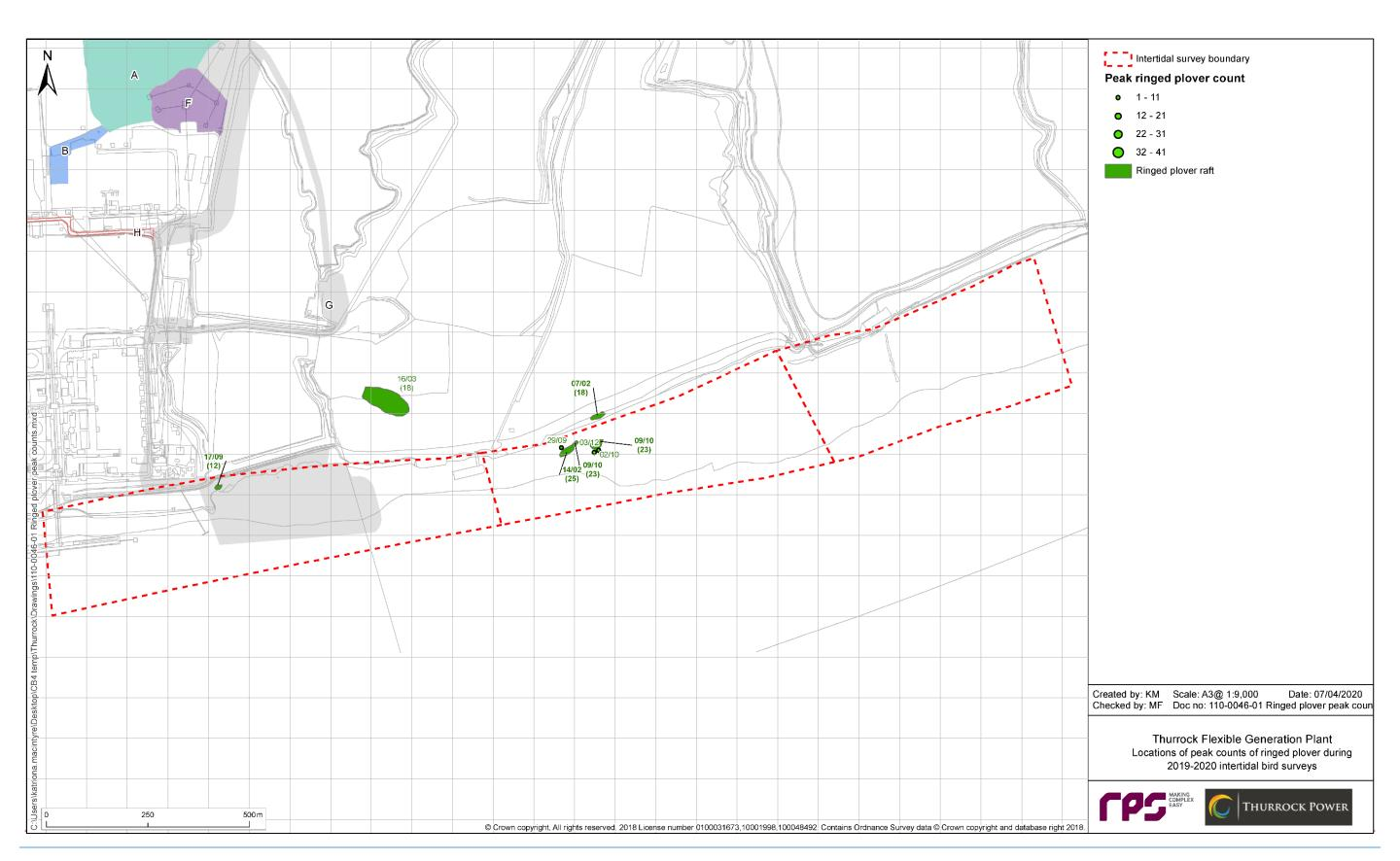


Figure 5.4. Redshank distribution











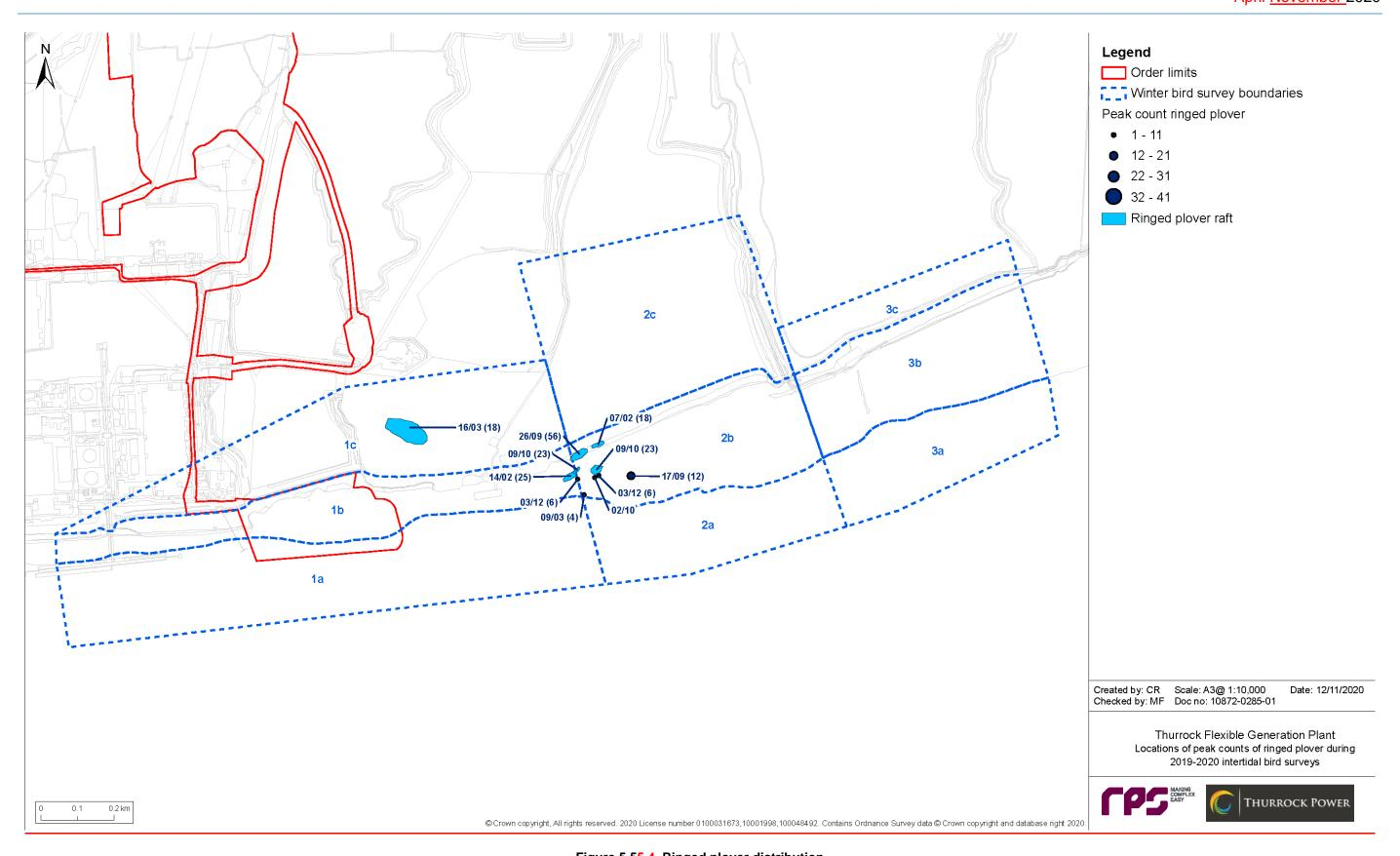
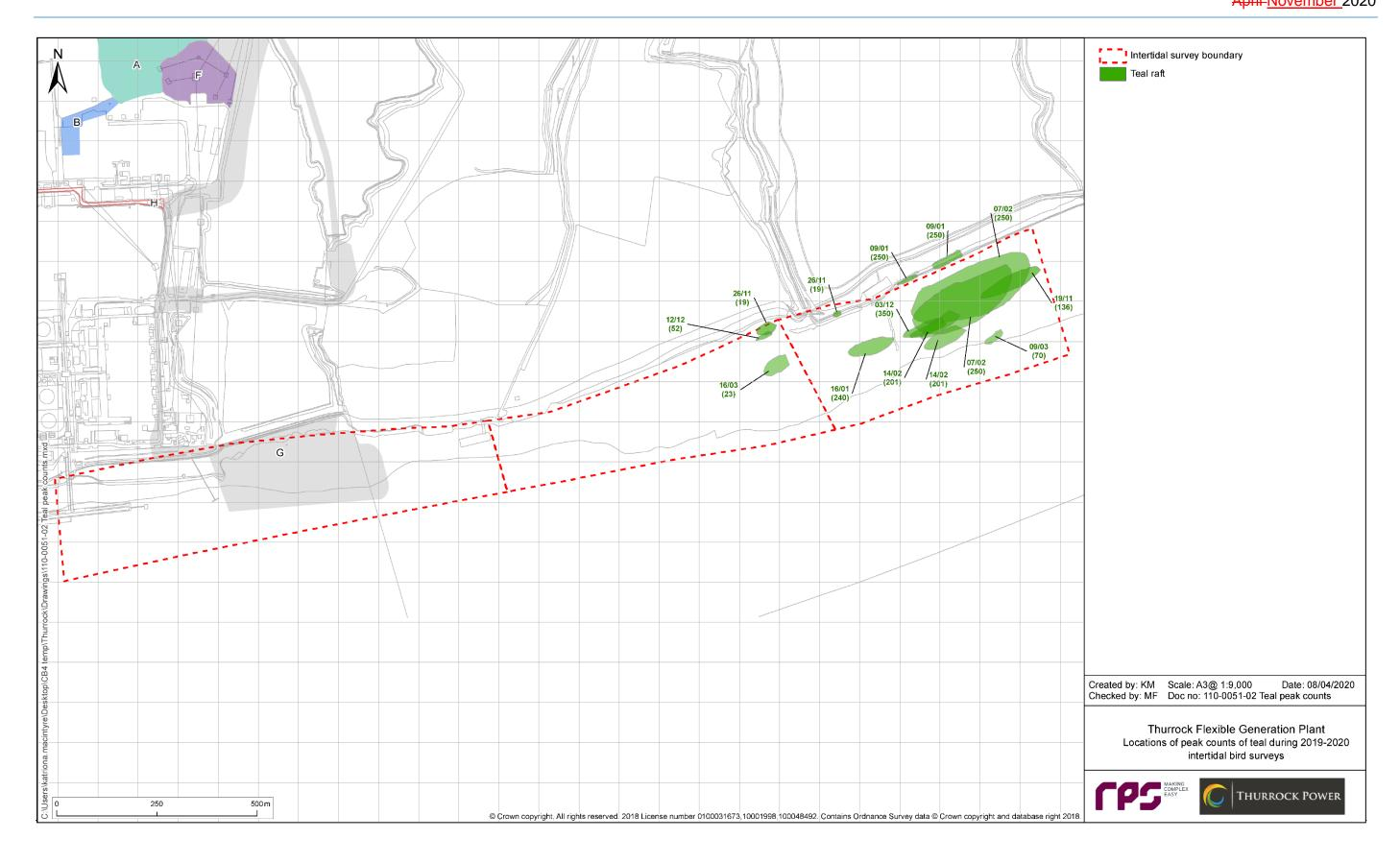


Figure 5.55.4. Ringed plover distribution











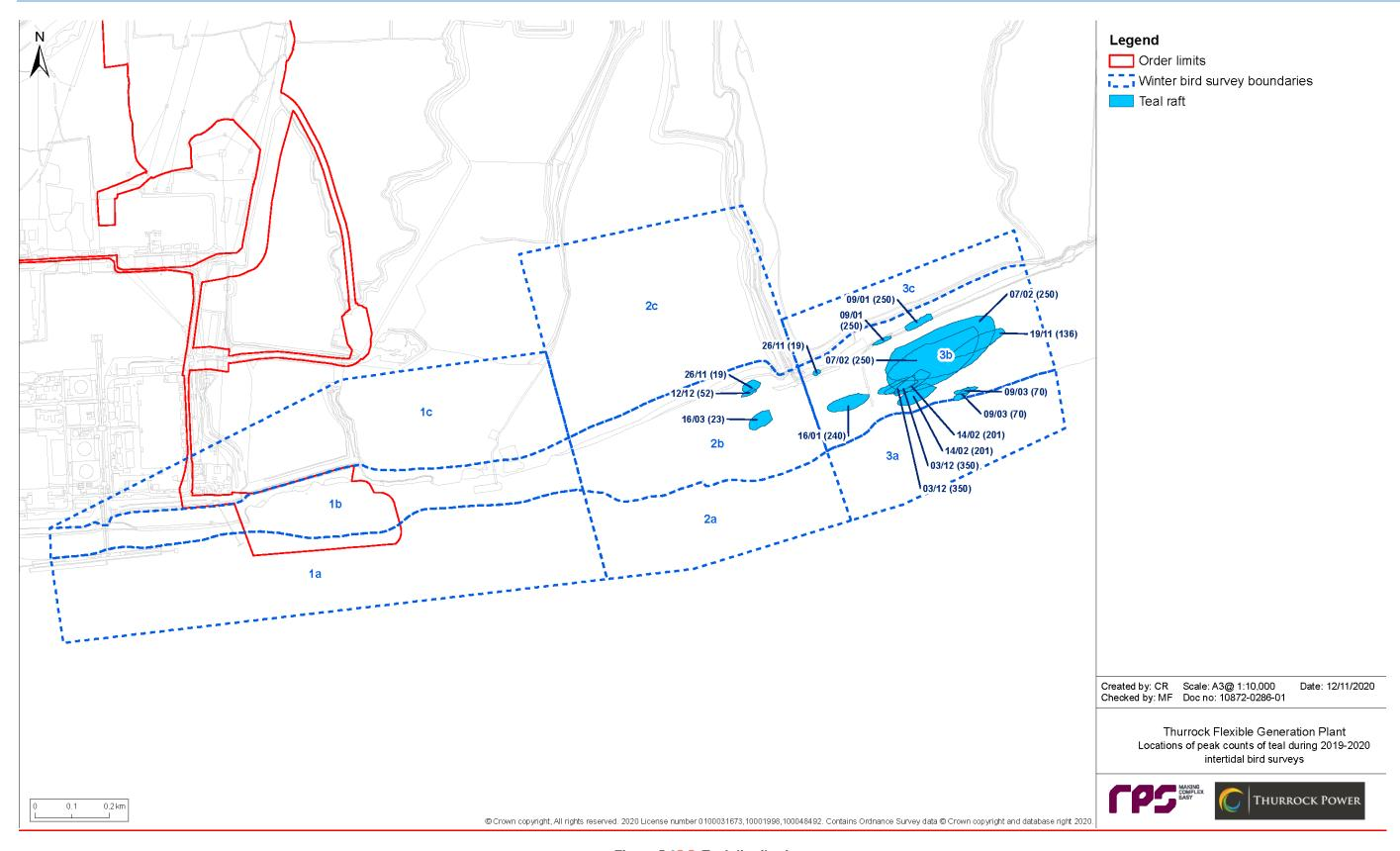


Figure 5.65.5. Teal distribution





6. Further assessment of potential impacts on wintering birdsConclusions

- 6.1.1 The analysis of winter bird numbers and distribution undertaken in Section 5 indicates that no significant impacts from construction or use of the causeway are expected for the vast majority of the species recorded during the survey or for the waterbird assemblage as a whole.
- These findings of the 2019/20 wintering bird surveys are <u>generally</u> in line with the 2017-2018 and 2016-2017 surveys previously reviewed, and continue to support the conclusion in the HRAR that the foreshore in the vicinity of Zone G was not used to any significant extent by significant numbers of wintering birds associated with the Thames Estuary & Marshes Special Protection Area (SPA) / Ramsar site and therefore no significant effects from construction and use of the proposed causeway in this zone are likely.
- 6.1.3 However, the 2019/20 surveys have indicated that between November to March, Avocets were regularly recorded in Area 1, and as Figure 5.1 indicates, the birds that were recorded are mostly within Zone G, the area of foreshore affected by the causeway. Further assessment of the impacts on this species is therefore required for the HRAR.
- 6.1.4 The SPA species Dunlin, Redshank and Ringed Plover are also assessed in further detail in the HRAR, as a precautionary basis following consultations with Natural England during the pre-examination period. Redshank are present in Area 1 in very low numbers (peak count of 5 birds, and was only recorded on 3 out of 14 winter surveys). A maximum count of 65 Ringed Plover was recorded in the Area 1, and the species was present in Area 1 on 5 out of 14 winter surveys. A peak count of 124 Dunlin was recorded in Area 1 in 4 out of 10 winter surveys., Further assessment of the impacts on this species is therefore required for the ES and HRAR.
- 6.1.5 A drawing showing the locations of the Avocets recorded during the survey is provided in Figure 6.1.
- 6.1.6 This drawing indicates that the majority of the Avocet records in Area 1 are within or directly adjacent to the causeway itself or the dredge pocket that will be created for the barges delivering the gas engines to the site.
- 6.1.7 Potential impacts on Avocet during the construction and use of the causeway are summarised in the sections below

Disturbance during construction of the causeway

- 6.1.8 Causeway construction would generate noise and visual disturbance that is likely to displace birds within and adjacent to the construction site. However, construction of the causeway and dredge pocket in the intertidal zone is not proposed between November to March inclusive unless further evidence supports a conclusion that potentially significant effects on the SPA integrity due to construction during this period would not occur.
- 6.1.9 The Applicant considers that there may be alternative mitigation measures (such as visual screening) or further evidence from wider wintering bird surveys in the area (such as those understood to be being undertaken for Tilbury2) and intends to explore this further in discussion with Natural England.

Disturbance during use of the causeway

- 6.1.10 A total of up to sixty barge deliveries for gas engines and other large components use the causeway. This will result in a total of 120 barge movements to and from the causeway. The barges will dock on the causeway at high tide, when the mudflats are covered and hence no Avocets will be present. The barges will also depart at high tide and therefore again no disturbance impacts would occur as a result of the barge movements.
- 6.1.11 Any disturbance events will therefore occur at low tide when the engines are unloaded.

 The sequence of events for each unloading will comprise:
 - 1) A crane will lift out a section of the sea wall and, depending on barge model, may also move down to the causeway to lower the barge unloading ramp.
 - 2) The self-propelled transporter vehicle from the barge will move the engine to beyond the sea wall and up to the main development site. An empty transporter will move down the causeway onto the barge.
 - 3) The barge front will be closed and the mobile crane will then move back up the causeway and replace the sea wall gate.
- 6.1.12 These operations will take approximately 1-2 hours to complete. This is the period within which disturbance impacts on Avocets might occur; birds would be displaced, probably moving eastwards to mudflats closer to the SPA.
- 6.1.13 The barge deliveries may occur in one phase or in two separate phases of 30 deliveries each. Based on the winter months when Avocets were present during the survey, the worst case scenario to consider in terms of concentrated disturbance events would be for each set of 30 movements to occur in two consecutive November March periods.





- 6.1.14 It is expected that the deliveries would be between 1-3 days apart, and therefore each phase of 30 deliveries could last for 1-3 months. Therefore disturbance events are of relatively short duration and intermittent with up to two days between each event. Even if deliveries are one day apart, that only directly affects every other tidal cycle, and avocets would have the opportunity to feed on the mudflats at night.
- 6.1.15 Clearly, if timing allows, deliveries could be undertaken outside of the period when Avocets are present (November March inclusive), in which case no disturbance events would occur. However, this would be a highly onerous restriction on use of the causeway, as the delivery period depends on the charter availability of a suitable ro-ro barge, port facilities for the abnormal load trans-shipment, and the applicant's construction programme.
- 6.1.16 If deliveries occur inside that period, some displacement of birds to areas of alternative habitat will be expected. Over the course of a 6 hour period 3 hours each side of low tide, disturbance events would occur for 1-2 hours, i.e. between 17-30% of a tidal cycle. Birds could return to feed when the disturbance events have ceased.
- 6.1.17 Given the large amount of mudflat habitat available within and outside the SPA, and the relatively small area likely to be affected by disturbance, it is considered that the maximum number of birds likely to be disturbed (44) would be able to find alternative foraging habitat reasonably close by.
- 6.1.18 Furthermore, and with reference to the SPA citation population, it is noted that numbers of Avocets in the Thames Estuary have increased significantly in the 20 years since the population estimates underpinning the SPA citation were made. BTO WeBS data gives a 5-year mean for the Thames Estuary of 3255 birds, considerably in excess of the 5 year peak mean count of 283 from the SPA citation. Therefore, regardless of the disturbance effect on a small number of birds, this is highly unlikely to have any significant effect on the integrity of the Avocet population associated with the SPA.

Displacement by habitat loss

- 6.1.19 As Figure 6.1 indicates, Avocets were recorded feeding adjacent to or within the area directly affected by habitat loss from the causeway itself and the dredge pocket for the barges. This habitat will not be available to foraging Avocet even when no barge movements are being undertaken.
- 6.1.20 The construction of the causeway will result in a permanent loss of c 610m² of saltmarsh habitat and 0.47 ha of intertidal mudflat. To put this in context, 0.47 ha is approximately 0.01% of the size of the Thames Estuary and Marshes SPA, and the habitat losses occur outside of the SPA and within an area where additional mudflat habitats are available.

- 6.1.21 A further 1.11 ha of mudflat is expected to accrete sediment and develop into saltmarsh over time, representing a permanent loss of mudflat. However, the surveys indicate that the area over which saltmarsh accretion is expected to occur is only minimally used by Avocets. As such, the effect of permanent habitat loss is not considered to be significant.
- 6.1.22 The barge pocket will be dredged and kept open for the duration of the period required for all of the barge deliveries to occur. The worst case assumption for this is that the phases occur in two consecutive years. It is likely that the dredge pocket will take up to two years to recharge, and therefore the mudflat habitat lost for the dredge pocket will be unavailable to Avocets for four years in the worst case.
- 6.1.23 Given the large amount of mudflat habitat available within and outside the SPA, and the relatively small area of habitat outside the SPA affected by permanent or temporary habitat loss, it is considered that the small number of displaced birds would be able to find alternative foraging habitat reasonably close by in other parts of the estuary. There is therefore not predicted to be any decline in the wintering avocet population associated with the SPA as a result of loss of a very small proportion of available mudflat.
- 6.1.24 As noted above, with reference to the SPA citation population, numbers of Avocets in the Thames Estuary have increased significantly since the population estimates underpinning the SPA citation were made. Therefore, regardless of the potential effect on a small number of birds from habitat loss, this is highly unlikely to have any significant effect on the integrity of the Avocet population associated with the SPA.





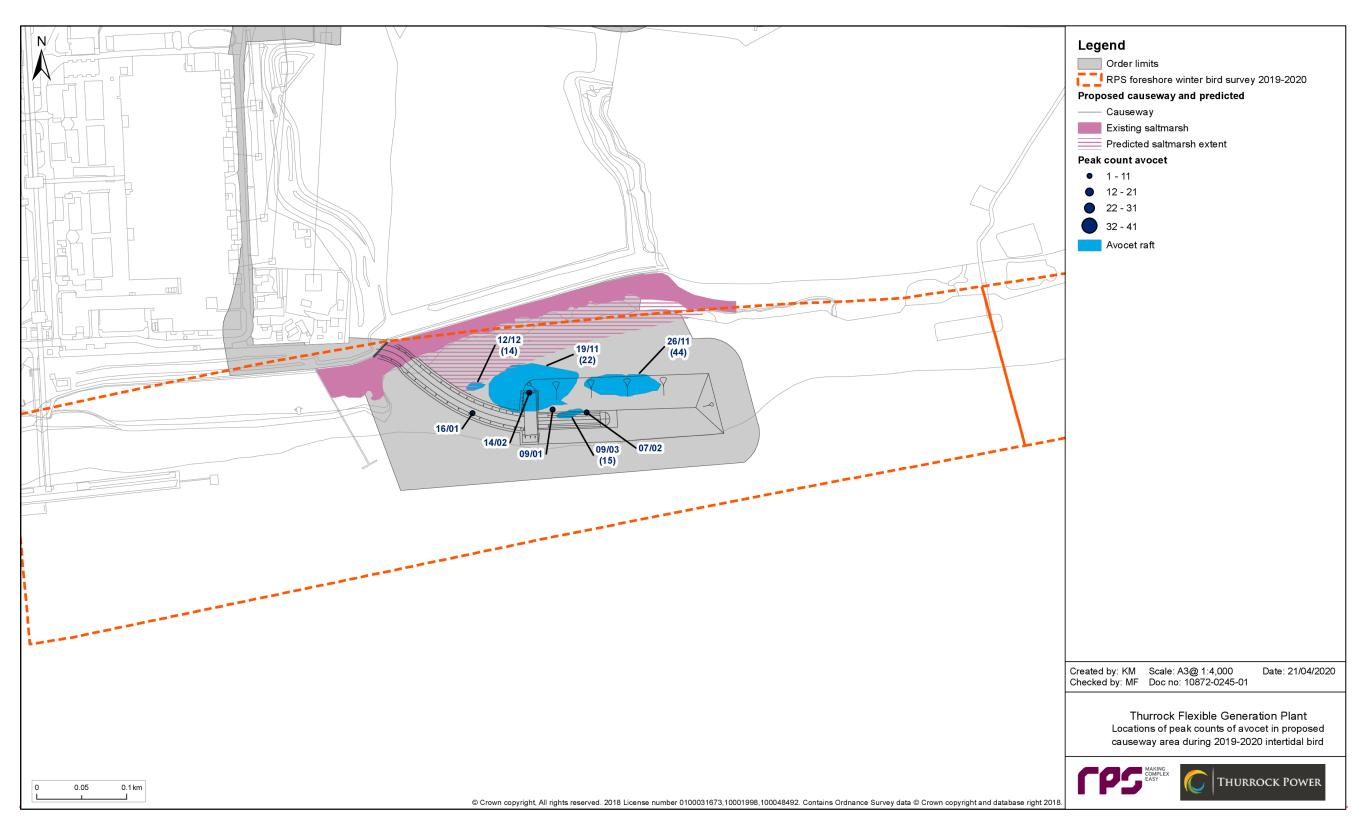


Figure 6.1. Avocet distribution near Zone G causeway





7. References

Bioscan (2018) Habitats Regulations Assessment (HRA) Stage 2 Report Appendix 9: Proposed port terminal at former Tilbury Power Station: Tilbury2 note on winter bird use of the intertidal area. [Online] Available at: https://infrastructure.planninginspectorate.gov.uk/wp-content/ipc/uploads/projects/TR030003/TR030003-000995-

Port%20of%20Tilbury%20London%20-

<u>%20Habitats%20Regulations%20Stage%202%20report%20-%20Clean.pdf</u> [Accessed 02 December 2019]

Chartered Institute of Ecology and Environmental Management (CIEEM) (2019) Guidelines for Ecological Impact Assessment in the UK and Ireland. Third Edition. Winchester, CIEEM.

Eaton, M., Aebischer, N., Brown, A., Hearn, R., Lock, L., Musgrove A., Noble D., Stroud, D. and Gregory, R. (2015) Birds of Conservation Concern 4. The population status of birds in the United Kingdom, Channel Islands and Isle of Man. *British Birds*, pp. 108, 708-746

Frost, T.M., Austin, G.E., Calbrade, N.A., Holt, C.A., Mellan, H.J., Hearn, R.D., Stroud, D.A., Wotton, S.R. & Balmer, D.E. 2016. Waterbirds in the UK 2014/15: The Wetland Bird Survey. BTO, RSPB and JNCC, in association with WWT. British Trust for Ornithology, Thetford.



