Planning Act 2008 The Infrastructure Planning (Applications: Prescribed Forms and Procedure) Regulations 2009 Regulations 5(2)(i) Document Reference Number: 2.2 February 2022 Author: Ardent Management Limited

Thurrock Flexible Generation Plant Order 2020

Land Plans and Special Category Land Plans





Planning Act 2008 Thurrock Flexible Generation Plant Order 2020

Land Plans and Special Category Land Plans

Contents

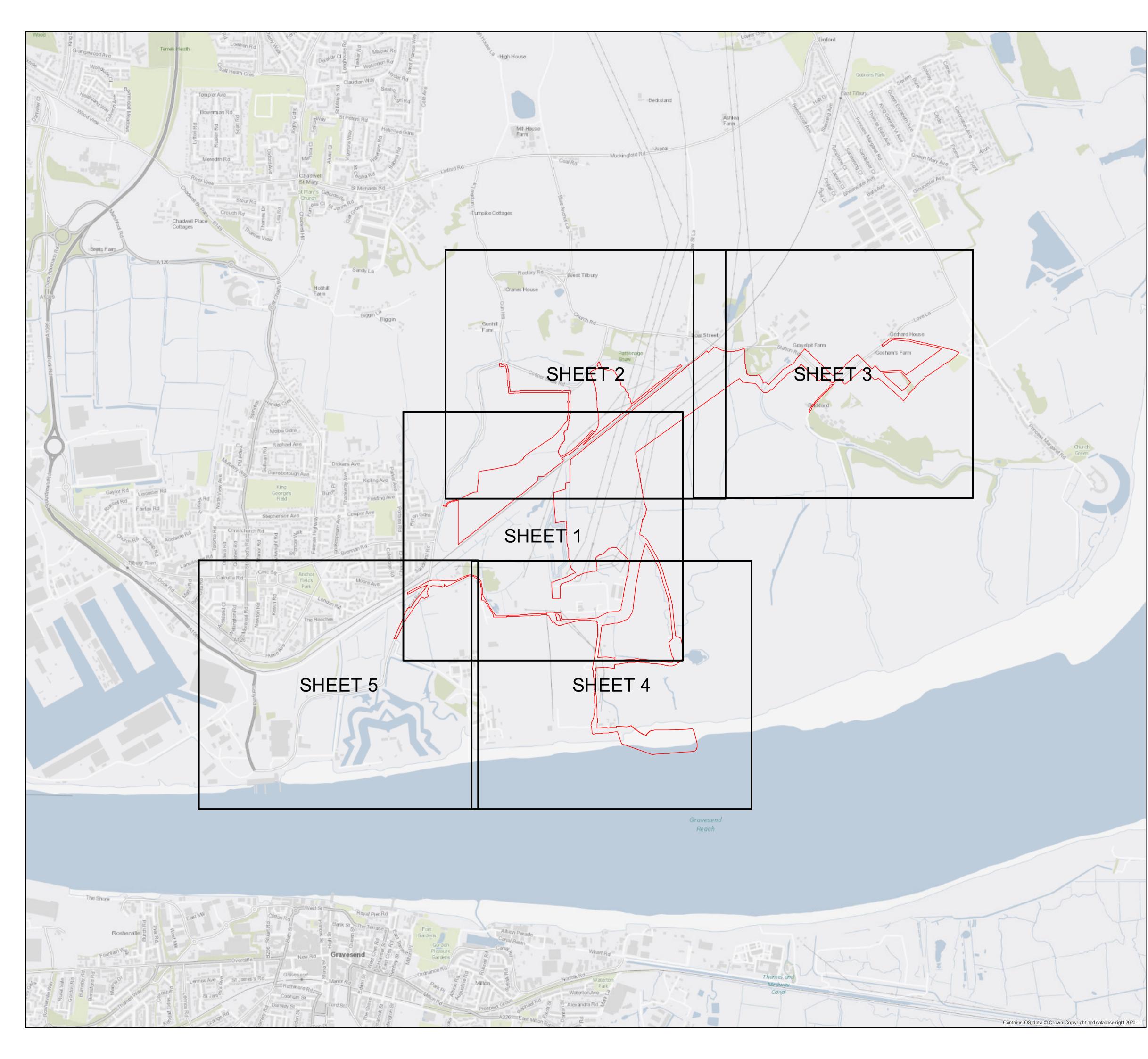
Key Plan


Land Plans – 1 – 5

Special Category Land Plans - 6 - 10

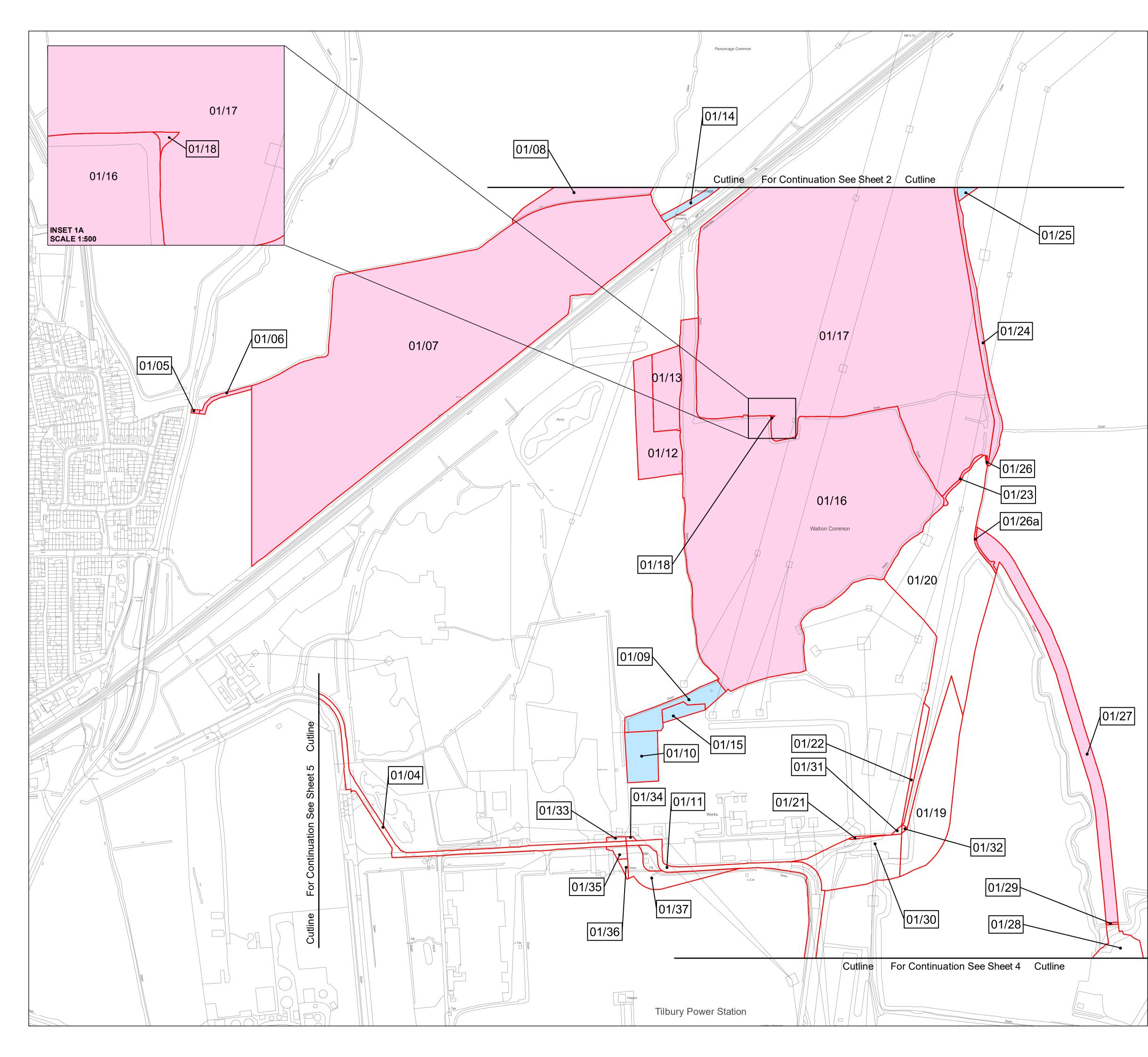




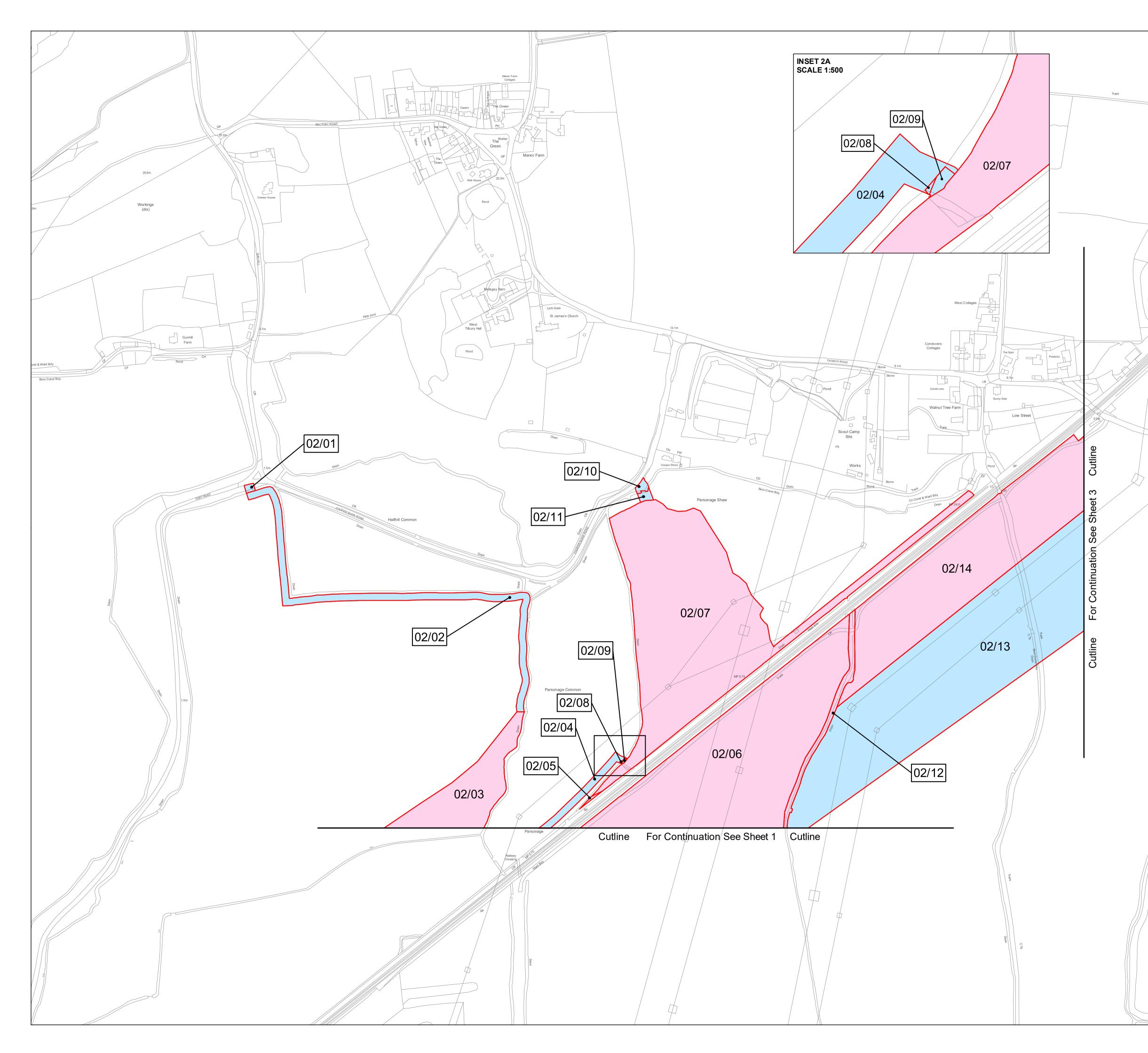




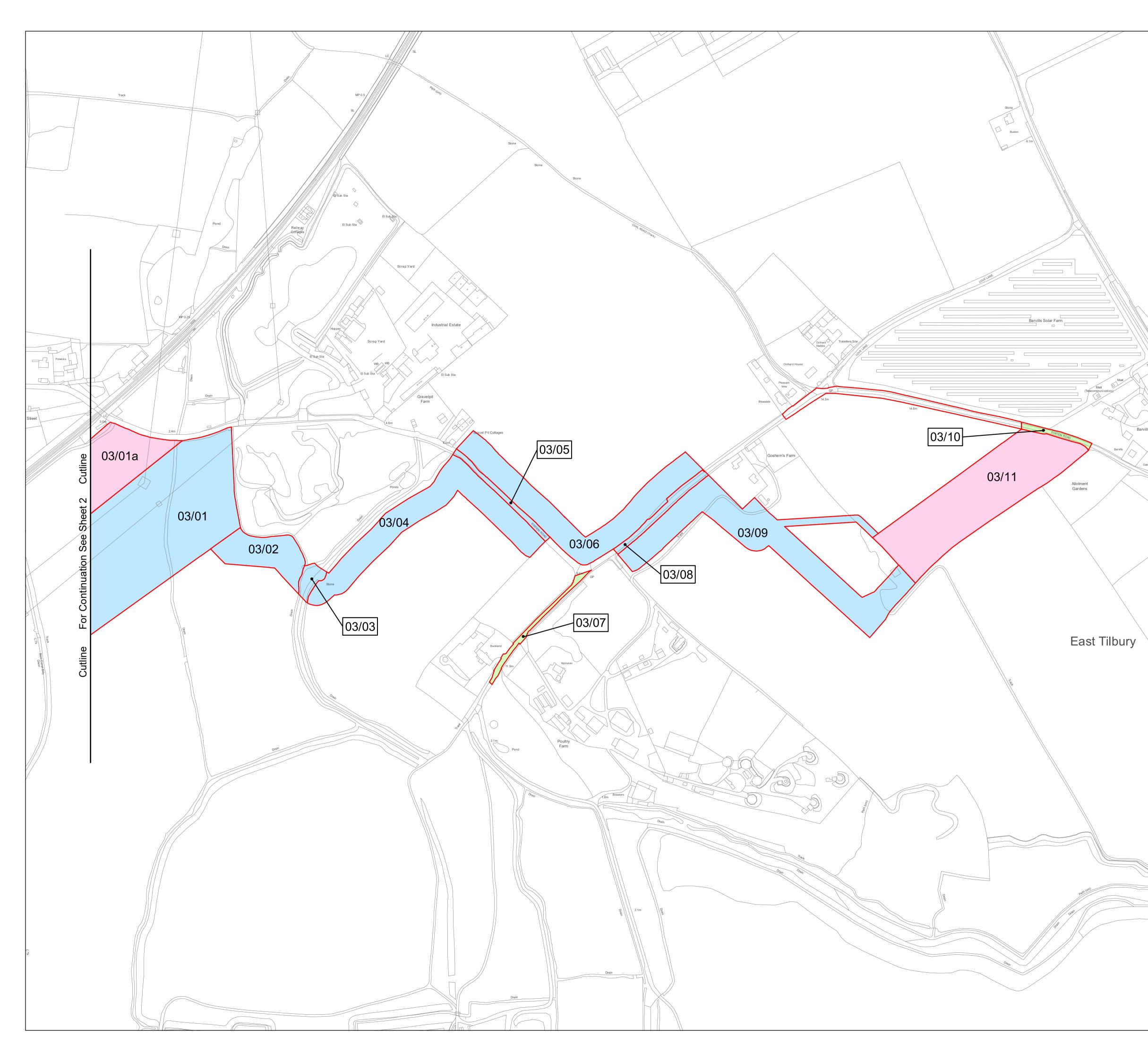
This document is not to be used in whole or in part other than for the intended purpose and project for which it was prepared and provided.



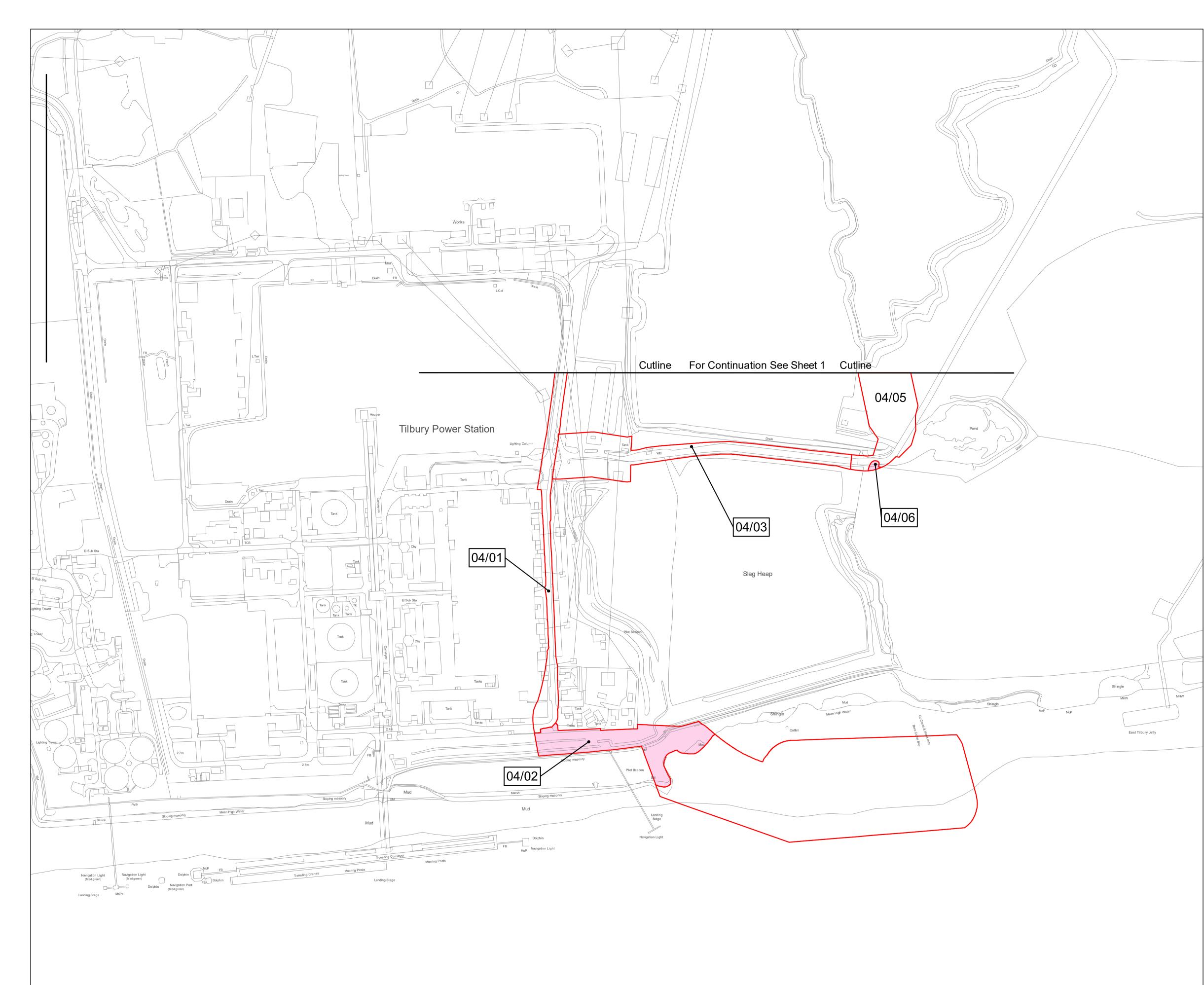
man and and		WestTilbury	
*1 -	Biggi		
hurrock Park	A126		
	家指品提		
	4108g Tilbury		
	5	4	
20	0.35	R	
			and the second
		Contains US da	ata © Crown Copyright and database right 20
Key		· · · · · · · · · · · · · · · · · · ·	
	Permanent F	reehold Acquisition	
	Acquisition o	f Permanent New Rights	
	Plot Boundar	ТУ	
data solely to	enable you to respo	rights 2021 Ordnance Survey 1000 ond to, or interact with, the the org	anisation that provided you with the
data solely to	enable you to respo		anisation that provided you with the
data solely to data. You are form. © Crown cop	enable you to respond not permitted to copy yright material is rep	ond to, or interact with, the the org	anisation that provided you with the y of this data to third parties in any
data solely to data. You are form. © Crown cop from the Contr	enable you to respond not permitted to copy yright material is reponder of HMSO.	ond to, or interact with, the the org py, sub-licence, distribute or sell an	janisation that provided you with the y of this data to third parties in any d Registry under delegated authority
data solely to data. You are form. © Crown cop from the Contr This material formal permise	enable you to respond not permitted to copy yright material is rep roller of HMSO. was last updated in sion of Land Registry	ond to, or interact with, the the org py, sub-licence, distribute or sell any produced with the permission of Lan	anisation that provided you with the y of this data to third parties in any d Registry under delegated authority ibuted, sold or published without the
data solely to data. You are form. © Crown cop from the Contr This material y formal permiss Registry may b	enable you to respond not permitted to cop yright material is rep roller of HMSO. was last updated in sion of Land Registry pe used for legal or c	ond to, or interact with, the the org py, sub-licence, distribute or sell any produced with the permission of Lan 2022 and may not be copied distr y. Only an official copy of a title plan	anisation that provided you with the y of this data to third parties in any d Registry under delegated authority ibuted, sold or published without the n or register obtained from the Land
data solely to data. You are form. © Crown cop from the Contr This material y formal permiss Registry may b	enable you to respond not permitted to cop yright material is rep roller of HMSO. was last updated in sion of Land Registry pe used for legal or c	ond to, or interact with, the the org py, sub-licence, distribute or sell any produced with the permission of Lan 2022 and may not be copied distr y. Only an official copy of a title plan other official purposes. ion licensed under the Open Governr	anisation that provided you with the y of this data to third parties in any d Registry under delegated authority ibuted, sold or published without the n or register obtained from the Land ment Licence v3.0.
data solely to data. You are form. © Crown cop from the Contr This material formal permiss Registry may b May contain per	enable you to respond not permitted to cop yright material is rep roller of HMSO. was last updated in sion of Land Registry pe used for legal or c	ond to, or interact with, the the org py, sub-licence, distribute or sell any produced with the permission of Lan 2022 and may not be copied distr y. Only an official copy of a title plan other official purposes. ion licensed under the Open Governr	panisation that provided you with the y of this data to third parties in any d Registry under delegated authority ributed, sold or published without the n or register obtained from the Land ment Licence v3.0.
data solely to data. You are form. © Crown cop from the Contr This material formal permiss Registry may b May contain per	enable you to respond not permitted to cop yright material is rep roller of HMSO. was last updated in sion of Land Registry pe used for legal or c	ond to, or interact with, the the org py, sub-licence, distribute or sell any produced with the permission of Lan 2022 and may not be copied distr y. Only an official copy of a title plan other official purposes. ion licensed under the Open Governr	panisation that provided you with the y of this data to third parties in any d Registry under delegated authority ributed, sold or published without the n or register obtained from the Land ment Licence v3.0.
data solely to data. You are form. © Crown cop from the Contr This material formal permiss Registry may b May contain per	enable you to respond not permitted to cop yright material is rep roller of HMSO. was last updated in sion of Land Registry pe used for legal or c	ond to, or interact with, the the org py, sub-licence, distribute or sell any produced with the permission of Lan 2022 and may not be copied distr y. Only an official copy of a title plan other official purposes. ion licensed under the Open Governr	panisation that provided you with the y of this data to third parties in any d Registry under delegated authority ributed, sold or published without the n or register obtained from the Land ment Licence v3.0.
data solely to data. You are form. © Crown cop from the Contr This material formal permiss Registry may b May contain per	enable you to respond not permitted to cop yright material is rep roller of HMSO. was last updated in sion of Land Registry pe used for legal or c	ond to, or interact with, the the org py, sub-licence, distribute or sell and croduced with the permission of Lan 2022 and may not be copied distr 2022 and may not be copied distr y. Only an official copy of a title play other official purposes. ion licensed under the Open Governr THURR A Statera	panisation that provided you with the y of this data to third parties in any d Registry under delegated authority ributed, sold or published without the n or register obtained from the Land ment Licence v3.0.
data solely to data. You are form. © Crown cop from the Contr This material formal permiss Registry may b May contain per	enable you to respond not permitted to cop yright material is rep roller of HMSO. was last updated in sion of Land Registry pe used for legal or c	ond to, or interact with, the the org py, sub-licence, distribute or sell and croduced with the permission of Lan 2022 and may not be copied distr 2022 and may not be copied distr y. Only an official copy of a title play other official purposes. ion licensed under the Open Governr THURR A Statera	panisation that provided you with the y of this data to third parties in any d Registry under delegated authority ributed, sold or published without the n or register obtained from the Land ment Licence v3.0.
data solely to data. You are form. © Crown cop from the Contr This material formal permiss Registry may b May contain per	enable you to respond not permitted to cop yright material is rep roller of HMSO. was last updated in sion of Land Registry pe used for legal or c	ond to, or interact with, the the org py, sub-licence, distribute or sell and aroduced with the permission of Lan 2022 and may not be copied distr 2022 and may not be copied distr y. Only an official copy of a title plat other official purposes. ion licensed under the Open Governr THURR A Statera Designer	panisation that provided you with the y of this data to third parties in any d Registry under delegated authority ibuted, sold or published without the n or register obtained from the Land ment Licence v3.0. OCK POWEI Energy company
data solely to data. You are form. © Crown cop from the Contr This material y formal permiss Registry may b May contain po Client	enable you to respond not permitted to cop yright material is rep roller of HMSO. was last updated in sion of Land Registry pe used for legal or c	ond to, or interact with, the the org py, sub-licence, distribute or sell and aroduced with the permission of Lan 2022 and may not be copied distr 2022 and may not be copied distr y. Only an official copy of a title plan other official purposes. ion licensed under the Open Governr THURRO A Statera Designer	panisation that provided you with the y of this data to third parties in any d Registry under delegated authority ibuted, sold or published without the n or register obtained from the Land ment Licence v3.0. OCK POWEF Energy company
data solely to data. You are form. © Crown cop from the Contr This material y formal permiss Registry may b May contain po Client	enable you to respondent permitted to copyright material is reproller of HMSO. Was last updated in sion of Land Registry be used for legal or conduct to the sector information of the sector informatio	ond to, or interact with, the the org py, sub-licence, distribute or sell and conduced with the permission of Land 2022 and may not be copied distr 2022 and may not be copied distr y. Only an official copy of a title plat other official purposes. ion licensed under the Open Governr THURRON A Statera Designer ir Thurrock Flexible	anisation that provided you with the y of this data to third parties in any d Registry under delegated authority ibuted, sold or published without the n or register obtained from the Land
data solely to data. You are form. © Crown cop from the Contr This material y formal permiss Registry may b May contain per Client Client	enable you to respondent permitted to copyright material is reproller of HMSO. Was last updated in sion of Land Registry be used for legal or conduct to the sector information of the sector informatio	ond to, or interact with, the the org py, sub-licence, distribute or sell and conduced with the permission of Lan 2022 and may not be copied distr 2022 and may not be copied distr y. Only an official copy of a title plat other official purposes. ion licensed under the Open Governr Thurrock Statera ir Thurrock Flexible Generation Plant	panisation that provided you with the y of this data to third parties in any d Registry under delegated authority ibuted, sold or published without the n or register obtained from the Land ment Licence v3.0. OCK POWEI Energy company
data solely to data. You are form. © Crown cop from the Contr This material y formal permiss Registry may b May contain per Client Client	enable you to respondent permitted to copyright material is reproller of HMSO. Was last updated in sion of Land Registry be used for legal or conduct to the sector information of the sector informatio	ond to, or interact with, the the org py, sub-licence, distribute or sell and conduced with the permission of Land 2022 and may not be copied distr 2022 and may not be copied distr y. Only an official copy of a title plat other official purposes. ion licensed under the Open Governr THURRON A Statera Designer ir Thurrock Flexible	panisation that provided you with the y of this data to third parties in any d Registry under delegated authority ibuted, sold or published without the n or register obtained from the Land ment Licence v3.0. OCK POWEI E n e r g y c o m p a n
data solely to data. You are form. © Crown cop from the Contr This material y formal permiss Registry may b May contain per Client Client	enable you to respondent permitted to copyright material is reproller of HMSO. Was last updated in sion of Land Registry be used for legal or conduct to the sector information of the sector informatio	ond to, or interact with, the the org py, sub-licence, distribute or sell and 2022 and may not be copied distr 2022 and may not be copied distr 2020 and fill and	panisation that provided you with the y of this data to third parties in any d Registry under delegated authority ibuted, sold or published without the n or register obtained from the Land ment Licence v3.0. OCK POWEI Energy company
data solely to data. You are form. © Crown cop from the Contr This material y formal permiss Registry may b May contain per Client Client	enable you to respondent permitted to copyright material is reproller of HMSO. Was last updated in sion of Land Registry be used for legal or conduct to the sector information of the sector informatio	ond to, or interact with, the the org py, sub-licence, distribute or sell and 2022 and may not be copied distr 2022 and may not be copied distr 2020 and fill and	panisation that provided you with the y of this data to third parties in any d Registry under delegated authority ibuted, sold or published without the n or register obtained from the Land ment Licence v3.0. OCK POWEF Energy company
data solely to data. You are form. © Crown cop from the Contr This material y formal permiss Registry may b May contain per Client Client Project Drawing Tit Doc. Ref.	enable you to respondent permitted to connect permitted to connect permitted to connect prolement of HMSO. was last updated in sign of Land Registry be used for legal or control to the sector information of Land Registry be used for legal or control to the sector information of Land Registry be used for legal or control to the sector information of Land Registry be used for legal or control to the sector information of Land Registry be used for legal or control to the sector information of Land Registry be used for legal or control to the sector information of Land Registry be used for legal or control to the sector information of Land Registry be used for legal or control to the sector information of Land Registry be used for legal or control to the sector information of Land Registry be used for legal or control to the sector information of Land Registry be used for legal or control to the sector information of Land Registry be used for legal or control to the sector information of Land Registry be used for legal or control to the sector information of Land Registry be used for legal or control to the sector information of Land Registry be used for legal or control to the sector information of Land Registry be used for legal or control to the sector information of Land Registry be used for legal or control to the sector information of Land Registry be used for legal or control to the sector information of Land Registry be used for legal or control to the sector information of Land Registry be used for legal or control to the sector information of Land Registry be used for legal or control to the sector information of Land Registry be used for legal or control to the sector information of Land Registry be used for legal or control to the sector information of Land Registry be used for legal or control to the sector information of Land Registry be used for legal or control to the sector information of Land Registry be used for legal or control to the sector information of Land Registry be used for legal or con	ond to, or interact with, the the org py, sub-licence, distribute or sell any produced with the permission of Lan 2022 and may not be copied distr 2022 and may not be copied distr y. Only an official copy of a title plat other official purposes. ion licensed under the Open Governa THURROK A Statera Designer ir Thurrock Flexible Generation Plant Land Plans Sheet 1 of 5 APFP Ref. 5(2)(i)	anisation that provided you with the y of this data to third parties in any d Registry under delegated authority ributed, sold or published without the n or register obtained from the Land ment Licence v3.0. OCK POWEF Energy company frastructure and regeneration
data solely to data. You are form. © Crown cop from the Contr This material y formal permiss Registry may b May contain per Client Client Project Drawing Tit	enable you to respondent permitted to connect permitted to connect permitted to connect permitted to connect permitted in the sion of Land Registry be used for legal or control of the sector information of the sector informati	ond to, or interact with, the the org py, sub-licence, distribute or sell and croduced with the permission of Lan 2022 and may not be copied distry 2019 an official copy of a title plat other official purposes. ion licensed under the Open Governa Thurrock Theorem Thurrock Flexible Generation Plant Internation Plant Land Plans Sheet 1 of 5 APFP Ref. 5(2)(i) Spatial Reference System	anisation that provided you with the y of this data to third parties in any d Registry under delegated authority ributed, sold or published without the n or register obtained from the Land ment Licence v3.0. OCK POWEF Energy company frastructure and regeneration
data solely to data. You are form. © Crown cop from the Contr This material y formal permiss Registry may b May contain per Client Client Project Drawing Tit Doc. Ref. Scale	enable you to respondent permitted to connect permi	ond to, or interact with, the the org py, sub-licence, distribute or sell and croduced with the permission of Lan 2022 and may not be copied distry 2022 and may not be copied distry only an official copy of a title plate other official purposes. ion licensed under the Open Governa Thurrock Theorem Coverna Designer ir Thurrock Flexible Generation Plant Land Plans Sheet 1 of 5 APFP Ref. 5(2)(i) Spatial Reference System	anisation that provided you with the y of this data to third parties in any d Registry under delegated authority ibuted, sold or published without the n or register obtained from the Land ment Licence v3.0. OCCK POWEF Energy company fractructure and regenerated



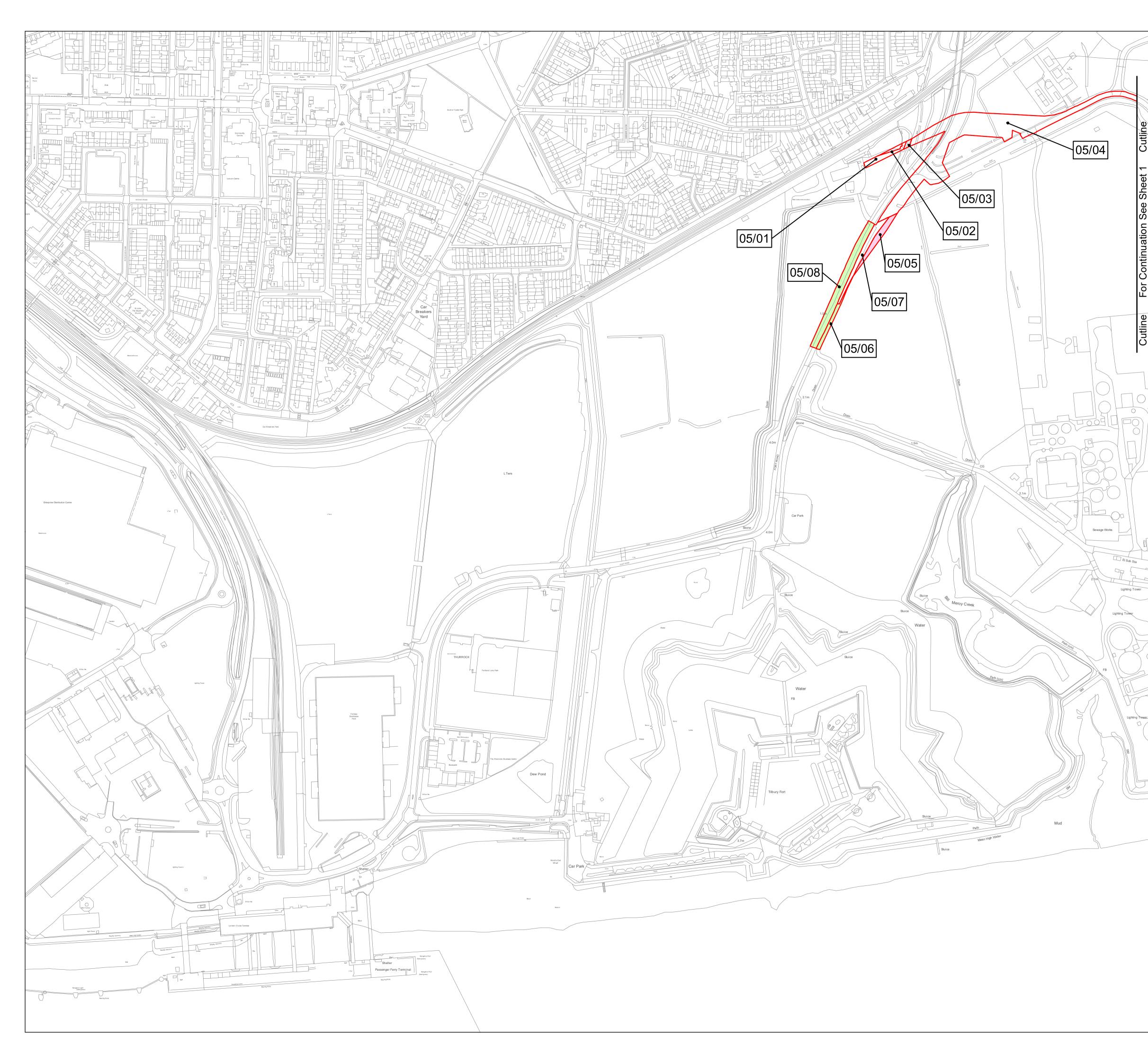
nurrock Park	Biggin Low Street	
Key	Contains OS da	ata © Crown Copyright and database right 20
	nt Freehold Acquisition	
Acquisitio	n of Permanent New Rights	
data solely to enable you to data. You are not permitted to form.	pase rights 2021 Ordnance Survey 1000 respond to, or interact with, the the org o copy, sub-licence, distribute or sell an s reproduced with the permission of Lan	anisation that provided you with the y of this data to third parties in any
 data solely to enable you to data. You are not permitted to form. © Crown copyright material is from the Controller of HMSO. This material was last update 	respond to, or interact with, the the org o copy, sub-licence, distribute or sell an s reproduced with the permission of Lan ed in 2021 and may not be copied distr gistry. Only an official copy of a title pla	anisation that provided you with the y of this data to third parties in any d Registry under delegated authority ributed, sold or published without the
data solely to enable you to data. You are not permitted to form. © Crown copyright material is from the Controller of HMSO. This material was last update formal permission of Land Re Registry may be used for lega May contain public sector infor	respond to, or interact with, the the org o copy, sub-licence, distribute or sell an s reproduced with the permission of Lan ed in 2021 and may not be copied distr gistry. Only an official copy of a title pla	anisation that provided you with the y of this data to third parties in any d Registry under delegated authority ibuted, sold or published without the n or register obtained from the Land
 data solely to enable you to data. You are not permitted to form. © Crown copyright material is from the Controller of HMSO. This material was last update formal permission of Land Re Registry may be used for legal 	respond to, or interact with, the the org o copy, sub-licence, distribute or sell an s reproduced with the permission of Lan ed in 2021 and may not be copied distr egistry. Only an official copy of a title pla I or other official purposes. rmation licensed under the Open Governa THURR A Statera	panisation that provided you with the y of this data to third parties in any d Registry under delegated authority ributed, sold or published without the n or register obtained from the Land ment Licence v3.0.
data solely to enable you to data. You are not permitted to form. © Crown copyright material is from the Controller of HMSO. This material was last update formal permission of Land Re Registry may be used for lega May contain public sector infor	respond to, or interact with, the the org o copy, sub-licence, distribute or sell an s reproduced with the permission of Lan ed in 2021 and may not be copied distr egistry. Only an official copy of a title pla I or other official purposes. rmation licensed under the Open Governm THURR	panisation that provided you with the y of this data to third parties in any d Registry under delegated authority ributed, sold or published without the n or register obtained from the Land ment Licence v3.0.
data solely to enable you to data. You are not permitted to form. © Crown copyright material is from the Controller of HMSO. This material was last update formal permission of Land Re Registry may be used for lega May contain public sector infor	respond to, or interact with, the the org o copy, sub-licence, distribute or sell and s reproduced with the permission of Lan ed in 2021 and may not be copied distri- egistry. Only an official copy of a title pla- il or other official purposes. Internation licensed under the Open Governance THURRENT A Statera Designer	anisation that provided you with the y of this data to third parties in any d Registry under delegated authority fibuted, sold or published without the n or register obtained from the Land ment Licence v3.0. OCK POWEI Energy compan
data solely to enable you to data. You are not permitted to form. © Crown copyright material is from the Controller of HMSO. This material was last update formal permission of Land Re Registry may be used for lega May contain public sector infor Client	respond to, or interact with, the the org o copy, sub-licence, distribute or sell and s reproduced with the permission of Lan ed in 2021 and may not be copied distr egistry. Only an official copy of a title pla or other official purposes. Internation licensed under the Open Governa THURR A Statera Designer	anisation that provided you with the y of this data to third parties in any d Registry under delegated authority ibuted, sold or published without the n or register obtained from the Land ment Licence v3.0. OCK POWEI Energy compan
data solely to enable you to data. You are not permitted to form. © Crown copyright material is from the Controller of HMSO. This material was last update formal permission of Land Re Registry may be used for lega May contain public sector infor Client N A Project	respond to, or interact with, the the org o copy, sub-licence, distribute or sell and s reproduced with the permission of Lan ed in 2021 and may not be copied distri- egistry. Only an official copy of a title pla- il or other official purposes. Internation licensed under the Open Governance THURRENT A Statera Designer	anisation that provided you with the y of this data to third parties in any d Registry under delegated authority fibuted, sold or published without the n or register obtained from the Land ment Licence v3.0. OCK POWEI Energy compan
data solely to enable you to data. You are not permitted to form. © Crown copyright material is from the Controller of HMSO. This material was last update formal permission of Land Re Registry may be used for lega May contain public sector infor Client N A Project	respond to, or interact with, the the org o copy, sub-licence, distribute or sell and s reproduced with the permission of Lan ed in 2021 and may not be copied distri- agistry. Only an official copy of a title pla- il or other official purposes. Imation licensed under the Open Governa Thurrock Tlexible Generation Plant Land Plans	A registry under delegated authority ibuted, sold or published without the n or register obtained from the Land ment Licence v3.0. OCCK POWEI E n e r g y c o m p a n Infrastructure and regeneration
data solely to enable you to data. You are not permitted to form. © Crown copyright material is from the Controller of HMSO. This material was last update formal permission of Land Re Registry may be used for lega May contain public sector infor Client Client Project Drawing Title Doc. Ref.	respond to, or interact with, the the org o copy, sub-licence, distribute or sell an s reproduced with the permission of Lan ed in 2021 and may not be copied distr egistry. Only an official copy of a title pla l or other official purposes. rmation licensed under the Open Governa Thurrock Theorem Designer Thurrock Flexible Generation Plant Land Plans Sheet 2 of 5 APFP Ref. 5(2)(i) 1 Spatial Reference System	anisation that provided you with the y of this data to third parties in any d Registry under delegated authority ibuted, sold or published without the n or register obtained from the Land ment Licence v3.0. OCCK POWEI Energy compan Coccoon



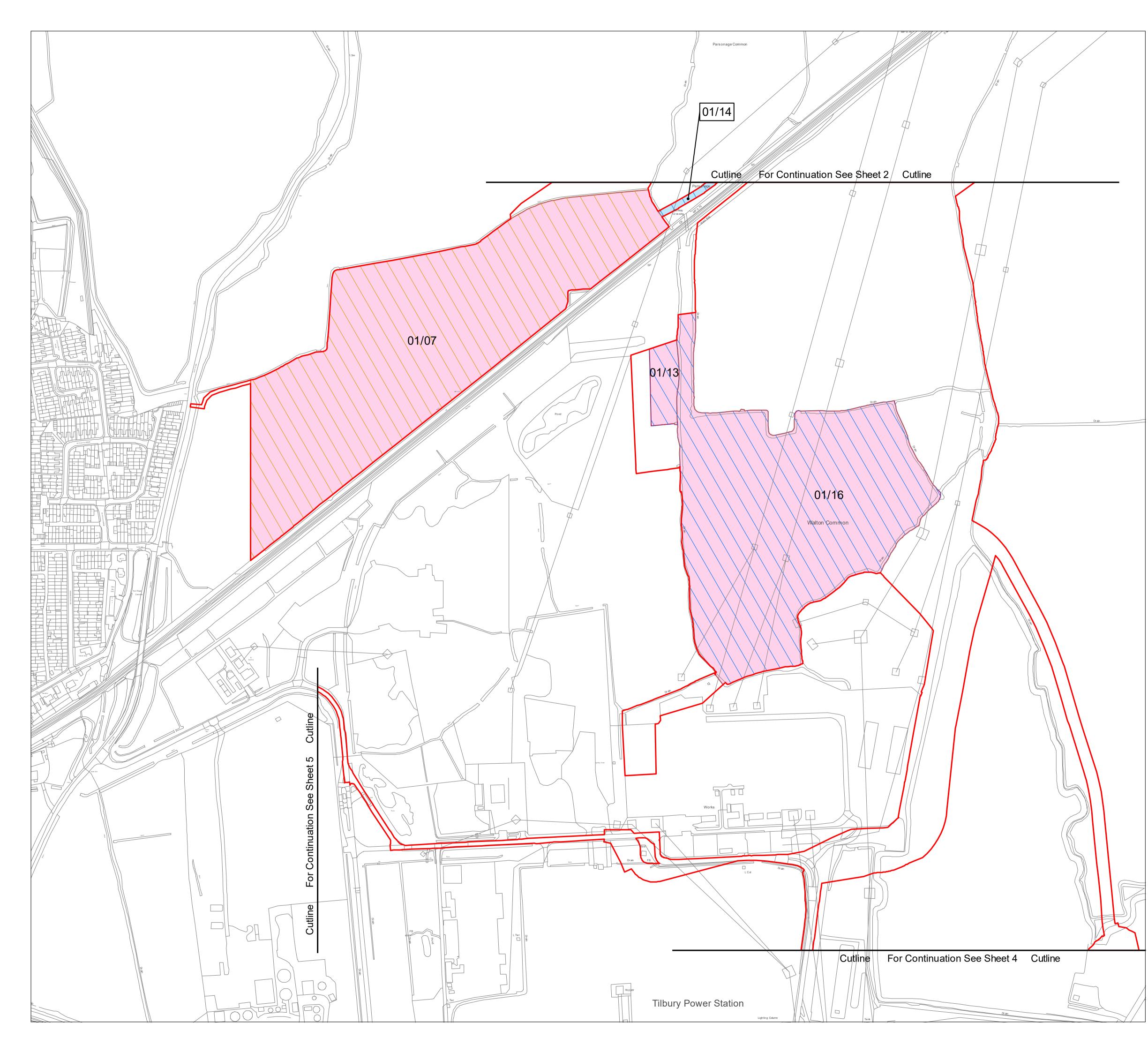
al al a	St Mary		Aller	5. []	
1 pp	Biggin	WestTilbury			
urrock Park	Biggi	Lowstree		>	
			Ne	AT D	
ATOR	filbury		14		
	5				
	UMA	E			
			1		-420
- Bashanilla	12 mm	Co	ontains OS data ©	Crown Copyright and	database right 20
Key	. –				
		reehold Acquisitio			
	quisition of	Permanent New	Rights		
Те	mporary Po	ossession			
PI	ot Boundary	/			
	and databases r	ighte 2021 Ordnance St	1000216	72 You gro pormi	ttod to upp th
data solely to enab data. You are not p	le you to respo	ights 2021 Ordnance Su nd to, or interact with, t y, sub-licence, distribute	the the organis	ation that provided	d you with the
data solely to enab data. You are not p form.	le you to respo ermitted to cop	nd to, or interact with, t y, sub-licence, distribute	the the organis e or sell any of	ation that provided this data to third p	d you with the parties in any
data solely to enab data. You are not p form. © Crown copyright from the Controller of	le you to respo ermitted to cop material is repr of HMSO.	nd to, or interact with, t y, sub-licence, distribute oduced with the permise	the the organis e or sell any of sion of Land Re	ation that provided this data to third p egistry under deleg	d you with the parties in any gated authorit
data solely to enab data. You are not p form. © Crown copyright from the Controller This material was I formal permission of	le you to respo ermitted to copy material is repr of HMSO. ast updated in 2 of Land Registry	nd to, or interact with, t y, sub-licence, distribute	the the organis e or sell any of sion of Land Re opied distribute	ation that provided this data to third p egistry under deleg ed, sold or publish	d you with the parties in any gated authority ed without the
data solely to enab data. You are not p form. © Crown copyright from the Controller of This material was I formal permission of Registry may be use	le you to respo ermitted to copy material is repr of HMSO. ast updated in 2 of Land Registry ed for legal or ot	nd to, or interact with, t y, sub-licence, distribute oduced with the permise 2022 and may not be co . Only an official copy o	the the organis or sell any of sion of Land Re opied distribute f a title plan or	ation that provided this data to third p egistry under deleg ed, sold or publish register obtained	d you with the parties in any gated authority ed without the
data solely to enab data. You are not p form. © Crown copyright from the Controller of This material was I formal permission of Registry may be use	le you to respo ermitted to copy material is repr of HMSO. ast updated in 2 of Land Registry ed for legal or ot	nd to, or interact with, t y, sub-licence, distribute oduced with the permiss 2022 and may not be co . Only an official copy of her official purposes. on licensed under the Op	the the organis or sell any of sion of Land Re opied distribute f a title plan or en Government	ation that provided this data to third p egistry under deleg ed, sold or publish register obtained t Licence v3.0.	d you with the parties in any gated authority ed without the from the Lanc
data solely to enab data. You are not p form. © Crown copyright from the Controller This material was I formal permission of Registry may be us May contain public	le you to respo ermitted to copy material is repr of HMSO. ast updated in 2 of Land Registry ed for legal or ot	nd to, or interact with, t y, sub-licence, distribute oduced with the permise 2022 and may not be co . Only an official copy of her official purposes. on licensed under the Op	the the organis e or sell any of sion of Land Re opied distribute f a title plan or en Government	eation that provided this data to third p egistry under deleg ed, sold or publish register obtained t Licence v3.0.	d you with the parties in any gated authority ed without the from the Land
data solely to enab data. You are not p form. © Crown copyright from the Controller This material was I formal permission of Registry may be us May contain public	le you to respo ermitted to copy material is repr of HMSO. ast updated in 2 of Land Registry ed for legal or ot	nd to, or interact with, to y, sub-licence, distribute oduced with the permise 2022 and may not be co . Only an official copy of her official purposes. on licensed under the Op	the the organis e or sell any of sion of Land Re opied distribute f a title plan or en Government	ation that provided this data to third p egistry under deleg ed, sold or publish register obtained t Licence v3.0.	d you with the parties in any gated authority ed without the from the Land
data solely to enab data. You are not p form. © Crown copyright from the Controller This material was I formal permission of Registry may be us May contain public	le you to respo ermitted to copy material is repr of HMSO. ast updated in 2 of Land Registry ed for legal or ot	nd to, or interact with, t y, sub-licence, distribute oduced with the permise 2022 and may not be co . Only an official copy of her official purposes. on licensed under the Op	the the organis e or sell any of sion of Land Re opied distribute f a title plan or en Government	eation that provided this data to third p egistry under deleg ed, sold or publish register obtained t Licence v3.0.	d you with the parties in any gated authority ed without the from the Land
data solely to enab data. You are not p form. © Crown copyright from the Controller This material was I formal permission of Registry may be us May contain public	le you to respo ermitted to copy material is repr of HMSO. ast updated in 2 of Land Registry ed for legal or ot	nd to, or interact with, to y, sub-licence, distribute oduced with the permise 2022 and may not be co . Only an official copy of her official purposes. on licensed under the Op	the the organis e or sell any of sion of Land Re opied distribute f a title plan or en Government	eation that provided this data to third p egistry under deleg ed, sold or publish register obtained t Licence v3.0.	d you with the parties in any gated authority ed without the from the Land
data solely to enab data. You are not p form. © Crown copyright from the Controller This material was I formal permission of Registry may be us May contain public	le you to respo ermitted to copy material is repr of HMSO. ast updated in 2 of Land Registry ed for legal or ot	nd to, or interact with, f y, sub-licence, distribute oduced with the permise 2022 and may not be ca . Only an official copy of her official purposes. on licensed under the Op THU A Stat	the the organis e or sell any of sion of Land Re opied distribute f a title plan or on Government JRRRO tera Er	eation that provided this data to third p egistry under deleg ed, sold or publish register obtained t Licence v3.0.	d you with the barties in any gated authority ed without the from the Land
data solely to enab data. You are not p form. © Crown copyright from the Controller of This material was I formal permission of Registry may be use May contain public Client	le you to respo ermitted to copy material is repr of HMSO. ast updated in 2 of Land Registry ed for legal or ot	nd to, or interact with, to y, sub-licence, distribute oduced with the permise 2022 and may not be co . Only an official copy of her official purposes. on licensed under the Op	the the organis e or sell any of sion of Land Re opied distribute f a title plan or en Government JRRRO t e r a E r	ed, sold or publish register obtained t Licence v3.0.	d you with the barties in any gated authority ed without the from the Land
data solely to enab data. You are not p form. © Crown copyright from the Controller of This material was I formal permission of Registry may be use May contain public Client	le you to respo ermitted to copy material is repr of HMSO. ast updated in 2 of Land Registry ed for legal or ot	nd to, or interact with, f y, sub-licence, distribute oduced with the permise 2022 and may not be co . Only an official copy o her official purposes. on licensed under the Op THUC A Stat Designer	the the organis e or sell any of sion of Land Re opied distribute f a title plan or en Government JRRRO t e r a E r	ed, sold or publish register obtained t Licence v3.0.	d you with the barties in any gated authority ed without the from the Land
data solely to enab data. You are not p form. © Crown copyright from the Controller of This material was I formal permission of Registry may be us May contain public Client N Project	le you to respo ermitted to copy material is repr of HMSO. ast updated in 2 of Land Registry ed for legal or ot	nd to, or interact with, f y, sub-licence, distribute oduced with the permise 2022 and may not be ca . Only an official copy of her official purposes. on licensed under the Op THU A Stat Designer Thurrock Flex Generation P Land Plans	the the organis or sell any of sion of Land Re opied distribute f a title plan or on Government JRRRO tera Er infre kible lant	ed, sold or publish register obtained t Licence v3.0.	d you with the barties in any gated authority ed without the from the Land DWE o m p a n
data solely to enab data. You are not p form. © Crown copyright from the Controller of This material was I formal permission of Registry may be us May contain public Client N Project	le you to respo ermitted to copy material is repr of HMSO. ast updated in 2 of Land Registry ed for legal or ot	nd to, or interact with, f y, sub-licence, distribute oduced with the permise 2022 and may not be ca . Only an official copy of her official purposes. on licensed under the Op THURD A Stat Designer Thurrock Flex Generation P	the the organis or sell any of sion of Land Re opied distribute f a title plan or on Government JRRRO tera Er infre kible lant	ed, sold or publish register obtained t Licence v3.0.	d you with the barties in any gated authority ed without the from the Land
data solely to enab data. You are not p form. © Crown copyright from the Controller of This material was I formal permission of Registry may be use May contain public of Client Client N Project Drawing Title	le you to respo ermitted to copy material is repr of HMSO. ast updated in 2 of Land Registry ed for legal or ot	nd to, or interact with, f y, sub-licence, distribute oduced with the permise 2022 and may not be co . Only an official copy of her official purposes. on licensed under the Op THU A Stat Designer Thurrock Flex Generation P Land Plans Sheet 3 of	the the organis or sell any of sion of Land Re opied distribute f a title plan or on Government JRRRO tera Er infre kible lant	eqistry under deleged, sold or publish register obtained this data to third provided the contract of the register obtained the regis	d you with the barties in any gated authority ed without the from the Land
data solely to enab data. You are not p form. © Crown copyright from the Controller of This material was I formal permission of Registry may be us May contain public Client Client Project Drawing Title Doc. Ref. 2.2	le you to respo ermitted to copy material is repr of HMSO. ast updated in 2 of Land Registry ed for legal or ot sector information	APFP Ref. 5(2)(j	the the organis or sell any of sion of Land Re opied distribute f a title plan or on Government URRO tera Er infre kible lant S 5	egistry under deleged, sold or publish register obtained to third provided to the register obtained to the register obtai	d you with the barties in any gated authority and without the from the Land DWEP or m p a n
data solely to enab data. You are not p form. © Crown copyright from the Controller of This material was I formal permission of Registry may be us May contain public Client Client Project Drawing Title Doc. Ref. 2.2 Scale 1:2,	le you to respo ermitted to copy material is repr of HMSO. ast updated in 2 of Land Registry ed for legal or ot sector information sector information 2 2 500 @ A1	APFP Ref. 5(2)(i Spatial Reference	the the organis or sell any of sion of Land Re opied distribute f a title plan or on Government URRO tera Er infre kible lant S 5	eqistry under deleged, sold or publish register obtained to third provided to the register obtained to the register obtai	d you with the barties in any gated authority and without the from the Land
data solely to enab data. You are not p form. © Crown copyright from the Controller of This material was I formal permission of Registry may be us May contain public Client Client Project Drawing Title Doc. Ref. 2.2 Scale 1:2,	Ie you to respo permitted to copy material is reprof of HMSO. ast updated in 2 of Land Registry ed for legal or ot sector information sector information 2 500 @ A1	APFP Ref. 5(2)(j	the the organis e or sell any of sion of Land Re opied distribute f a title plan or on Government JRRO tera Er infre dible lant S 5	ation that provided this data to third p egistry under deleg ed, sold or publish register obtained t Licence v3.0. CCC PC nergy co setructure and Revision Date British N 	d you with the barties in any gated authority and without the from the Land DWEP or m p a n



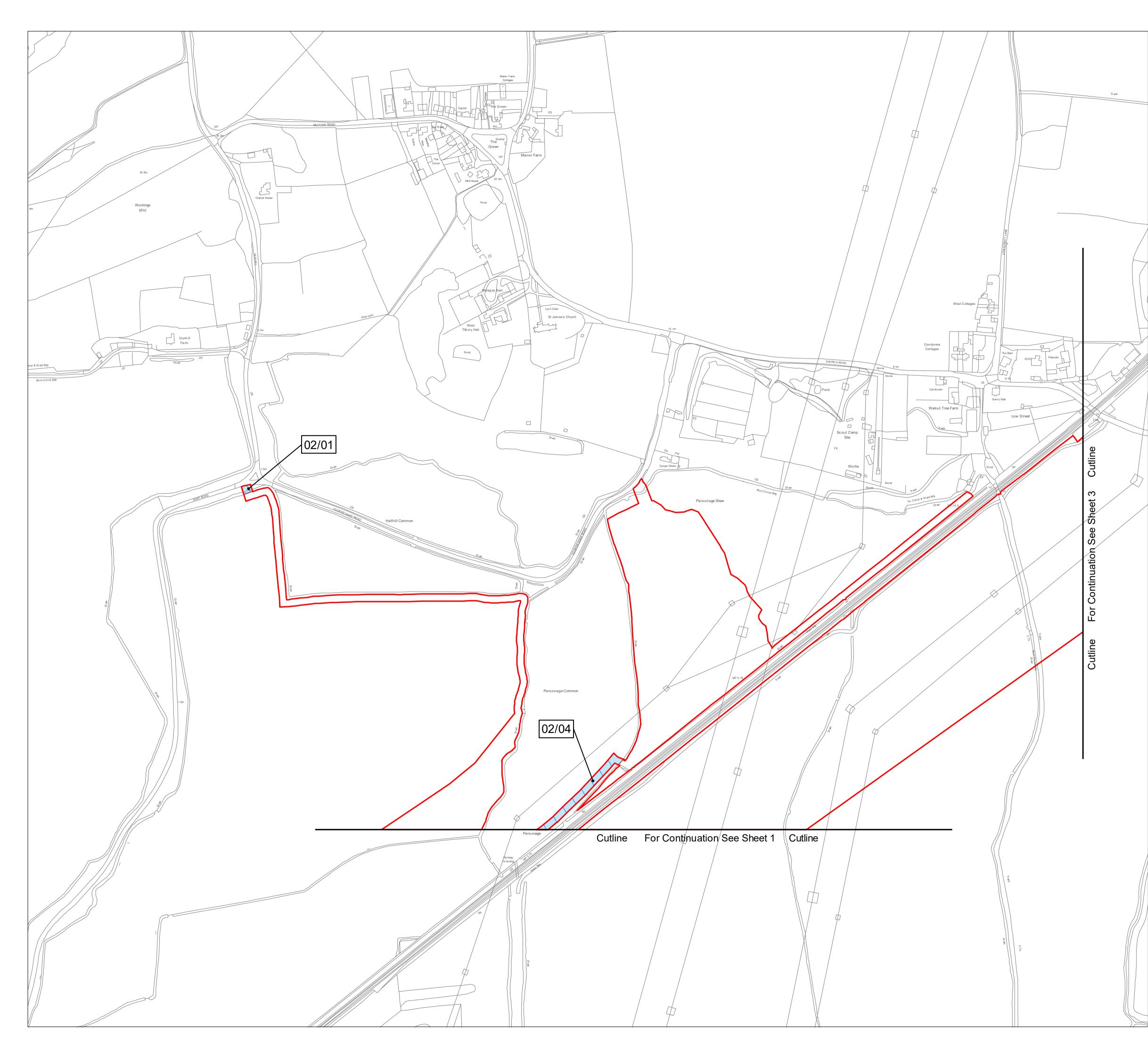
hurrock Park	St Mary Biggi	in Uest Tilbury	
Port		Contains OS data	a © Crown Copyright and database right 202
Key	Permanent F	reehold Acquisition	
	Plot Boundar		
		, ,	
data solely to	o enable you to respo	rights 2021 Ordnance Survey 10003 ond to, or interact with, the the organ py, sub-licence, distribute or sell any	nisation that provided you with the
data solely to data. You are form. © Crown co	o enable you to respo e not permitted to cop	ond to, or interact with, the the organ	nisation that provided you with the of this data to third parties in any
data solely to data. You are form. © Crown co from the Con This material formal permis	p enable you to response on t permitted to cop pyright material is rep troller of HMSO. was last updated in ssion of Land Registr	ond to, or interact with, the the organ py, sub-licence, distribute or sell any produced with the permission of Land 2022 and may not be copied distrib y. Only an official copy of a title plan	nisation that provided you with the of this data to third parties in any Registry under delegated authority buted, sold or published without the
data solely to data. You are form. © Crown co from the Con This material formal permis Registry may	pyright material is rep troller of HMSO. was last updated in ssion of Land Registr be used for legal or o	ond to, or interact with, the the organ py, sub-licence, distribute or sell any produced with the permission of Land 2022 and may not be copied distrib y. Only an official copy of a title plan	nisation that provided you with the of this data to third parties in any Registry under delegated authority puted, sold or published without the or register obtained from the Land
data solely to data. You are form. © Crown co from the Con This material formal permis Registry may	pyright material is rep troller of HMSO. was last updated in ssion of Land Registr be used for legal or o	ond to, or interact with, the the organ py, sub-licence, distribute or sell any produced with the permission of Land 2022 and may not be copied distrib y. Only an official copy of a title plan other official purposes. ion licensed under the Open Governme	nisation that provided you with the of this data to third parties in any Registry under delegated authority outed, sold or published without the or register obtained from the Land ent Licence v3.0.
data solely to data. You are form. © Crown co from the Con This material formal permis Registry may May contain	pyright material is rep troller of HMSO. was last updated in ssion of Land Registr be used for legal or o	ond to, or interact with, the the organ py, sub-licence, distribute or sell any produced with the permission of Land 2022 and may not be copied distrib y. Only an official copy of a title plan other official purposes. ion licensed under the Open Governme THURR A Statera E	nisation that provided you with the of this data to third parties in any Registry under delegated authority outed, sold or published without the or register obtained from the Land ent Licence v3.0.
data solely to data. You are form. © Crown co from the Con This material formal permis Registry may May contain	pyright material is rep troller of HMSO. was last updated in ssion of Land Registr be used for legal or o	ond to, or interact with, the the organ py, sub-licence, distribute or sell any produced with the permission of Land 2022 and may not be copied distrib y. Only an official copy of a title plan other official purposes. ion licensed under the Open Governme THURR A Statera E Designer	nisation that provided you with the of this data to third parties in any Registry under delegated authority outed, sold or published without the or register obtained from the Land ent Licence v3.0.
data solely to data. You are form. © Crown co from the Con This material formal permis Registry may May contain	pyright material is rep troller of HMSO. was last updated in ssion of Land Registr be used for legal or o	ond to, or interact with, the the organ py, sub-licence, distribute or sell any produced with the permission of Land 2022 and may not be copied distrib y. Only an official copy of a title plan other official purposes. ion licensed under the Open Governme THURR A Statera E Designer	nisation that provided you with the of this data to third parties in any Registry under delegated authority outed, sold or published without the or register obtained from the Land ent Licence v3.0.
data solely to data. You are form. © Crown co from the Con This material formal permis Registry may May contain Client Project	pyright material is rep troller of HMSO. was last updated in ssion of Land Registr be used for legal or c public sector informati	ond to, or interact with, the the organ py, sub-licence, distribute or sell any produced with the permission of Land 2022 and may not be copied distrib y. Only an official copy of a title plan other official purposes. ion licensed under the Open Governme THURRIC A Statera E Designer	nisation that provided you with the of this data to third parties in any Registry under delegated authority outed, sold or published without the or register obtained from the Land ent Licence v3.0.
data solely to data. You are form. © Crown co from the Con This material formal permis Registry may May contain Client	pyright material is rep troller of HMSO. was last updated in ssion of Land Registr be used for legal or c public sector informati	ond to, or interact with, the the organ py, sub-licence, distribute or sell any produced with the permission of Land 2022 and may not be copied distrib y. Only an official copy of a title plan other official purposes. ion licensed under the Open Governme Thurrock Flexible	nisation that provided you with the of this data to third parties in any Registry under delegated authority outed, sold or published without the or register obtained from the Land ent Licence v3.0.
data solely to data. You are form. © Crown co from the Con This material formal permis Registry may May contain Client Project	pyright material is rep troller of HMSO. was last updated in ssion of Land Registr be used for legal or of public sector information N	ond to, or interact with, the the organ py, sub-licence, distribute or sell any produced with the permission of Land 2022 and may not be copied distrib y. Only an official copy of a title plan other official purposes. ion licensed under the Open Governme Thurrock Theorem 1 Designer inf Thurrock Flexible Generation Plant Land Plans Sheet 4 of 5	nisation that provided you with the of this data to third parties in any Registry under delegated authority outed, sold or published without the or register obtained from the Land ent Licence v3.0.
data solely to data. You are form. © Crown co from the Con This material formal permis Registry may May contain Client Client Project Drawing Tr	pyright material is rep troller of HMSO. was last updated in ssion of Land Registr be used for legal or c public sector informati	ond to, or interact with, the the organ py, sub-licence, distribute or sell any produced with the permission of Land 2022 and may not be copied distrib y. Only an official copy of a title plan other official purposes. ion licensed under the Open Governme Thurrock Theorem 1 Designer Inf Thurrock Flexible Generation Plant Land Plans Sheet 4 of 5	nisation that provided you with the of this data to third parties in any Registry under delegated authority outed, sold or published without the or register obtained from the Land ent Licence v3.0.
data solely to data. You are form. © Crown co from the Con This material formal permis Registry may May contain Client Client Project Drawing T Doc. Ref. Scale	2.2	ond to, or interact with, the the organ py, sub-licence, distribute or sell any produced with the permission of Land 2022 and may not be copied distrib y. Only an official copy of a title plan other official purposes. ion licensed under the Open Governme THURRON A Statera E Designer inf Thurrock Flexible Generation Plant Land Plans Sheet 4 of 5	Inisation that provided you with the of this data to third parties in any Registry under delegated authority outed, sold or published without the or register obtained from the Land ent Licence v3.0. OCK POWEF In ergy company indextructure and regeneration indextructure and regeneration indextructure and regeneration Revision 007 Date 23/02/202 British National Grid



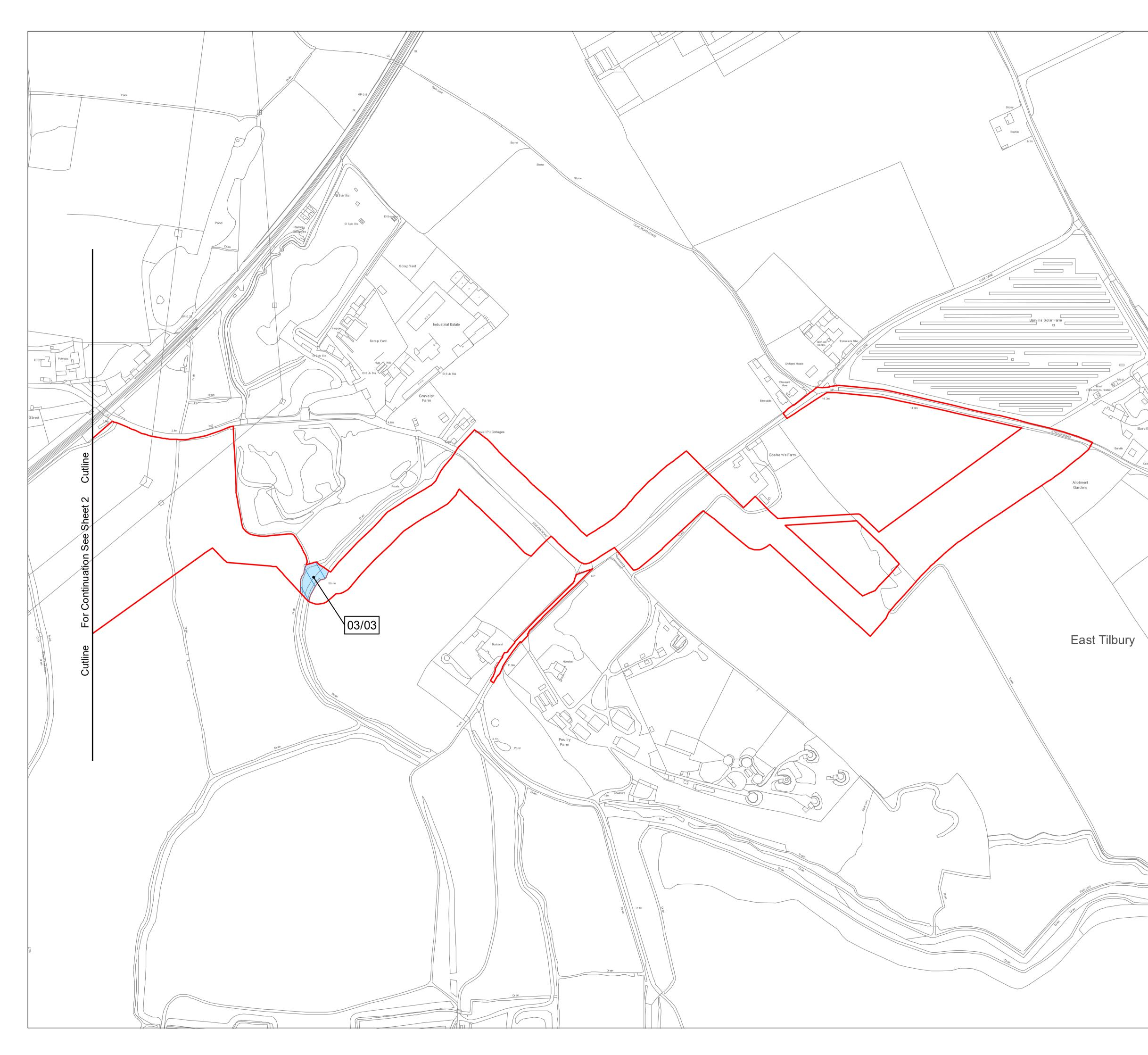
	KEY PLAN St Mary West Tilbury
	Thurrook Park
	Contains OS data © Crown Copyright and database right 2020
	Кеу
	Permanent Freehold Acquisition
	Temporary Possession
	Plot Boundary
Γ	
Ţ	
r L	
$\langle \rangle$	
	© Crown copyright and database rights 2021 Ordnance Survey 100031673. You are permitted to use this data solely to enable you to respond to, or interact with, the the organisation that provided you with the data. You are not permitted to copy, sub-licence, distribute or sell any of this data to third parties in any form.
	© Crown copyright material is reproduced with the permission of Land Registry under delegated authority from the Controller of HMSO.
	This material was last updated in 2022 and may not be copied distributed, sold or published without the formal permission of Land Registry. Only an official copy of a title plan or register obtained from the Land Registry may be used for legal or other official purposes.
2	May contain public sector information licensed under the Open Government Licence v3.0.
2	Client
	N Designer
	ardent
	Project Thurrock Flexible
	Generation Plant Drawing Title
	Land Plans Sheet 5 of 5
	Doc. Ref. APFP Ref. Revision 007 2.2 5(2)(i) Date 23/02/2022
	Scale 1:2,500 @ A1 Spatial Reference System British National Grid
	Drawn ByChecked ByApproved ByI.MaximA.PagonisP.Gibbard
	Drawing reference 007_ARDG_STATERA_THRCK_DCO_Land_Plans
1	This document is not to be used in whole or in part other than for the intended purpose and project for which it was prepared and provided.



KEY PLAN				
		13	12 x 1	}
	West Tilb	ury		
	gin 2	Low Street	\geq	
VISE		× ×		
「「「「」「「「」」	17		2	
ATOR Tilbury		$\gamma \lambda = 1$		
5				
		Contains OS	∂ data © Crown Copyrig	ht a <mark>nd d</mark> atabase right 20
Key				
	non Land par	cels		
	-			
Repla	cement Com	mon Land		
Perma	anent Freeho	ld Acquisition		
Acqui	sition of Perm	nanent New Rights	6	
· · ·		5		
© Crown copyright and data solely to enable yo				
© Crown copyright and data solely to enable yo data. You are not permi form.	ou to respond to, o	or interact with, the the	organisation that pro	vided you with the
data solely to enable yo data. You are not permi form. © Crown copyright mate	ou to respond to, c tted to copy, sub-li erial is reproduced	or interact with, the the icence, distribute or sell	organisation that pro any of this data to the	vided you with the hird parties in any
data solely to enable yo data. You are not permi form. © Crown copyright mate from the Controller of HM	ou to respond to, c tted to copy, sub-li erial is reproduced SO.	or interact with, the the icence, distribute or sell with the permission of L	organisation that pro any of this data to the and Registry under o	vided you with the hird parties in any delegated authority
data solely to enable yo data. You are not permi form. © Crown copyright mate from the Controller of HM This material was last u formal permission of Lar	bu to respond to, o tted to copy, sub-li erial is reproduced SO. pdated in 2021 ar nd Registry. Only a	or interact with, the the icence, distribute or sell with the permission of L and may not be copied d an official copy of a title	any of this data to the any of this data to the any of this data to the and Registry under of a sold or put	vided you with the hird parties in any delegated authority blished without the
data solely to enable yo data. You are not permi form. © Crown copyright mate from the Controller of HM This material was last u formal permission of Lar Registry may be used fo	bu to respond to, of tted to copy, sub-li erial is reproduced SO. pdated in 2021 ar nd Registry. Only a r legal or other offic	or interact with, the the icence, distribute or sell with the permission of L and may not be copied d an official copy of a title ial purposes.	any of this data to the any of this data to the any of this data to the and Registry under one and Registry under one and register obtain plan or register obtain	vided you with the hird parties in any delegated authority ablished without the ined from the Land
data solely to enable yo data. You are not permi form. © Crown copyright mate from the Controller of HM This material was last u formal permission of Lar Registry may be used fo May contain public secto	bu to respond to, of tted to copy, sub-li erial is reproduced SO. pdated in 2021 ar nd Registry. Only a r legal or other offic	or interact with, the the icence, distribute or sell with the permission of L and may not be copied d an official copy of a title ial purposes.	any of this data to the any of this data to the any of this data to the and Registry under one and Registry under one and register obtain plan or register obtain	vided you with the hird parties in any delegated authority ablished without the ined from the Land
data solely to enable yo data. You are not permi form. © Crown copyright mate from the Controller of HM This material was last u formal permission of Lar Registry may be used fo	bu to respond to, of tted to copy, sub-li erial is reproduced SO. pdated in 2021 ar nd Registry. Only a r legal or other offic	or interact with, the the icence, distribute or sell with the permission of L nd may not be copied d an official copy of a title ial purposes. sed under the Open Gove	organisation that pro any of this data to the and Registry under of istributed, sold or pu plan or register obtain rnment Licence v3.0.	vided you with the hird parties in any delegated authority iblished without the ined from the Land
data solely to enable yo data. You are not permi form. © Crown copyright mate from the Controller of HM This material was last u formal permission of Lar Registry may be used fo May contain public secto	bu to respond to, of tted to copy, sub-li erial is reproduced SO. pdated in 2021 ar nd Registry. Only a r legal or other offic	or interact with, the the icence, distribute or sell with the permission of L an official copy of a title ial purposes. sed under the Open Gove	any of this data to the any of this data to the any of this data to the and Registry under or istributed, sold or purplan or register obtain any plan the context of the sold or purplan or register obtain any plan the context of the sold or purplan or register obtain any plan the context of the sold or purplan or register obtain any plan the context of the sold or purplan or register obtain any plan the context of the sold or purplan or register obtain any plan the context of the sold or purplan or register obtain any plan the context of the sold or purplan the context of the context of the sold or purplan the context of the cont	vided you with the hird parties in any delegated authority iblished without the ined from the Land POWEI
data solely to enable yo data. You are not permi form. © Crown copyright mate from the Controller of HM This material was last u formal permission of Lar Registry may be used fo May contain public secto	bu to respond to, of tted to copy, sub-li erial is reproduced SO. pdated in 2021 ar nd Registry. Only a r legal or other offic	or interact with, the the icence, distribute or sell with the permission of L nd may not be copied d an official copy of a title ial purposes. sed under the Open Gove	any of this data to the any of this data to the any of this data to the and Registry under or istributed, sold or purplan or register obtain any plan the context of the sold or purplan or register obtain any plan the context of the sold or purplan or register obtain any plan the context of the sold or purplan or register obtain any plan the context of the sold or purplan or register obtain any plan the context of the sold or purplan or register obtain any plan the context of the sold or purplan or register obtain any plan the context of the sold or purplan the context of the context of the sold or purplan the context of the cont	vided you with the hird parties in any delegated authority iblished without the ined from the Land POWEI
data solely to enable yo data. You are not permi form. © Crown copyright mate from the Controller of HM This material was last u formal permission of Lar Registry may be used fo May contain public secto	bu to respond to, of tted to copy, sub-li erial is reproduced SO. pdated in 2021 ar nd Registry. Only a r legal or other offic	or interact with, the the icence, distribute or sell with the permission of L an official copy of a title ial purposes. sed under the Open Gove THURI A Statera	any of this data to the any of this data to the any of this data to the and Registry under or istributed, sold or purplan or register obtain any plan the context of the sold or purplan or register obtain any plan the context of the sold or purplan or register obtain any plan the context of the sold or purplan or register obtain any plan the context of the sold or purplan or register obtain any plan the context of the sold or purplan or register obtain any plan the context of the sold or purplan or register obtain any plan the context of the sold or purplan the context of the context of the sold or purplan the context of the cont	vided you with the hird parties in any delegated authority iblished without the ined from the Land POWEI
data solely to enable yo data. You are not permi form. © Crown copyright mate from the Controller of HM This material was last u formal permission of Lar Registry may be used fo May contain public secto	pu to respond to, of the to copy, sub-li- erial is reproduced SO. pdated in 2021 ar nd Registry. Only a r legal or other offic r information licens	or interact with, the the icence, distribute or sell with the permission of L an official copy of a title ial purposes. sed under the Open Gove THURI A Statera	any of this data to the any of this data to the any of this data to the and Registry under or istributed, sold or purplan or register obtain any plan the context of the sold or purplan or register obtain any plan the context of the sold or purplan or register obtain any plan the context of the sold or purplan or register obtain any plan the context of the sold or purplan or register obtain any plan the context of the sold or purplan or register obtain any plan the context of the sold or purplan or register obtain any plan the context of the sold or purplan the context of the context of the sold or purplan the context of the cont	vided you with the hird parties in any delegated authority iblished without the ined from the Land POWEI
data solely to enable yo data. You are not permi form. © Crown copyright mate from the Controller of HM This material was last u formal permission of Lar Registry may be used fo May contain public secto	pu to respond to, of the to copy, sub-li- erial is reproduced SO. pdated in 2021 ar nd Registry. Only a r legal or other offic r information licens	or interact with, the the icence, distribute or sell with the permission of L an official copy of a title ial purposes. sed under the Open Gove THURI A Statera	any of this data to the any of this data to the any of this data to the and Registry under or istributed, sold or purplan or register obtain any of register obtain the angle of the angle	vided you with the hird parties in any delegated authority ablished without the ined from the Land POWER c o m p a n
data solely to enable yo data. You are not permi form. © Crown copyright mate from the Controller of HM This material was last u formal permission of Lar Registry may be used fo May contain public secto	pu to respond to, of the to copy, sub-li- erial is reproduced SO. pdated in 2021 ar nd Registry. Only a r legal or other offic r information licens Design	or interact with, the the icence, distribute or sell with the permission of L and may not be copied d an official copy of a title tial purposes. Sed under the Open Gove	any of this data to the any of this data to the any of this data to the and Registry under or istributed, sold or purplan or register obtain any of register obtain the angle of the angle	vided you with the hird parties in any delegated authority iblished without the ined from the Land POWEI
data solely to enable yo data. You are not permi form. © Crown copyright mate from the Controller of HM This material was last u formal permission of Lar Registry may be used fo May contain public secto Client	pu to respond to, of the to copy, sub-li- erial is reproduced SO. pdated in 2021 ar nd Registry. Only a r legal or other offic or information licens Design Design	or interact with, the the icence, distribute or sell with the permission of L an official copy of a title ial purposes. sed under the Open Gove THURI A Statera	any of this data to the any of this data to the any of this data to the and Registry under or istributed, sold or purplan or register obtain any of register obtain the angle of the angle	vided you with the hird parties in any delegated authority ablished without the ined from the Land POWER c o m p a n
data solely to enable yo data. You are not permi form. © Crown copyright mate from the Controller of HM This material was last u formal permission of Lar Registry may be used fo May contain public secto Client	pu to respond to, of the to copy, sub-li- erial is reproduced SO. pdated in 2021 ar nd Registry. Only a r legal or other offic r information licens Design Design	or interact with, the the icence, distribute or sell with the permission of L and may not be copied d an official copy of a title dan official copy of a title dan official copy of a title dan official purposes.	any of this data to the any of this data to the any of this data to the and Registry under or istributed, sold or purplan or register obtain any of register obtain the angle of the angle	vided you with the hird parties in any delegated authority ablished without the ined from the Land POWER c o m p a n
data solely to enable yo data. You are not permi form. © Crown copyright mate from the Controller of HM This material was last u formal permission of Lar Registry may be used fo May contain public secto Client N Project	pu to respond to, of the to copy, sub-li- erial is reproduced SO. pdated in 2021 ar nd Registry. Only a r legal or other offic or information licens Design The Ge	or interact with, the the icence, distribute or sell with the permission of L and may not be copied d an official copy of a title dan official copy of a title dan official copy of a title dan official purposes. Sed under the Open Gove THURI A Statera gner	any of this data to the any of this data to the any of this data to the and Registry under or a stributed, sold or purplan or register obtain a solution of the solution of th	vided you with the hird parties in any delegated authority ablished without the ined from the Land POWER c o m p a n
data solely to enable yo data. You are not permi form. © Crown copyright mate from the Controller of HM This material was last u formal permission of Lar Registry may be used fo May contain public secto Client N Project	pu to respond to, of the to copy, sub-li- erial is reproduced SO. pdated in 2021 ar nd Registry. Only a r legal or other offic r information licens Design Design The Ge Special (or interact with, the the icence, distribute or sell with the permission of L and may not be copied d an official copy of a title dan official copy of a title dan official copy of a title dan official purposes.	any of this data to the any of this data to the any of this data to the and Registry under or a stributed, sold or purplan or register obtain a solution of the solution of th	vided you with the hird parties in any delegated authority ablished without the ined from the Land POWER c o m p a n
data solely to enable yo data. You are not permi form. © Crown copyright mate from the Controller of HM This material was last u formal permission of Lar Registry may be used fo May contain public secto Client N Project	pu to respond to, of the to copy, sub-li- erial is reproduced SO. pdated in 2021 ar nd Registry. Only a r legal or other offic r information licens Design Design The Ge Special (or interact with, the the ficence, distribute or sell with the permission of L and may not be copied d an official copy of a title fial purposes. Sed under the Open Gove THURIE A Statera gner	any of this data to the any of this data to the any of this data to the and Registry under or a stributed, sold or purplan or register obtain a solution of the solution of th	vided you with the hird parties in any delegated authority ablished without the ined from the Land POWER c o m p a n
data solely to enable yo data. You are not permi form. © Crown copyright mate from the Controller of HM This material was last u formal permission of Lar Registry may be used fo May contain public sector Client Client Project Drawing Title	pu to respond to, of the to copy, sub-li- erial is reproduced SO. pdated in 2021 ar nd Registry. Only a r legal or other offic r information licens Design Design The Ge Special C	or interact with, the the ficence, distribute or sell with the permission of L and may not be copied d an official copy of a title fial purposes. sed under the Open Gove THURI A Statera gner urrock Flexible eneration Plant Category Land F Sheet 1 of 5	corganisation that pro any of this data to the and Registry under of istributed, sold or pup plan or register obtain rnment Licence v3.0. COCK Energy	vided you with the hird parties in any delegated authority blished without the ined from the Land POWEF c o m p a n Coent and regeneration
data solely to enable yo data. You are not permi form. © Crown copyright mate from the Controller of HM This material was last u formal permission of Lar Registry may be used fo May contain public secto Client N Project	pu to respond to, of the to copy, sub-li- erial is reproduced SO. pdated in 2021 ar nd Registry. Only a r legal or other offic r information licens Design Design The Ge Special C	or interact with, the the ficence, distribute or sell with the permission of L and may not be copied d an official copy of a title fial purposes. Sed under the Open Gove THURIE A Statera gner	any of this data to the any of this data to the any of this data to the and Registry under or a stributed, sold or purplan or register obtain a solution of the solution of th	vided you with the hird parties in any delegated authority blished without the ined from the Land POWEF c o m p a n Coent and regeneration
data solely to enable yo data. You are not permi form. © Crown copyright mate from the Controller of HM This material was last u formal permission of Lar Registry may be used fo May contain public sector Client Client Project Drawing Title Doc. Ref.	pu to respond to, of the to copy, sub-li- erial is reproduced SO. pdated in 2021 ar nd Registry. Only a r legal or other offic r information licens Design Design The Ge Special (Special (or interact with, the the ficence, distribute or sell with the permission of L and may not be copied d an official copy of a title fial purposes. sed under the Open Gove THURI A Statera gner urrock Flexible eneration Plant Category Land F Sheet 1 of 5	organisation that pro any of this data to the and Registry under of istributed, sold or pup plan or register obtain rnment Licence v3.0. COCK Energy Cock Energy Cock Energy Cock Energy Cock Energy Cock Energy Cock Energy	vided you with the hird parties in any delegated authority ablished without the ined from the Land POWEF c o m p a n Coent and regeneration
data solely to enable yo data. You are not permi form. © Crown copyright mate from the Controller of HM This material was last u formal permission of Lar Registry may be used fo May contain public sector Client Client Drawing Title Doc. Ref. 2.2 Scale 1:2,500	pu to respond to, of the to copy, sub-li- erial is reproduced SO. pdated in 2021 ar nd Registry. Only a r legal or other offic r information licens Design Design The Ge Special (Special (or interact with, the the ficence, distribute or sell with the permission of L and may not be copied d an official copy of a title fial purposes. sed under the Open Gove THURI A Statera gner urrock Flexible eneration Plant Category Land F Sheet 1 of 5 PFP Ref. 5(2)(i) atial Reference Syste	corganisation that pro any of this data to the and Registry under of istributed, sold or pur plan or register obtain rnment Licence v3.0. COCK Energy Cock Infrastructure Plans	vided you with the hird parties in any delegated authority ablished without the ined from the Land POWEF c o m p a n Company
data solely to enable yo data. You are not permi form. © Crown copyright mate from the Controller of HM This material was last u formal permission of Lar Registry may be used fo May contain public sector Client Client Project Drawing Title Doc. Ref. 2.2	pu to respond to, of the to copy, sub-li- erial is reproduced SO. pdated in 2021 ar nd Registry. Only a r legal or other offic r information licens Design Design Special (Special (Spec	or interact with, the the ficence, distribute or sell with the permission of L and may not be copied d an official copy of a title fial purposes. sed under the Open Gove THURI A Statera gner urrock Flexible eneration Plant Category Land F Sheet 1 of 5 PFP Ref. 5(2)(i) atial Reference Syste	Plans	vided you with the hird parties in any delegated authority ablished without the ined from the Land Company Co



KEY PLAN			
	di y		
	Biggin	West Tilbury	
	Biggin	1 2 Low Street 3	>
A126			
ATO-Tilbury			
	5	4	
	3151		
		Contains OS d	data © Crown Copyright <mark>and</mark> database right 202
Key			
Co	ommon Lar	nd parcels	
Ac	quisition o	of Permanent New Rights	
© Crown copyright	and database	rights 2021 Ordnance Survey 100	031673. You are permitted to use this
data solely to enab data. You are not p	le you to resp	rights 2021 Ordnance Survey 1000 ond to, or interact with, the the org py, sub-licence, distribute or sell a	ganisation that provided you with the
data solely to enab data. You are not p form.	ele you to response permitted to co	ond to, or interact with, the the org py, sub-licence, distribute or sell a	ganisation that provided you with the ny of this data to third parties in any
data solely to enab data. You are not p form.	ermitted to respond permitted to copermitted to cop	ond to, or interact with, the the org py, sub-licence, distribute or sell a	ganisation that provided you with the
data solely to enab data. You are not p form. © Crown copyright from the Controller of This material was I	ne you to response oermitted to cop material is rep of HMSO. ast updated in	ond to, or interact with, the the org py, sub-licence, distribute or sell a produced with the permission of Lar 2021 and may not be copied dist	ganisation that provided you with the ny of this data to third parties in any nd Registry under delegated authority tributed, sold or published without the
data solely to enab data. You are not p form. © Crown copyright from the Controller of This material was I formal permission of	ne you to response oermitted to coper material is rep of HMSO. ast updated in of Land Registr	ond to, or interact with, the the org py, sub-licence, distribute or sell a produced with the permission of Lar	ganisation that provided you with the ny of this data to third parties in any nd Registry under delegated authority tributed, sold or published without the
data solely to enab data. You are not p form. © Crown copyright from the Controller of This material was I formal permission of Registry may be use	ne you to respon permitted to con material is rep of HMSO. ast updated in of Land Registr ed for legal or c	ond to, or interact with, the the org py, sub-licence, distribute or sell a produced with the permission of Lar 2021 and may not be copied dist ry. Only an official copy of a title pla	ganisation that provided you with the ny of this data to third parties in any nd Registry under delegated authority tributed, sold or published without the an or register obtained from the Land
data solely to enab data. You are not p form. © Crown copyright from the Controller of This material was I formal permission of Registry may be use May contain public s	ne you to respon permitted to con material is rep of HMSO. ast updated in of Land Registr ed for legal or c	ond to, or interact with, the the org py, sub-licence, distribute or sell a produced with the permission of Lar 2021 and may not be copied dist ry. Only an official copy of a title pla other official purposes.	ganisation that provided you with the ny of this data to third parties in any nd Registry under delegated authority tributed, sold or published without the an or register obtained from the Land
data solely to enab data. You are not p form. © Crown copyright from the Controller of This material was I formal permission of Registry may be use	ne you to respon permitted to con material is rep of HMSO. ast updated in of Land Registr ed for legal or c	ond to, or interact with, the theory py, sub-licence, distribute or sell a produced with the permission of Lar 2021 and may not be copied dist ry. Only an official copy of a title pla other official purposes.	ganisation that provided you with the ny of this data to third parties in any nd Registry under delegated authority tributed, sold or published without the an or register obtained from the Land ment Licence v3.0.
data solely to enab data. You are not p form. © Crown copyright from the Controller of This material was I formal permission of Registry may be use May contain public s	ne you to respon permitted to con material is rep of HMSO. ast updated in of Land Registr ed for legal or c	THURR	ganisation that provided you with the ny of this data to third parties in any nd Registry under delegated authority tributed, sold or published without the an or register obtained from the Land ment Licence v3.0.
data solely to enab data. You are not p form. © Crown copyright from the Controller of This material was I formal permission of Registry may be use May contain public s	ne you to respon permitted to con material is rep of HMSO. ast updated in of Land Registr ed for legal or c	orod to, or interact with, the the org py, sub-licence, distribute or sell a produced with the permission of Lar 2021 and may not be copied dist ry. Only an official copy of a title pla other official purposes. tion licensed under the Open Governm THURR A Statera	ganisation that provided you with the ny of this data to third parties in any nd Registry under delegated authority tributed, sold or published without the an or register obtained from the Land ment Licence v3.0.
data solely to enab data. You are not p form. © Crown copyright from the Controller of This material was I formal permission of Registry may be use May contain public s	ne you to respon permitted to con material is rep of HMSO. ast updated in of Land Registr ed for legal or c	THURR	ganisation that provided you with the ny of this data to third parties in any nd Registry under delegated authority tributed, sold or published without the an or register obtained from the Land ment Licence v3.0.
data solely to enab data. You are not p form. © Crown copyright from the Controller of This material was I formal permission of Registry may be use May contain public s	ne you to respon permitted to con material is rep of HMSO. ast updated in of Land Registr ed for legal or c	orod to, or interact with, the the org py, sub-licence, distribute or sell a produced with the permission of Lar 2021 and may not be copied dist ry. Only an official copy of a title pla other official purposes. tion licensed under the Open Governm THURR A Statera	ganisation that provided you with the ny of this data to third parties in any nd Registry under delegated authority tributed, sold or published without the an or register obtained from the Land ment Licence v3.0.
data solely to enab data. You are not p form. © Crown copyright from the Controller of This material was I formal permission of Registry may be use May contain public s	ne you to respon permitted to con material is rep of HMSO. ast updated in of Land Registr ed for legal or c	orod to, or interact with, the the org py, sub-licence, distribute or sell a broduced with the permission of Lar 2021 and may not be copied dist ry. Only an official copy of a title pla other official purposes. tion licensed under the Open Governi THURR A Statera Designer	ganisation that provided you with the ny of this data to third parties in any and Registry under delegated authority tributed, sold or published without the an or register obtained from the Land ment Licence v3.0. OCK POWEF Energy company
data solely to enab data. You are not p form. © Crown copyright from the Controller of This material was I formal permission of Registry may be use May contain public s	ne you to respon permitted to con material is rep of HMSO. ast updated in of Land Registr ed for legal or c	orod to, or interact with, the the org py, sub-licence, distribute or sell a broduced with the permission of Lar 2021 and may not be copied dist ry. Only an official copy of a title pla other official purposes. tion licensed under the Open Governi THURR A Statera Designer	ganisation that provided you with the ny of this data to third parties in any and Registry under delegated authority tributed, sold or published without the an or register obtained from the Land ment Licence v3.0. OCK POWEF Energy company
data solely to enab data. You are not p form. © Crown copyright from the Controller of This material was I formal permission of Registry may be use May contain public s Client	ne you to respon permitted to con material is rep of HMSO. ast updated in of Land Registr ed for legal or c	oroduced with the permission of Lar 2021 and may not be copied dist y. Only an official copy of a title pla other official purposes. ion licensed under the Open Governa THURR A Statera Designer	ganisation that provided you with the ny of this data to third parties in any and Registry under delegated authority tributed, sold or published without the an or register obtained from the Land ment Licence v3.0. OCK POWEF Energy company
data solely to enab data. You are not p form. © Crown copyright from the Controller of This material was I formal permission of Registry may be use May contain public s Client	ne you to respon permitted to con material is rep of HMSO. ast updated in of Land Registr ed for legal or c	oroduced with the permission of Lar 2021 and may not be copied dist y. Only an official copy of a title pla other official purposes. ion licensed under the Open Governa THURR A Statera Designer Thurrock Flexible	ganisation that provided you with the ny of this data to third parties in any and Registry under delegated authority tributed, sold or published without the an or register obtained from the Land ment Licence v3.0. OCK POWEF Energy company
data solely to enab data. You are not p form. © Crown copyright from the Controller of This material was I formal permission of Registry may be use May contain public s Client N Project	ne you to respondermitted to consermitted to consermitted to conservation of HMSO. A ast updated in of Land Registred for legal or consector information of the sector of the sector information of the sector of the sector information of the sector information of the sector information of the sector o	ond to, or interact with, the theory py, sub-licence, distribute or sell a coroduced with the permission of Lar 2021 and may not be copied dist ry. Only an official copy of a title pla other official purposes. tion licensed under the Open Governa THURR A Statera Designer Thurrock Flexible Generation Plant	ganisation that provided you with the ny of this data to third parties in any and Registry under delegated authority tributed, sold or published without the an or register obtained from the Land ment Licence v3.0. COCK POWEF Energy company Coccoccit
data solely to enab data. You are not p form. © Crown copyright from the Controller of This material was I formal permission of Registry may be use May contain public s Client N Project	ne you to respondermitted to consermitted to consermitted to conservation of HMSO. A ast updated in of Land Registred for legal or consector information of the sector of the sector information of the sector of the sector information of the sector information of the sector information of the sector o	oroduced with the permission of Lar 2021 and may not be copied dist y. Only an official copy of a title pla other official purposes. ion licensed under the Open Governa THURR A Statera Designer Thurrock Flexible	ganisation that provided you with the ny of this data to third parties in any and Registry under delegated authority tributed, sold or published without the an or register obtained from the Land ment Licence v3.0. COCK POWEF Energy company Coccoccit
data solely to enab data. You are not p form. © Crown copyright from the Controller of This material was I formal permission of Registry may be use May contain public s Client N Project	ne you to respondermitted to consermitted to consermitted to conservation of HMSO. A ast updated in of Land Registred for legal or consector information of the sector of the sector information of the sector of the sector information of the sector information of the sector information of the sector o	orod to, or interact with, the the org py, sub-licence, distribute or sell a coroduced with the permission of Lar 2021 and may not be copied dist ry. Only an official copy of a title pla other official purposes. ion licensed under the Open Governa Thurrock The Statera Designer Thurrock Flexible Generation Plant	ganisation that provided you with the ny of this data to third parties in any and Registry under delegated authority tributed, sold or published without the an or register obtained from the Land ment Licence v3.0. COCK POWEF Energy company Coccoccit
data solely to enab data. You are not p form. © Crown copyright from the Controller of This material was I formal permission of Registry may be use May contain public s Client Client N Project Drawing Title	ne you to respondermitted to consermitted to consermitted to conservation of HMSO. A ast updated in of Land Registred for legal or consector information of the sector of the sector information of the sector of the sector information of the sector information of the sector information of the sector o	ond to, or interact with, the theory py, sub-licence, distribute or sell a coroduced with the permission of Lar 2021 and may not be copied dist ry. Only an official copy of a title pla other official purposes. tion licensed under the Open Governa Thurrock Thurrock Flexible Generation Plant Churrock Flexible Generation Plant Ecial Category Land Pl Sheet 2 of 5	ganisation that provided you with the ny of this data to third parties in any and Registry under delegated authority tributed, sold or published without the an or register obtained from the Land ment Licence v3.0. OCCK POWEF Energy company OCCK POWEF Energy company Infrastructure and regeneration
data solely to enab data. You are not p form. © Crown copyright from the Controller of This material was I formal permission of Registry may be use May contain public s Client N Project	ble you to respondermitted to componentiate to componentiate to compose of HMSO. ast updated in of Land Registred for legal or consector information of the sector informatio	orod to, or interact with, the the org py, sub-licence, distribute or sell a coroduced with the permission of Lar 2021 and may not be copied dist ry. Only an official copy of a title pla other official purposes. ion licensed under the Open Governa Thurrock The Statera Designer Thurrock Flexible Generation Plant	ganisation that provided you with the ny of this data to third parties in any and Registry under delegated authority tributed, sold or published without the an or register obtained from the Land ment Licence v3.0.
data solely to enab data. You are not p form. © Crown copyright from the Controller of This material was I formal permission of Registry may be use May contain public s Client Client N Project Drawing Title	ble you to respondermitted to componentiate to componentiate to compose of HMSO. ast updated in of Land Registred for legal or consector information of the sector informatio	ond to, or interact with, the theory py, sub-licence, distribute or sell a coroduced with the permission of Lar 2021 and may not be copied dist ry. Only an official copy of a title pla other official purposes. ion licensed under the Open Governa THURR A Statera Designer Designer Thurrock Flexible Generation Plant ecial Category Land Pl Sheet 2 of 5	ganisation that provided you with the ny of this data to third parties in any and Registry under delegated authority tributed, sold or published without the an or register obtained from the Land ment Licence v3.0.
data solely to enab data. You are not p form. © Crown copyright from the Controller of This material was I formal permission of Registry may be use May contain public s Client Client Project Drawing Title Doc. Ref. 2.2 Scale 1:2,	ermitted to respondentiated to componentiated to compose of HMSO. ast updated in of Land Registred for legal or consector informations sector informations Spector 2 500 @ A1	ord to, or interact with, the the org py, sub-licence, distribute or sell a oroduced with the permission of Lar 2021 and may not be copied dist y. Only an official copy of a title play other official purposes. ion licensed under the Open Governation licensed under the Open Governation licensed Designer Thurrock Flexible Generation Plant ecial Category Land Plant Sheet 2 of 5 APFP Ref. 5(2)(i) Spatial Reference System 50 100	ganisation that provided you with the ny of this data to third parties in any and Registry under delegated authority tributed, sold or published without the an or register obtained from the Land ment Licence v3.0. OCCK POWEF Energy company INTERS
data solely to enab data. You are not p form. © Crown copyright from the Controller of This material was I formal permission of Registry may be use May contain public s Client Client Project Drawing Title Doc. Ref. 2.2 Scale 1:2,	ast updated in of HMSO. ast updated in of Land Registred for legal or consector information sector information Spector 2 500 @ A1	orod to, or interact with, the the org py, sub-licence, distribute or sell a conduced with the permission of Lar 2021 and may not be copied dist ry. Only an official copy of a title pla other official purposes. ion licensed under the Open Governa Thurrock Theorem Designer Thurrock Flexible Generation Plant ecial Category Land Pl Sheet 2 of 5 APFP Ref. 50 100 Checked By	ganisation that provided you with the ny of this data to third parties in any and Registry under delegated authority tributed, sold or published without the an or register obtained from the Land ment Licence v3.0. OCCK POWEF Energy company OCCK POWEF Energy company Infrastructure and regeneration
data solely to enab data. You are not p form. © Crown copyright from the Controller of This material was I formal permission of Registry may be use May contain public s Client Client Project Drawing Title Doc. Ref. 2.2 Scale 1:2,	ermitted to response material is reported in of HMSO. ast updated in of Land Registred for legal or consector information sector information sector information Spectrum 2 500 @ A1 0 By m ce	ord to, or interact with, the the org py, sub-licence, distribute or sell a oroduced with the permission of Lar 2021 and may not be copied dist y. Only an official copy of a title play other official purposes. ion licensed under the Open Governation licensed under the Open Governation licensed Designer Thurrock Flexible Generation Plant ecial Category Land Plant Sheet 2 of 5 APFP Ref. 5(2)(i) Spatial Reference System 50 100	ganisation that provided you with the ny of this data to third parties in any and Registry under delegated authority tributed, sold or published without the an or register obtained from the Land ment Licence v3.0. OCCK POWEF Energy company INTER Revision company Revision configuration Revision configuration



KEY PLAN		
Biggin Biggin Tilbury 5	West Tilbury	
O IN	Contains OS da	ta ☺ Crown Copyright and database right 2020
Key	Contains OS da	and database right 2020
	and parcels	
Acquisition	of Permanent New Rights	
	se rights 2021 Ordnance Survey 1000	
data solely to enable you to res	se rights 2021 Ordnance Survey 1000 spond to, or interact with, the the orga copy, sub-licence, distribute or sell an	anisation that provided you with the
data solely to enable you to readata. You are not permitted to a form.	spond to, or interact with, the the orga	anisation that provided you with the y of this data to third parties in any
data solely to enable you to residata. You are not permitted to a form. © Crown copyright material is r from the Controller of HMSO. This material was last updated	spond to, or interact with, the the orga copy, sub-licence, distribute or sell an reproduced with the permission of Land in 2021 and may not be copied distri stry. Only an official copy of a title plan	anisation that provided you with the y of this data to third parties in any d Registry under delegated authority ibuted, sold or published without the
data solely to enable you to readata. You are not permitted to a form. © Crown copyright material is r from the Controller of HMSO. This material was last updated formal permission of Land Regis Registry may be used for legal of	spond to, or interact with, the the orga copy, sub-licence, distribute or sell an reproduced with the permission of Land in 2021 and may not be copied distri stry. Only an official copy of a title plan	anisation that provided you with the y of this data to third parties in any d Registry under delegated authority ibuted, sold or published without the n or register obtained from the Land
data solely to enable you to readata. You are not permitted to a form. © Crown copyright material is r from the Controller of HMSO. This material was last updated formal permission of Land Regis Registry may be used for legal of	spond to, or interact with, the the orga copy, sub-licence, distribute or sell and reproduced with the permission of Land in 2021 and may not be copied distri- stry. Only an official copy of a title plan or other official purposes.	anisation that provided you with the y of this data to third parties in any d Registry under delegated authority ibuted, sold or published without the n or register obtained from the Land nent Licence v3.0.
data solely to enable you to res data. You are not permitted to o form. © Crown copyright material is r from the Controller of HMSO. This material was last updated formal permission of Land Regis Registry may be used for legal o May contain public sector inform	spond to, or interact with, the the orga copy, sub-licence, distribute or sell and reproduced with the permission of Land in 2021 and may not be copied distri- stry. Only an official copy of a title plan or other official purposes. ation licensed under the Open Governm THURR	anisation that provided you with the y of this data to third parties in any d Registry under delegated authority ibuted, sold or published without the n or register obtained from the Land
data solely to enable you to res data. You are not permitted to o form. © Crown copyright material is r from the Controller of HMSO. This material was last updated formal permission of Land Regis Registry may be used for legal o May contain public sector inform	spond to, or interact with, the the orga copy, sub-licence, distribute or sell and reproduced with the permission of Land in 2021 and may not be copied distri- stry. Only an official copy of a title plan or other official purposes. ation licensed under the Open Governm THURR	anisation that provided you with the y of this data to third parties in any d Registry under delegated authority ibuted, sold or published without the n or register obtained from the Land nent Licence v3.0.
data solely to enable you to res data. You are not permitted to o form. © Crown copyright material is r from the Controller of HMSO. This material was last updated formal permission of Land Regis Registry may be used for legal o May contain public sector inform	spond to, or interact with, the the orgation copy, sub-licence, distribute or sell and reproduced with the permission of Land in 2021 and may not be copied distristry. Only an official copy of a title plater other official purposes.	anisation that provided you with the y of this data to third parties in any d Registry under delegated authority ibuted, sold or published without the n or register obtained from the Land nent Licence v3.0.
data solely to enable you to residata. You are not permitted to o form. © Crown copyright material is refrom the Controller of HMSO. This material was last updated formal permission of Land Regis Registry may be used for legal of May contain public sector inform Client	spond to, or interact with, the the orga copy, sub-licence, distribute or sell and reproduced with the permission of Land in 2021 and may not be copied distri- stry. Only an official copy of a title plan or other official purposes. ation licensed under the Open Governm THURR A Statera Designer	anisation that provided you with the y of this data to third parties in any d Registry under delegated authority ibuted, sold or published without the n or register obtained from the Land nent Licence v3.0.
data solely to enable you to residata. You are not permitted to o form. © Crown copyright material is refrom the Controller of HMSO. This material was last updated formal permission of Land Regis Registry may be used for legal or May contain public sector inform Client N Project	spond to, or interact with, the the orga copy, sub-licence, distribute or sell and reproduced with the permission of Land in 2021 and may not be copied distri- stry. Only an official copy of a title plan or other official purposes. ation licensed under the Open Governm THURR A Statera Designer	anisation that provided you with the y of this data to third parties in any d Registry under delegated authority ibuted, sold or published without the n or register obtained from the Land nent Licence v3.0. OCK POWER Energy company
data solely to enable you to residata. You are not permitted to o form. © Crown copyright material is refrom the Controller of HMSO. This material was last updated formal permission of Land Regis Registry may be used for legal of May contain public sector inform Client N Project Drawing Title	spond to, or interact with, the the orga copy, sub-licence, distribute or sell and reproduced with the permission of Land in 2021 and may not be copied distri- stry. Only an official copy of a title plan or other official purposes. ation licensed under the Open Governm Thurrock Flexible Generation Plant	anisation that provided you with the y of this data to third parties in any d Registry under delegated authority ibuted, sold or published without the n or register obtained from the Land nent Licence v3.0. COCK POWER Energy company
data solely to enable you to residata. You are not permitted to o form. © Crown copyright material is refrom the Controller of HMSO. This material was last updated formal permission of Land Regis Registry may be used for legal of May contain public sector inform Client N Project Drawing Title	spond to, or interact with, the the orgation copy, sub-licence, distribute or sell and reproduced with the permission of Land in 2021 and may not be copied distristry. Only an official copy of a title planer other official purposes. The other official purposes of the open Government of the open Go	anisation that provided you with the y of this data to third parties in any d Registry under delegated authority ibuted, sold or published without the n or register obtained from the Land tent Licence v3.0.
data solely to enable you to residata. You are not permitted to o form. © Crown copyright material is refrom the Controller of HMSO. This material was last updated formal permission of Land Regis Registry may be used for legal of May contain public sector inform Client N Project Drawing Title	spond to, or interact with, the the orgation copy, sub-licence, distribute or sell and reproduced with the permission of Land in 2021 and may not be copied distribute of the official purposes. The official purposes of the open Government of the official purposes of the official purposes of the official purpose of the	anisation that provided you with the y of this data to third parties in any d Registry under delegated authority ibuted, sold or published without the n or register obtained from the Land tent Licence v3.0.
data solely to enable you to residata. You are not permitted to o form. © Crown copyright material is refrom the Controller of HMSO. This material was last updated formal permission of Land Regis Registry may be used for legal of May contain public sector inform Client N Project Drawing Title Doc. Ref. 2.2	spond to, or interact with, the the orgacopy, sub-licence, distribute or sell and reproduced with the permission of Land in 2021 and may not be copied distristry. Only an official copy of a title plater official purposes. ation licensed under the Open Government of the official purposes. THURREA Statera Designer Thurrock Flexible Generation Plant Decial Category Land Pla Sheet 3 of 5	Anisation that provided you with the y of this data to third parties in any d Registry under delegated authority ibuted, sold or published without the n or register obtained from the Land nent Licence v3.0. OCCR POWER Energy company OCCR POWER Energy company OCCR POWER Energy company OCCR POWER Energy company OCCR POWER Energy company
data solely to enable you to residata. You are not permitted to a form. © Crown copyright material is refrom the Controller of HMSO. This material was last updated formal permission of Land Regis Registry may be used for legal of May contain public sector inform Client Client N A Project Drawing Title Sg Doc. Ref. 2.2 Scale 1:2,500 @ A1	spond to, or interact with, the the orgacopy, sub-licence, distribute or sell and reproduced with the permission of Land in 2021 and may not be copied distristry. Only an official copy of a title plater other official purposes. ation licensed under the Open Government of the official purposes of the stater and the state and the st	Anisation that provided you with the y of this data to third parties in any d Registry under delegated authority ibuted, sold or published without the n or register obtained from the Land nent Licence v3.0. OCCR POWER Energy company Coccecet Intersy company Ans Revision and regeneration Ans Revision 006 Date 29/07/2021 British National Grid
data solely to enable you to residata. You are not permitted to o form. © Crown copyright material is refrom the Controller of HMSO. This material was last updated formal permission of Land Regis Registry may be used for legal of May contain public sector inform Client N Project Drawing Title Doc. Ref. 2.2	spond to, or interact with, the the orgacopy, sub-licence, distribute or sell and reproduced with the permission of Land in 2021 and may not be copied distristry. Only an official copy of a title plater official purposes. ation licensed under the Open Government of the official purposes. THURREA Statera Designer Thurrock Flexible Generation Plant Decial Category Land Pla Sheet 3 of 5	Anisation that provided you with the y of this data to third parties in any d Registry under delegated authority ibuted, sold or published without the n or register obtained from the Land nent Licence v3.0. OCCK POWER Energy company OCCK POWER OCCK POWER OCCK POWER OCCK POWER OCCK POWER



